

BioPark, Broadwater Road, Welwyn

Transport and Highways Rebuttal Proof of Evidence of Neil Marshall

On Behalf of HG Group

Appeal Ref: APP/C1950/W/22/3294860

Date: 27 June 2022

BioPark, Broadwater Road, Welwyn

Transport and Highways Rebuttal Proof of Evidence of Neil Marshall

On Behalf of HG Group

Appeal Ref: APP/C1950/W/22/3294860

Date: 27 June 2022

i-Transport LLP 85 Gresham Street London EC2V 7NQ

Tel: 020 3705 9215

www.i-transport.co.uk

COPYRIGHT

The contents of this document must not be copied or reproduced in whole or in part without the written consent of i-Transport LLP

Quality Management

Report No.	Comments	Date	Author	Authorised
ITL16195-013	Draft	22/06/2022	NM	NM
ITL16195-013a	Final	27/06/2022	NM	NM

File Ref: L:\PROJECTS\16000 SERIES\16195 - Broadway Gardens, Welwyn\Admin\Report and Tech Notes\ITL16195-013a Rebutal PoE Transport Highways and Accessibility Neil Marshall.docx



Contents

Section 1	Introduction	1
Section 2	Car Parking	2
Section 3	Public Transport Accessibility and Access to Services and Facilities	11

Appendices

APPENDIX A	Zone 1 Car Parking Strategy (Condition I1) & Cycle Parking Strategy (Condition I3)
APPENDIX B	Parking Beat Surveys



Section 1 Introduction

- 1.1.1 In this rebuttal Proof of Evidence, I comment on the evidence of Welwyn Hatfield Borough Council (WHBC) and the Rule 6 Parties, produced by:
 - Mark Powers (on behalf of WHBC);
 - Tim Parton (on behalf of Keep the G in Welwyn Garden City and the Welwyn Garden City Heritage Trust); and
 - Cllr Russ Platt (on behalf of Welwyn Garden City Society).
- 1.1.2 Whilst the three proofs of evidence focus on different aspects, they broadly cover two topics;
 - 1 Quantum of on-site car parking and the impacts of any under-provision; and
 - 2 Public transport accessibility and access to services and facilities beyond Welwyn Garden City.
- 1.1.3 The remainder of this rebuttal therefore considers each of these broad topics in turn, and cross references the authors where relevant.



Section 2 Car Parking

2.1 Introduction

- 2.1.1 WHBC and both Rule 6 Parties make various claims about the provision of car parking at the Appeal site, under the following headings:
 - An opinion that 2011 Census data is too dated to calculate anticipated future car ownership demand;
 - An allegation that under-provision may result in overspill parking and harm on the local highways, with no evidence submitted to demonstrate spare capacity; and
 - Local consented provision and emerging on-street parking controls.

2.2 Census Data

- 2.2.1 The Transport Assessment (CD C4) submitted in support of the planning application made an assessment of the likely car ownership of future occupiers of the Appeal site based on data from the 2011 Census. This is the most recent year available, with 2021 Census data unlikely to be available until early 2023.
- 2.2.2 Mark Powers makes a point (at paragraph 2.17 of his Proof) that the data is now over ten years old, and therefore suggests that a trend by considering data from the 2001 Census data (over 20 years old) be used to forecast growth towards the present day. He also considers other data to show a growth trend in car ownership since 1970s.
- 2.2.3 Notwithstanding the irony of Mr Powers' position that data from 2011 is too old to accurately predict car ownership data by using data sources between 20 to 50 years old, his evidence suggests that there may be a growth of 6% and 13% in car ownership for house and flat owners respectively from 2011. However, at no point does Mr Powers actually undertake a calculation to determine if such an alleged growth would result in more car ownership at the Appeal site than spaces available.
- 2.2.4 In paragraph 6.3.14 of my evidence, I presented an assessment based on a uniform growth from 2011 to 2021 of 6% based on the WHBC's Statement of Case. This demonstrated, at paragraph 6.3.14 of my Proof, that such a growth would result in the Appeal site providing 10 car parking



spaces more (excluding visitor provision) than the actual demand. Therefore, no overspill parking would be created with all demand accommodated within the Appeal site.

2.2.5 Further, the Transport Assessment (TA) (CD C4), at Table 3.5 and paragraph 3.8.5, provided the car ownership data for all households, as well as a more specific assessment based on the occupiers of flats (in Tables 3.6 and paragraph 3.8.7 of the TA). Should the calculation be updated to accurately reflect car ownership for the eight houses at the Appeal site, and the 281 flatted units, the total ownership would be 179 cars (8 for the houses and 171 for the flats). Applying the 6% growth to the cars owned by the occupiers of the houses, and a 13% growth to the cars owned by the occupiers of the flats gives a total car ownership at the Appeal site of 202 cars. This is simplified in my Table 2.1 below.

Car or Van Availability	Car Free	1 Car	2 Cars	Cars
Flats	49%	43%	8%	
281 Flats – Total Cars	138	121	44	170
Houses	26%	45%	29%	
8 Houses – Total Cars	2	4	5	9
Total Car Ownership (2011 Census)				179
13% Growth (Flats)				192
6% Growth (Houses)				10
Total Car Ownership (WHBC Suggested growth)				202

Source: 2011 Census and Consultant's Estimates

Note: Numbers may not sum due to rounding

- 2.2.6 Therefore, even using the unfounded accusation that future car ownership growth will follow a linear trend from historic growth, the Appeal site will still largely accommodate all anticipated demand, with the data suggesting only five more cars than spaces provided may be owned by future occupiers.
- 2.2.7 However, such a linear growth in car ownership from 2001 to 2011 will not have continued from 2011 to 2021, due a number of societal changes, including, but not limited to:
 - a growth in home working (led by both the Covid pandemic and access to high speed internet);



- increased access to car clubs (one of which will be provided at the Appeal site); and
- that the Census data used includes many of the outlying suburban areas of Welwyn, as opposed to this urban, central site, with high quality access to services and facilities via walking, cycling, and public transport.
- 2.2.8 At this point, it is worth noting that Mr Powers signed off a report for Waterman Infrastructure and Environment Ltd (his employer) in Thurrock, Essex in March 2021 for a Car Parking Strategy condition discharge at a residential development (provided as Appendix A to this rebuttal). In this report, he used all of the reasons I set out above for justifying car parking provision, as follows:
 - 2011 Census data on car ownership used as the starting point for calculating local car ownership (paragraph 2.15):
 - Use of Car Clubs to reduce the need to own a car (paragraph 2.19);
 - Increased home working (from Covid impacts and home internet access) reducing the need for car ownership (paragraph 3.36); and
 - Access to frequent public transport services to reduce reliance on lower parking provision (paragraph 3.15).
- 2.2.9 It is therefore clear that Mr Powers has used exactly the same methodology previously elsewhere for calculating appropriate levels of car parking provision as I have done so to support this Appeal scheme. In fact, he went further, using it as the starting point to further reduce parking provision below that estimated by 2011 data, rather than suggesting any form of further growth be necessary.

2.3 **On Street Parking Demand**

2.3.1 The TA (CD C4) supporting the application provided an assessment of likely car ownership demand at the Appeal site. This point was further elaborated in my Proof of Evidence, and in Section 2.2 of this Rebuttal. It is clear that the future car ownership of occupants of the Appeal scheme will be accommodated within the onsite car parking provision. Therefore, no parking demand on local streets will be created by the Appeal site and no assessment of existing on-street parking was necessary at the application stage as there will be no impact. Neither Hertfordshire County Council (HCC) as the local highway authority, nor WHBC's parking officer requested a parking survey during any pre- or post-application discussions.

- 2.3.2 Mr Powers notes, at paragraph 2.31 of his Proof, that no parking occupancy survey of the uncontrolled streets surrounding the Appeal site was provided by the Appellant. Mr Powers therefore goes on to provide the results of his photographic review on on-street conditions based on his visit to the Appeal site between 1900-2100 hours in the evening of 9th June 2022. However, no official parking study, undertaken in accordance with industry standards, has been presented by Mr Powers.
- 2.3.3 Therefore, in order to respond to that evidence, I present the results of surveys which accurately record the actual parking demands on local roads. This follows the Lambeth Methodology (which was originally devised by the London Borough of Lambeth, but is now the standard method used by transport planning professionals across England). Surveys were undertaken on two weekday evenings in May 2022, including Tuesday 24 and Wednesday 25 (avoiding school and public holidays) covering an area of 200m or more from the site access between the hours of 0030-0530. The full results are provided at Appendix B of this rebuttal. The assessment is based on a parked car being 5.0m in length.
- 2.3.4 A summary of the total parking capacity, across the study area, is provided in Tables 2.2 and 2.3. The total capacity has been broken down into "available" and "unavailable" spaces across each road. The "available" spaces consist of the unclassified road space (i.e. no parking restrictions and thus parking is allowed). The "unavailable spaces" consist of dedicated disabled parking spaces, dropped kerbs, and single yellow lines.
- 2.3.5 In addition, the unavailable spaces include some areas of unclassified parking area which is accessed via a nose in kerb (see Image 2.1). These spaces, whilst available for anyone to park in, are generally located outside the frontages of individual dwellings and therefore are assumed to operate more akin to dedicated parking. As such, for a robust assessment of the parking demand and capacity on the nearby roads these spaces have also been excluded from the assessment.
- 2.3.6 It is noted that vehicles are able to park legally on the single yellow line road space during the times of the survey (noting the single yellow restrictions are not enforced overnight). However, for the purposes of illustrating a robust assessment of the existing demand and capacity, this assessment excludes these spaces from the available parking capacity.



Image 2.1: Example of Nose-In Parking



Source: Google Maps (Goblins Gardens)

2.3.7 Industry standard methodology is to calculate the number of spaces available within a circa 200m walk, or to a logical end point (as people will generally navigate roads using junctions as natural breaks). However, due to the nature of Broadwater Crescent, such "breaks" are not fully clear. Therefore, the data has analysed all roads west of Broadwater Road to the south of the Appeal site. These are all within 500m of the Appeal site's access, a distance that Mr Powers states, at paragraph 2.28 of his evidence, is a reasonable distanced to expect any potential overspill parking to occur.



Road	Available Parking Capacity	Unavailable Parking Capacity	Total Parking Capacity
Athelstan Walk (N)	16	31	47
Athelstan Walk (S)	30	20	50
Bedwell Close	18	10	28
Broadwater Crescent	35	4	39
Broadwater Road	1	106	107
By The Mount	12	5	17
Coralsmead	16	0	16
Creswick Court	15	4	19
Edgars Court	20	0	20
Goblins Green	12	8	20
Holwell Road	27	0	27
Peartree Court	20	14	34
Peartree Lane	36	0	36
Pond Croft	22	12	34
The Reeds	35	0	35
The Spinney	12	7	19
Well Garth	16	9	25
Total Study Area	343	230	573

Table 2.2: Summary of Local On-Street Parking Capacity



Road	Tuesday	Wednesday		Average	
	Parking Demand	Parking Demand	Parking Demand	Parking Stress	Available Spaces
Athelstan Walk (N)	2	3	3	16%	14
Athelstan Walk (S)	15	12	14	45%	17
Bedwell Close	8	8	8	44%	10
Broadwater Crescent	23	25	24	69%	11
Broadwater Road	0	0	0	0%	1
By The Mount	10	10	10	83%	2
Coralsmead	4	3	4	22%	13
Creswick Court	12	14	13	87%	2
Edgars Court	9	8	9	43%	12
Goblins Green	3	3	3	25%	9
Holwell Road	4	5	5	17%	23
Peartree Court	8	10	9	45%	11
Peartree Lane	6	5	6	15%	31
Pond Croft	4	4	4	18%	18
The Reeds	2	1	2	4%	34
The Spinney	10	12	11	92%	1
Well Garth	9	9	9	56%	7
Total Study Area	129	132	131	38%	213

Table 2.3: Summary of the Local Parking Demand and Parking Stress

- 2.3.8 The results confirm that, on average, there remains the ability to park 213 cars on the local roads in accordance with the standard methodology. As noted above, these present a robust assessment of the parking capacity on the local roads, noting the figures outlined in Table 2.2 exclude other legal parking spaces within the study area which vehicles are able to park within.
- 2.3.9 Therefore, whilst my position remains that the provision of car parking within the Appeal site is more than enough to accommodate the anticipated demand, in the unlikely event that overspill parking does occur, there is significant spare capacity to accommodate such demand on the local streets, without detriment to local highway safety of capacity.
- 2.3.10 This therefore provides the robust evidence of legitimate on-street parking capacity requested by Mr Powers in paragraph 2.31 of his evidence, demonstrating large amounts of available space remain.



2.4 **Other Matters**

Local Parking Comparisons

- 2.4.1 The evidence of Mr Parton states, at paragraph 5.8, that the Appellant has sought to demonstrate the appropriateness of the Appeal site's car parking provision, based on the adjacent approved Shredded Wheat Quarter.
- 2.4.2 However, this is not correct. It is only WHBC, in their report to committee (CD C24) that used the Shredded Wheat Quarter parking provision to justify their support for this Appeal site's provision. I clarify this point in paragraphs 6.3.2-6.3.4 of my Proof of Evidence.
- 2.4.3 Cllr Russ Platt has provided, within an Appendix of his evidence, a number of survey results of local residents. I will not comment in detail on these, other than to point out the following:
 - The questions are very leading;
 - The response rate was only circa 45%; and
 - In the Key Statistics summary, references to "residents" should actually be "respondents" (for example, "100% of respondents (who make up less than half of actual residents) state that parking is inadequate", not "100% of residents state that parking is inadequate").
- 2.4.4 I also note that the Mirage development which Cllr Russ Platt presents consists of 209 units of which 74% are flats and 26% are houses. The Appeal site consists of 97% flats and 3% houses. It is a point of agreement between WHBC and the Appellant that car ownership for houses is greater than for flats.

Controlled Parking Zone

- 2.4.5 Paragraph 2.27 of Mr Powers' evidence acknowledges that the council is considering a Resident Parking Zone (RPZ) in the areas to the south of the site. However, Mr Powers' states these are not confirmed, nor have an implementation date.
- 2.4.6 I provided an update on the progress of the RPZ in paragraphs 6.3.15-6.3.17 of my Proof, confirming that the principle of the RPZ is agreed, and it is just the timings that are being reconsulted on. I believe there is a high certainty that the RPZ will be introduced shortly. This point is confirmed in the evidence of the local Councillor, Russ Platt, who states at paragraph



2.1.10 of his evidence that there is an "imminent installation of council parking restrictions in the surrounding roads".

2.4.7 The result of such a parking zone would be to prohibit any overspill parking from the Appeal site occurring during restricted time periods (and being overly inconvenient for non-permit holders outside of the restricted period).



Section 3 Public Transport Accessibility and Access to Services and Facilities

3.1.1 The second part of this rebuttal focuses on the access to public transport from the Appeal site, and the services and facilities accessible via this public transport. This responds to comments made by Mr Tim Parton and Cllr Russ Platt.

3.2 **Routes to Public Transport**

- 3.2.1 Mr Parton confirms that the Appeal site is within walking distance of the railway station (paragraph 5.7), but is of the opinion that the pedestrian and cycle routes to the station (and also the adjacent town centre) are not good quality.
- 3.2.2 However, notwithstanding that the site is safeguarding a dedicated pedestrian and cycle route to the Wheat Quarter (and therefore the station and town centre to the north), the current route from the site to the station is of a high quality. As established in paragraph 2.3.1 of my Proof, footways of 3.0m are provided from the site access along the western side of Broadwater Road to the junction with Hydeway. Pedestrians are only required to cross a small number of minor accesses, facilitated by way of dropped kerbs and tactile paving along this route. They then turn in to Hydeway towards the station, where a direct pedestrian route is provided, without the need to cross any roads. Manual for Streets (CD B21) (the main "design guide" for streetspace in England) recommends, at paragraph 6.3.22, that the minimum unobstructed width for pedestrian routes is 2.0m. The route provides in excess of this recommendation.
- 3.2.3 The Appeal site will also improve BioPark Drive from the building entrances to Broadwater Road to provide a landscaped shared foot/cycleway 3.1m.
- 3.2.4 I am therefore of the opinion that the existing infrastructure, even without the link to the Shredded Wheat Quarter provides a high quality pedestrian route to the station and town centre. The bridge at the station is also undergoing improvements (partly funded by this Appeal site) to enhance its appearance and provide lifts to ensure access for all.



3.3 East – West Public Transport Links

- 3.3.1 Whilst acknowledging that north-south public transport links via the railway line are good, both Tim Parton, at paragraph 5.7, and Cllr Russ Platt, at paragraph 3.1, of their Proofs of Evidence, state that east-west public transport links are poor.
- 3.3.2 Whilst I have already considered this point in Sections 2.9 and 7.2 of my Proof of Evidence, I provide further clarification in the following.

Local Bus Services and Destinations

- 3.3.3 The bus stops adjacent to the Appeal site's access on Broadwater Road serve major destinations such Welwyn Garden City, Borehamwood and St Albans. In addition, the bus stops on Bridge Road, a circa 750m walk from the Appeal site access (or accessible via the bus stops from Broadwater Road) provide access to additional bus services towards destinations such as Panshanger, Hertford, Luton, Hatfield, Harlow, and Heathrow Airport.
- 3.3.4 In his evidence, Cllr Platt refers to public transport access to various town and villages in Hertfordshire, to seek to demonstrate journey time comparisons to locations beyond Welwyn Garden City. Whilst some of the locations listed by Cllr Platt are large towns, with a range of facilities, others are small villages. The destinations listed by Cllr Platt are listed below, alongside their settlement hierarchy identifications (based on their respective Local Plans):
 - Harpenden 'town';
 - Ware 'market town' ;
 - Wheathampstead 'large village';
 - London Colney 'large village'; and
 - St Albans –'town'.
- 3.3.5 With the exceptions of St Albans and Harpenden, the other destinations are unlikely to be significant trip attractors. As set out in Table 2.6 of my PoE, the main reasons for travel are for leisure, retail, commuting and education. Based on this, the smaller towns and villages listed above are unlikely to attract a significant number of future trips, compared to the facilities and services available in Welwyn Garden City and also the larger town of St Albans.
- 3.3.6 For those wishing to travel to St Albans, as outlined above, the bus stops on Broadwater Road provide access to a direct bus service. For Harpenden, future users of the site will be able to



access the 366 bus service, from the Bridge Road bus stops, which provide an hourly service towards Luton, via the centre of Harpenden. This bus route also serves the village of Wheathampstead. However, other than providing additional areas for employment, and alternative retail choice, I can see little need for regular travel to even St Albans and Harpenden, with Welwyn Garden City providing all necessary, and occasional (e.g. cinema, leisure centre), trip destinations.

3.3.7 The planning policy test is not to ensure that public transport is available to every single possible location, nor to always provide a quicker journey time than private car, but to ensure that opportunities for travel by sustainable modes can be taken up (NPPF paragraph 110 (a)).

APPENDIX A Zone 1 Car Parking Strategy (Condition I1) & Cycle Parking Strategy (Condition I3)





Zone 1 Car Parking Strategy (Condition I1) & Cycle Parking Strategy (Condition I3)

Purfleet Centre Regeneration Scheme (20/01129/CV)

March 2021

Waterman Infrastructure & Environment Limited Pickfords Wharf, Clink Street, London, SE1 9DG www.watermangroup.com



Client Name:	Purfleet Centre Regeneration Limited
Document Reference:	WIE13745.103.R.8.5.3.CPS
Project Number:	WIE13745

Quality Assurance – Approval Status

This document has been prepared and checked in accordance with Waterman Group's IMS (BS EN ISO 9001: 2015, BS EN ISO 14001: 2015 and BS EN ISO 45001:2018)

Issue	Date	Prepared by	Checked by	Approved by
8.5.3	March 2021	D. Martin	M. Powers	M. Powers
		Senior Engineer	Technical Director	Technical Director

Comments

Final



Disclaimer

This report has been prepared by Waterman Infrastructure & Environment Limited, with all reasonable skill, care and diligence within the terms of the Contract with the client, incorporation of our General Terms and Condition of Business and taking account of the resources devoted to us by agreement with the client.

We disclaim any responsibility to the client and others in respect of any matters outside the scope of the above.

This report is confidential to the client and we accept no responsibility of whatsoever nature to third parties to whom this report, or any part thereof, is made known. Any such party relies on the report at its own risk.



Contents

1.	INTRODUCTION	1
	General	1
	Development Summary	1
	Report Scope	2
2.	BASELINE CONDITIONS	4
	Site Location	4
	Site Accessibility	4
	Bus Services	4
	Rail Services	5
	Walking and Cycling	6
	Controlled Parking Zones	6
	Existing Car Ownership	7
	Thurrock Car Parking Standards	9
	Car Club	10
	Space Syntax Walkability Index Analysis	11
3.	PROPOSED DEVELOPMENT	13
	The Masterplan Development	13
	Residential Phasing	13
	Proposed Site-Wide Car Parking Provision	14
	Car Parking Ratio Justification	14
	Zone 1 Car Parking Provision	18
4.	CAR PARKING MANAGEMENT	22
	Proposed Car Parking Management	22
5.	CYCLE PARKING	24
	Thurrock Cycle Parking Standards	24
	Residential Cycle Parking	24
	Non-Residential Cycle Parking	24
	Proposed Cycle Parking Management	25
6.	CONCLUSIONS	26
	Overview	26



Figures

Figure 1:	Site Location	4
Figure 2:	E01015921 : Thurrock 015A Census Data Output Area	7
Figure 3:	E01016013 : Thurrock 015D Census Data Output Area	7
Figure 4:	E01016014 : Thurrock 015E Census Data Output Area	8
Figure 5:	Zone 1 Layout	.18

Tables

Table 1:	Bus Service Summary	5
Table 2:	Car Ownership Levels (Number of Households)	8
Table 3:	Car Ownership Levels (Number of Households)	9
Table 4:	Residential Car Parking Standards (minimum)	10
Table 5:	Masterplan residential phases	13
Table 6:	Site-Wide Car Parking Ratio Matrix	14
Table 7:	Zone 1 Car Parking Range – Flats and Apartments	20
Table 8:	Zone 1 Car Parking Range – Houses	20
Table 9:	Cycle Parking Standards (minimum)	24

Appendices

A. Space Syntax Walkability Index & Location Efficiency Analysis



1. INTRODUCTION

General

- 1.1. Waterman Infrastructure & Environment Limited (Waterman) has been instructed by Purfleet Centre Regeneration Limited (PCRL, the Applicant) to provide a Car Parking Strategy and Cycle Parking Strategy for Zone 1 of approved proposals for the redevelopment of land located north of the River Thames and south of the Channel Tunnel Rail Link in Purfleet-on-Thames, Essex (the Purfleet Centre Regeneration Scheme), approved under application reference 20/01129/CV.
- 1.2. The strategy presented in this report will be refined as each Zone of the proposed development is brought forward for detailed design and reserved matters applications.

Development Summary

1.3. Outline planning permission for the development has been approved, with all matters of detail reserved for later determination, save for access. The description of the approved development is as follows:

Minor material amendment under Section 73 of the Town and Country Planning Act 1990 in respect of planning permission ref. 17/01668/OUT (Application for outline planning permission, with all matters reserved for subsequent approval, except for means of access, for mixed-use redevelopment involving the demolition of existing buildings and other structures, site preparation works, and the development of up to 2,850 dwelling houses, up to 11,000 sg.m (f/s) of business uses, up to 8,880 sq.m (f/s) of shops, up to 5,220 sq.m (f/s) of restaurants and cafes, up to 900 sq.m (f/s) drinking establishments, up to 20,000 sq.m (f/s) of hotel accommodation, up to 18,300 sq.m (f/s) of non-residential institutions uses, comprising a primary school, secondary school and sixth form, medical and community uses, up to 6,200 sq.m (f/s) of assembly and leisure uses, up to 135,000 sq.m (f/s together with external backlot production space) film and television production space including ancillary workshops, offices and post production facilities and ancillary infrastructure, together with ancillary car park, provision of temporary railway station facilities, up to 1,600 sq.m (f/s) of upgraded railway station facilities and local waste and power facilities, all together with associated vehicle parking, open space, landscape and public realm provision, ecological mitigation, highways, pedestrian and vehicular access routes, and other associated engineering, utilities and infrastructure works etc. - Purfleet Centre) to seek approval for a number of amended parameter plans and variations to planning conditions, including B2 (Accordance with plans), to account for three key changes to the approved scheme comprising the relocation of the primary school site, realignment of a primary road and repositioning of the improved Purfleet railway station facilities.

1.4. PCRL has obtained outline planning permission¹ for the Purfleet regeneration scheme and has been granted approval of reserved matters² for Sub-Zone 1A. This assessment focuses on the remaining zones of the Purfleet masterplan area awaiting detailed design (i.e. all zones excluding Sub-Zone 1A).

New Train Station

1.5. As part of a new Town Centre for Purfleet-on-Thames, a new train station building will be built in Development Zone 1, replacing the existing Purfleet Station building. The new station building will be adjacent to a mix of new land uses and be integrated into the existing rail network infrastructure,

² 18/00313/REM granted on 10 January 2020 pursuant to 17/01668/OUT.

1

Zone 1 Car Parking Strategy (Condition I1) & Cycle Parking Strategy (Condition I3) Project Number: WIE13745 Document Reference: WIE13745.103.R.8.5.3.CPS

¹ 20/01129/CV granted on 8 January 2021.



including the existing platforms, which would be retained. Alongside the new station building, a new highway and pedestrian bridge would be constructed over the railway line to replace the existing level crossing which shall become redundant.

Highway Infrastructure

1.6. The development team is in the process of developing the carriageway, pedestrian and cycle design on this regeneration project with the emphases being on environmentally friendly measure such as excellent pedestrian access.

Report Scope

1.7. The purpose of this report is to provide a Car Parking Strategy and Cycle Parking Strategy for Zone 1 of the Purfleet Centre Regeneration Scheme, in accordance with Condition I1 and I3 of application reference 20/00129/CV. This document also proposes the strategy for Zone 1 within the context of the strategy that has been considered for parking provision and management across the wider Purfleet Centre site. In accordance with Condition I1, the specific purpose of this report is to '...identify the standard of car parking provision that is to apply within each Sub-Zone of that Zone of development'. Condition I1 and the reason for it, reads as follows:

'Save in respect of Reserved Matters for Sub-Zone 1A, no applications for Reserved Matters approval shall be submitted in respect of any Zone until a Car Parking Strategy has been submitted to, and approved in writing by, the local planning authority to identify the standard of car parking provision that is to apply within each Sub-Zone of that Zone of development. The submitted Car Parking Strategy for each Zone shall be in accordance with Thurrock Council's parking policy from time to time.

The details of car parking contained within Reserved Matters applications shall accord with the approved Car Parking Strategy for the Sub-Zone to which the Reserved Matters application relates. The parking areas shall be constructed, surfaced, laid out and made available for such purposes in accordance with the relevant Reserved Matters approval prior to the first occupation of the buildings/uses to which they relate and permanently retained as such thereafter.

Reason: In the interests of highway safety and to ensure that adequate car parking provision is available in accordance with policies PMD8 and PMD9 of the adopted Thurrock LDF Core Strategy and Policies for the Management of Development (2015).'

Site-wide Considerations

- 1.8. The strategy presented in this report will be refined as each Zone of the proposed development is brought forward for detailed design and reserved matters submissions.
- 1.9. The strategies for car parking provision and management across the Purfleet Centre site include, but are not limited to a site wide Controlled Parking Zone enforced in the private areas by the appointed site wide parking management company and in the public area by an arrangement with Thurrock Council.
- 1.10. Appropriate parking ratios will be utilised for the residential elements, including reduced parking ratios for apartments near the railway station, particularly private rental sector apartments.
- 1.11. The strategies also seek to minimise employment parking provision to an appropriate level. All onstreet and off-street parking bays will be demarcated, and it is anticipated that a zonal parking arrangement will be used to allocate on-street parking.

2 Zone 1 Car Parking Strategy (Condition I1) & Cycle Parking Strategy (Condition I3) Project Number: WIE13745 Document Reference: WIE13745.103.R.8.5.3.CPS



- 1.12. The parking strategy will include provision for off-street and on-street electrical charging bays and management structure of the private parking service.
- 1.13. Blue Badge and accessible parking will be appropriately accommodated and prioritised when parking allocations are established.

Cycle Parking

1.14. The report also provides a Cycle Parking Strategy for Zone 1 of the Purfleet Centre Regeneration Scheme, in accordance with Condition I3 of application reference 20/00129/CV, as follows:

'Save in respect of Reserved Matters for Sub-Zone 1A, no applications for Reserved Matters approval shall be submitted in respect of any Zone until a Cycle Parking Strategy has been submitted to, and approved in writing by, the local planning authority in respect of that Zone. The Cycle Parking Strategy shall:

1. provide for not less than 1 secure and covered space per Residential Unit (which for the avoidance of doubt can be included in garage space);

2. identify the standards of cycle parking provision for all non-residential uses that are to apply within each Sub-Zone of that Zone of development;

3. identify how all cycle parking shall be secure and weather protected, and capable of use by electric cycles; and

4. accord with Thurrock Council's parking policy from time to time.

Each Reserved Matters application shall provide full details of the number, size, location, design and materials of secure and weather protected cycle parking facilities to serve the proposed development in the Sub-Zone to which the Reserved Matters application relates and shall be in accordance with the approved Cycle Parking Strategy for the relevant Zone. Such secure and weather protected cycle parking approved in writing by the local planning authority shall be installed on site prior to the first occupation of the buildings/uses to which it relates and shall thereafter be permanently retained for sole use as cycle parking/powered two wheelers for the users and visitors of the development.

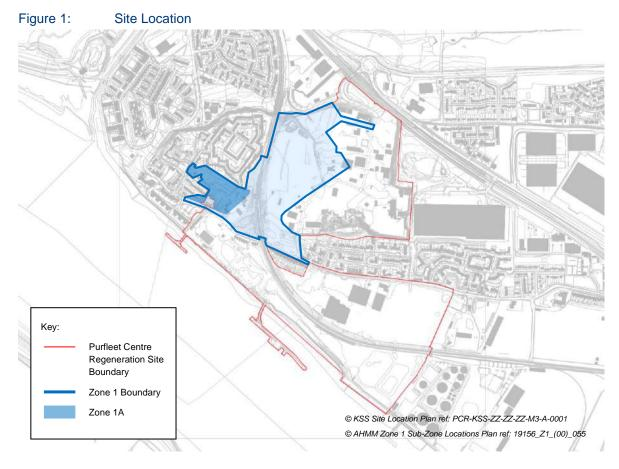
Reason: To reduce reliance on the use of private cars, in the interests of sustainability, highway safety and amenity in accordance with Policies PMD2 and PMD8 of the adopted Thurrock LDF Core Strategy and Policies for the Management of Development (2015).'



2. BASELINE CONDITIONS

Site Location

2.1. The Site is located on the north bank of the River Thames, upstream of the Queen Elizabeth II Bridge. It comprises a substantial part of the community of Purfleet-on-Thames and occupies an area of 62.85 hectares of previously developed land, stretching between the River Thames and the High Speed 1 railway line (CTRL) (High Speed 1 Rail Link) in the north. The location of the Site is shown in Figure 1 below.



Site Accessibility

Bus Services

2.2. The existing bus routes that serve the Site are routes 11, 25 and 44. A summary of the existing routes is provided in Table 1 overleaf.



Route	Route Summary	Day	First Bus	Last Bus	Frequency
11	Purfleet Stn – Usk Road, Aveley - Ockendon Railway Stn – North Stifford – Palmers College – Orsett Hospital – Stanford le Hope - Basildon Hospital - Basildon Bus Stn	Mon-Fri	07:15	19:05	120 min
	Basildon Bus Stn – Basildon Hospital – Stanford le Hope – Orsett Hospital – Palmers College – North Stifford – Ockendon Railway Stn – Usk Road, Aveley – Purfleet Stn	Mon-Fri	08:56	19:00	120 min
25	Tank Hill Road, Purfleet - Garrison Estate, Purfleet – Purfleet Stn - Stonehouse Corner - West Thurrock - Grays Bus Stn - Hathaway Road Shops - Hathaway Academy – Crawford Avenue – Kingsman Drive (for William Edwards School)	Mon-Fri	07:37	-	-
(School Bus)	Kingsman Drive (for William Edwards School) – Stifford Clays – Hathaway Academy – Hathaway Road Shops – Grays Bus Station – West Thurrock – Stonehouse Corner – Purfleet Stn – Garrison Estate, Purfleet – RSPB Purfleet	– Stifford Clays – ny – Hathaway ays Bus Station – Mon-Fri Stonehouse Stn – Garrison	-	16:04 (Mon) 15:49 (Tues-Fri)	-
44	Lakeside Bus Stn - Lakeside Retail Park - Uplands Estate, Purfleet - Garrison Estate, Purfleet - Purfleet Stn - Stonehouse Corner - West Thurrock - Grays Bus Stn	Mon-Fri Sat Sun	04:32 06:13 06:22	22:48 17:38 18:53	30 min 30 min 120 min
	Grays Bus Stn – West Thurrock – Stonehouse Corner – Purfleet Stn – Garrison Estate, Purfleet – Uplands Estate, Purfleet – Lakeside Retail Park – Lakeside Bus Stn	Mon-Fri Sat Sun	07:02 08:16 08:40	22:05 18:32 18:25	30 min 30 min 120 min

Table 1: Bus Service Summary

2.3. It is intended that the development will provide a bus service to Lakeside subject to a minimum half hour frequency of service, with proposed access to bus stops and bus services to be provided within 400m of every dwelling.

Rail Services

- 2.4. Purfleet Station is located in the south-western part of the Site, which is operated by c2c providing services between Grays and London Fenchurch Street, which takes an average of 40 minutes' travel time. In total, Purfleet Station has a frequency of 4 trains per hour.
- 2.5. As part of the development, a new train station building will be built in Development Zone 1, replacing the existing Purfleet Station building. The new station building will be adjacent to a mix of new land uses and be integrated into the existing rail network infrastructure, including the existing platforms, which would be retained.



2.6. Alongside the new station building, a new highway and pedestrian bridge would be constructed over the railway line to replace the existing level crossing which shall become redundant.

Walking and Cycling

- 2.7. The Site has appropriate footways in the local area which benefit from street lighting, with the National Cycle Network Route 13 located to the east and south of the Site. Much of the cycling route section provides an excellent environment for cyclists, with designated or defined shared use cycle paths which are clearly marked on the surface and vertical signage is present. Most of the current crossing points at side roads and accesses have dropped kerbs and tactile paving.
- 2.8. Overall, the roads surrounding the vicinity of the Site are considered conducive to cycling, (as outlined within the Transport Assessment) given the relatively low number of collisions recorded involving cyclists, over the latest 5-year period.
- 2.9. At present, the Site is highly car dependent, however there is the ambition to enable modal shift and a reduction in congestion though encouraging walking, cycling and the servicing of daily needs locally through the delivery of Purfleet-on-Thames Town Centre.

Controlled Parking Zones

2.10. There are two existing Controlled Parking Zones (CPZ) within Purfleet-on-Thames:

Purfleet parking zone P1 (Monday to Friday, 10am to 3pm):

- Beacon Hill;
- Church Hollow, numbers 1 to 47;
- Church Lane, numbers 1 to 10;
- Caspian Way, numbers 2, 4, 6 and 8;
- Dipping Bungalows, Caspian Way;
- Hollow Cottage, Caspian Way;
- Hollow Cottages, numbers 1 to 18, Caspian Way;
- Linnet Way;
- The Parsonage, Caspian Way.

Purfleet parking zone P2 (Monday to Friday, 10am to 3pm):

- Botany Cottages, London Road;
- Botany Terrace, London Road;
- High Street, numbers 1 to 7, London Road;
- Railway Cottages, London Road;
- Riverview Flats, London Road;
- Riverview Terrace, London Road;
- Southland Terrace, London Road;
- Station Terrace, London Road;
- Sussex Terrace, London Road.



Existing Car Ownership

2.11. To provide an indication of the current level of local car ownership the 2011 Census data has been interrogated for car ownership/availability within the 'E01015921 : Thurrock 015A', 'E01016013 : Thurrock 015D' and 'E01016014 : Thurrock 015E' output areas, within which the Site and neighbouring residential areas are located.

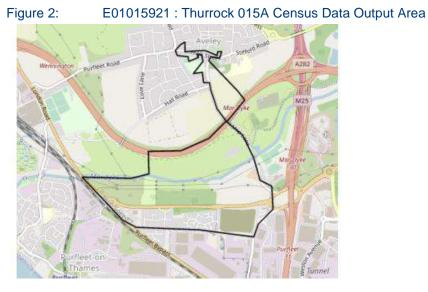
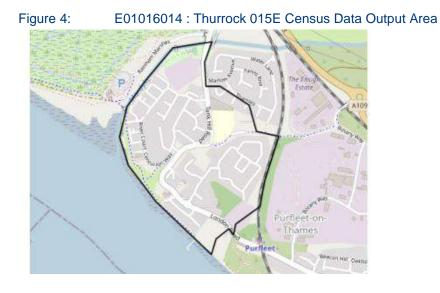


Figure 3: E01016013 : Thurrock 015D Census Data Output Area







2.12. The resultant car ownership data is provided in Table 2 below.

	vellings o cars or vans in household	328	220	
0N 15A	o cars or vans in household		220	548
2		46	42	88
00 00 00 00 00 00 00 00 00 00 00 00 00	car or van in household	152	137	289
E01015921 : Thurrock 015A 3 1 0 3 1 0 1 0 1 0 1 0 1 0 1 0 1 0 1 0 1 0 1 0	cars or vans in household	130	41	171
Sur E Sur	im of All cars or vans in the area	412	219	631
Ca	r Ownership per Household	1.3	1.0	1.2
Dw	vellings	467	548	1,015
Og No	o cars or vans in household	71	137	208
E01016013 : Thurrock 015D 3 c 3 c 3 c 3 c 3 c 3 c 3 c 3 c 3 c 3 c	car or van in household	233	318	551
1010 2 c	cars or vans in household	163	93	256
он Ц Sui	m of All cars or vans in the area	559	504	1,063
Ca	r Ownership per Household	1.2	0.9	1.1
Dw	vellings	410	599	1,009
Щ No	o cars or vans in household	91	165	256
E01016014 : Thurrock 015E 3 c 3 c 3 c 3 c 3 c 3 c 3 c 3 c 3 c 3 c	car or van in household	195	338	533
1010 2 c	cars or vans in household	124	96	220
ы Ц Sui	im of All cars or vans in the area	443	530	973
Ca	r Ownership per Household	1.1	0.9	1.0

Note:

Data based on LC4415EW - Accommodation type by car or van availability by number of usual residents aged 17 or over in household Census Data 2011, per number of households. This data is available on the NOMIS website - https://www.nomisweb.co.uk/census/2011/local_characteristics

8 Zone 1 Car Parking Strategy (Condition I1) & Cycle Parking Strategy (Condition I3) Project Number: WIE13745 Document Reference: WIE13745.103.R.8.5.3.CPS



- 2.13. The above Census data indicates that the existing car ownership for houses is between 1.1 and 1.3 cars per dwelling, and the car ownership for flats/apartments is between 0.9 and 1 car per dwelling. This results in an overall average car ownership level of between 1 and 1.2 cars per dwelling across the local area.
- 2.14. Additional interrogation has been undertaken to establish the existing level of car ownership based on tenure, considering private ownership, social rented and private rented households located within the output areas assessed. The resulting car ownership by tenure data is provided in Table 3 below.

Output Area	Category	Private owned or shared ownership	Social rented	Private rented
E01015921 : Thurrock 015A	Dwellings	430	357	222
	No cars or vans in household	37	148	71
	1 car or van in household	243	173	117
	2 cars or vans in household	150	36	34
	Sum of All cars or vans in the area	543	245	185
	Car Ownership per Household	1.3	0.7	0.8
E01016013 : Thurrock 015D	Dwellings	568	47	400
	No cars or vans in household	61	20	127
	1 car or van in household	311	25	215
	2 cars or vans in household	196	2	58
	Sum of All cars or vans in the area	703	29	331
	Car Ownership per Household	1.2	0.6	0.8
E01016014 : Thurrock 015E	Dwellings	357	44	147
	No cars or vans in household	26	19	43
	1 car or van in household	193	20	76
	2 cars or vans in household	138	5	28
	Sum of All cars or vans in the area	469	30	132
	Car Ownership per Household	1.3	0.7	0.9

Table 3: Car Ownership Levels (Number of Households)

Note: Data based on LC4416EW - Tenure by car or van availability by number of usual residents aged 17 or over in household Census Data 2011, per number of households. This data is available on the NOMIS website https://www.nomisweb.co.uk/census/2011/local_characteristics

2.15. The above census data indicates that the existing car ownership for private owned/shared ownership households is between 1.2 and 1.3 cars per dwelling, the car ownership for social rented households is between 0.6 and 0.7 cars per dwelling and the existing level of car ownership for private rented households is between 0.8 and 0.9 cars per dwelling.

Thurrock Car Parking Standards

2.16. The Thurrock Parking Standards and Good Practice (March 2012) document provides details of the



existing car parking standards for all developments within the Thurrock area.

2.17. The minimum residential car parking standards are detailed in Table 4 below.

Table 4: Residential Car Parking Standards (minimum)

Dwelling Type/Use	Range
Flats – High Accessibility ¹	0 - 1.0 spaces per dwelling
Flats – Medium Accessibility ²	1.0 - 1.25 spaces per dwelling
Flats – Low Accessibility ³	Minimum 1.25 spaces per dwelling
Houses* – High Accessibility ¹	0 – 1.5 spaces per dwelling
Houses* – Medium Accessibility ²	1.5 - 2.0 spaces per dwelling
Houses* – Low Accessibility ³	Minimum 2.0 spaces per dwelling
Visitors and unallocated	0.25 spaces per dwelling in addition to the above unallocated and designed on-street where appropriate

(1) High Accessibility – High accessibility is defined as within 1km walking distance of a rail station and within an existing or proposed controlled parking zone.

 Medium Accessibility – Medium accessibility is defined as within 1km walking distance of a designated Town Centre or within 400metres of a bus stop that is subject to a minimum service of 20mins or less.

(3) Low Accessibility – includes those areas outside medium and high accessibility areas.
 * For houses with one bedroom the standards for flats will apply. For houses with 4 or more bedrooms, an additional parking space will be permitted.

2.18. It should be noted that the existing level of car ownership is in line with the 'High Accessibility' Thurrock parking requirements, despite the existing low levels of accessibility to services, facilities and public transport within Purfleet-on-Thames.

Car Club

- 2.19. Car Clubs are very popular in urban areas outside of London where there is low car ownership and good access to public transport, such as the proposed Site. Car Clubs give local people freedom to access a car or van where and when they need one, without any of the difficulties or expense of ownership (e.g. no servicing, insurance, parking, MOT or repairs) in addition to reducing demand for second car ownership.
- 2.20. As Thurrock Council is also responsible for parking controls in the area, there is also strong interest in making such facilities available.
- 2.21. The Car Club will be open to the wider community which would encourage further low car ownership and give potential to expand the car club to provide more vehicles in possibly more locations.
- 2.22. A Car Club facility will be provided and available for use by residents, employees and site users, with car club vehicles provided on-site providing there is sufficient demand from the local community. The Car Club provision will be monitored and spaces for dedicated car club use increased as demand grows within the development.
- 2.23. In addition, the literature surrounding car clubs provides a range of equivalent parking spaces per Car Club bay. For instance, 'Sustrans'³ states

10 Zone 1 Car Parking Strategy (Condition I1) & Cycle Parking Strategy (Condition I3) Project Number: WIE13745 Document Reference: WIE13745.103.R.8.5.3.CPS

³ <u>https://www.sustrans.org.uk/what-you-can-do/use-your-car-less/car-clubs-and-car-sharing</u>



'One car club car replaces over 20 private cars, helping to reduce traffic jams and free up parking spaces.'

2.24. A more moderate view by 'CarPlus'⁴ states:

....5.4 people per car club car give up their personal vehicle. This means that for each new car club car, 4 parking spaces are no longer required

- 2.25. Therefore, a single Car Club facility can be deemed equivalent to between 4-20 car parking spaces, whilst removing many of the negative associations with owning a car.
- 2.26. The proposals to design a minimum of 5 Car Club spaces within each zone, to be increased in line with demand over time, which is the equivalent to the replacement of up to 20 cars per Car Club vehicle based on industry findings. The provision of Car Club facilities is expected to negate the need for car ownership, particularly second car ownership, for residents, therefore limiting the overall parking requirements across the Site.

Space Syntax Walkability Index Analysis

- 2.27. Space Syntax has undertaken 'Walkability Index' analysis to evaluate "outflow" movement demand from the development into the wider area. The results of its work have informed the overall Transport Assessment, providing evidence for the Sustainable Urban Mobility strategy by demonstrating how the designs release pressure on:
 - a) the wider road network; and
 - b) parking capacity on site by encouraging local trip containment.

Local trip containment

2.28. 'Walkability Index' analysis has evaluated the potential of the development to generate local walking trips and, as a consequence, to reduce levels of car-dependence. The factors that influence walkability are:

Public Transport Accessibility

2.29. The location of bus and train stops within a short walk from households and other local buildings.

Land Use Mix

2.30. The number of different 'everyday' land uses, including shops, schools/education and offices/workplaces within a short walk from households and other local buildings.

Spatial Layout Attraction

- 2.31. The connectedness of the street and footway/cycleway network, allowing effective non-car movement across the local area.
- 2.32. A Walkability Index has been calculated for the current site as well as for a set of case study locations. This analysis has been used to produce a Future Scenario Walkability Index to evaluate the likely impact of the development. A commentary has then been produced to describe the consequential benefits of the design approach to local road capacity, attached at *Appendix A* of this document for reference.
- 2.33. The assessment indicates that Purfleet-on-Thames at present has a has a middle-order Walkability

⁴ <u>https://www.rgp.co.uk/publications/car-clubs/</u>

11

Zone 1 Car Parking Strategy (Condition I1) & Cycle Parking Strategy (Condition I3) Project Number: WIE13745 Document Reference: WIE13745.103.R.8.5.3.CPS



Index score. In combination with a low-Density Score, this result suggests that significant development could be supported while maintaining strong walkability.

- 2.34. With the implementation of the proposed Phase 1 development, the Land Use Mix and Public Transport Accessibility improve significantly from the existing condition, while local Spatial Connectivity also improves. These characteristics produce a higher Walkability Index than existing and are likely to encourage trips to be conducted within the development using active sustainable modes. This in turn is likely to reduce car-dependence and demand for parking.
- 2.35. The catchment analysis, undertaken as part of the assessment, shows the whole of Purfleet-on-Thames to be accessible on foot for people living within the development. This suggests significant potential to reduce outflow private vehicle trips when coupled with a high level of Land Use Mix within the development.
- 2.36. Much of the borough is currently accessible within a 30-minute cycle journey, demonstrating the significant potential for an increase in cycling to and from the site and, as a result, reduce car trips. This is particularly important when combined with local planning and design measures to promote cycling within the development.
- 2.37. Alongside Walkability, Cyclability is a factor that has the potential to be enhanced across the local Thurrock area.
- 2.38. Overall, the Walkability Index has informed the Urban Design strategy, providing evidence to demonstrate how the design supports a 'slow speed, active mobility' urban design approach that, with wide footways, narrow roadways, tight turning radii, minimal road markings, will encourage residents of and visitors to the development to move around by walking and cycling.



3. PROPOSED DEVELOPMENT

The Masterplan Development

- 3.1. The masterplan envisions a new Town Centre for Purfleet-on-Thames. The illustrative masterplan is included in Appendix A. The intention is to integrate new uses with surrounding residential areas and existing transport infrastructure. It includes the demolition of existing structures and provision of up to:
 - 2,850 dwellings (mix of studio, 1 bedroom, 2 bedroom, 3 bedroom and 4 bedroom apartments and houses) including a proportion of affordable housing;
 - 11,000m² of business uses;
 - 8,880m² of shops;
 - 5,220m² of restaurants and cafes;
 - 900m² of drinking establishments;
 - 20,000m² of hotel accommodation;
 - 18,300m² of non-residential institutions, comprising a primary school, a secondary school, integrated medical centre and community uses;
 - 6,200m² of leisure uses;
 - 135,000m² of film / TV studios, including workshops, offices and postproduction facilities and infrastructure; and
 - 1,600m² of new railway station building and local waste and power facilities.

Residential Phasing

3.2. The development of the residential units will be split across 13 Sub-Zones across Zones 1, 2, 5, 6 and 8 of the consented development, as shown in Table 5 below.

Table 5.				
Phase	Number of homes (approximate split between apartments and houses where known)	Build duration (months) (approx.)	Build completion (approx.)	
1A	61 (all houses)	20	January 2023	
1B	188 (all apartments)	20	February 2024	
1C	165 (151 apartments, 14 houses)	22	February 2025	
1D1	192 (145 apartments, 47 houses)	20	June 2024	
1D2	194 (167 apartments, 27 houses)	22	September 2025	
1D3	200 (121 apartments, 79 houses)	21	June 2027	
2B	309	Unknown		
2C	261	Unknown		
2D	173	Unknown		
5A	260	Unknown		

Table 5: Masterplan residential phases

13 Zone 1 Car Parking Strategy (Condition I1) & Cycle Parking Strategy (Condition I3) Project Number: WIE13745 Document Reference: WIE13745.103.R.8.5.3.CPS



Phase	Number of homes (approximate split between apartments and houses where known)	Build duration (months) (approx.) Build completior (approx.)				
5B	260	Unknown				
6	224	Unknown				
8	194	Unknown				
Total	2,681	Unk	known			

Proposed Site-Wide Car Parking Provision

- 3.3. The proposed strategy is to provide a maximum parking ratio of 0.8 car spaces per apartment/flat and 1.25 spaces for houses across the Site, with a lower variation to the above ratio in highly accessible zones within the Site.
- 3.4. As such, the maximum car parking ratio across the Site for the Proposed Development is as follows:
 - Studio/1 bedroom flats and apartments 0.5 spaces per dwelling;
 - 2+ bedroom flats and apartments 0.8 spaces per dwelling;
 - 2+ bedroom houses 1.25 spaces per dwelling.
- 3.5. The ratio for each Zone will be determined based on a matrix which takes into account the Space Syntax 'Walkability Index' and accessibility of each Zone to public transport, local facilities and employment/commercial uses, as summarised in Table 6 below.

Table 6: Site-Wide Car Parking Ratio Matrix

	Private Re	nted Sector	Market Housing						
Accessibility Index	Fla	ats	Fla	Houses					
	Studio/1 bed	2+ bed	Studio/1 bed	2+ bed					
High Accessibility	Car Free	0.5 spaces per dwelling	0.5 spaces per dwelling	0.5-0.8 spaces per dwelling	1.25 spaces per dwelling				
Medium Accessibility	0.5 spaces per dwelling	0.5 - 0.8 spaces per dwelling	0.5 - 0.8 spaces per dwelling	0.8 spaces per dwelling	1.25 spaces per dwelling				
Low Accessibility	0.5 spaces per dwelling	0.8 spaces per dwelling	0.8 spaces per dwelling	1 space per dwelling	1.25 – 2* spaces per dwelling				

*2 spaces in exceptional circumstances e.g., 3-4+ bedroom houses in lowest accessibility areas

Car Parking Ratio Justification

Existing Car Ownership

3.6. As identified earlier within this document, 2011 Census data indicates that the existing car ownership for houses is between 1.1 and 1.3 cars per dwelling and the car ownership for

> Zone 1 Car Parking Strategy (Condition I1) & Cycle Parking Strategy (Condition I3) Project Number: WIE13745 Document Reference: WIE13745.103.R.8.5.3.CPS



flats/apartments is between 0.9 and 1 car per dwelling, resulting in an overall average car ownership level of between 1 and 1.2 cars per dwelling within the local area.

- 3.7. It should be noted that a large proportion of the proposed residential provision within the Town Centre area is to be Private Rented Sector (PRS) housing, which typically records lower levels of car ownership than privately owned households. The 2011 Census data relating to tenure identified that the existing car ownership for private owned/shared ownership households is between 1.2 and 1.3 cars per dwelling, the car ownership for social rented households is between 0.6 and 0.7 cars per dwelling and the existing level of car ownership for private rented households is between 0.8 and 0.9 cars per dwelling.
- 3.8. The 2011 Census data is based on the existing situation, with Purfleet-on-Thames and the surrounding areas not considered accessible to services, employment or leisure facilities. Without the improvements to accessibility that will be introduced as a result of the development proposals, the existing residential dwellings record a car ownership level that is in line with the proposed site-wide parking ratio, which is representative of the 'High Accessibility' range specified within the Thurrock Parking Standards and Good Practice (March 2012) guidance.
- 3.9. Given the proposed improvements to accessibility and considering the existing levels of car ownership within the area, it is considered that a lower car parking ratio than that specified within the Thurrock guidance is appropriate for the residential elements of the Site, given the improvements to sustainability and access to public transport modes.

Internalisation

- 3.10. The genuinely mixed-use nature of the scheme and provision of commercial/employment elements within the Site encourages internalisation of trips, with residents remaining within the Site to access employment, therefore resulting in shorter commuting trips than can be undertaken by sustainable modes of travel (e.g., walking, cycling and the proposed Ensign bus service).
- 3.11. Trip generation and distribution calculations undertaken for the Transport Assessment determined that, based on 2011 Census origin/destination data, that around 32% of trips to work by car stay internal to the home ward. It is reasonable to assume that this figure would remain consistent following the construction and occupation of the Proposed Development given the mix of land uses and transport enhancements proposed within the Site.

Private Rented Sector and Build-To-Rent Properties

- 3.12. As previously identified, the existing car ownership for social rented households is between 0.6 and 0.7 cars per dwelling and the existing level of car ownership for private rented households is between 0.8 and 0.9 cars per dwelling.
- 3.13. This level of car ownership is currently provided within an area of poor accessibility to public transport, services and local facilities. With the proposed improvements to accessibility to be implemented as part of the proposed development, the resulting level of car ownership among rented households would be expected to reduce further.
- 3.14. Zone 1, within which a large proportion of the Town Centre households will be PRS, benefits from direct access to retail, employment, education and public transport can be deemed to effectively operate with significantly reduced car parking, with car-free operation to be a viable option taking into account the access to services, and proposed parking controls.



Access to Public Transport

- 3.15. Accessible and frequent public transport services is key to reduce the dependence on car travel, and as a result justify the lower provision of car parking within the Site.
- 3.16. As previously identified, a new train station building will be built in Development Zone 1, replacing the existing Purfleet Station building. The new station building will be adjacent to a mix of new land uses and be integrated into the existing rail network infrastructure, including the existing platforms, which would be retained. Alongside the new station building, a new highway and pedestrian bridge would be constructed over the railway line to replace the existing level crossing which shall become redundant.
- 3.17. The development will provide a bus service, operated by Ensign Buses, which is to serve the Site, providing access to the local area and is to be subject to a minimum half hour frequency of service. Proposals seek to provide access to bus stops and bus services within 400m of every dwelling, approximately 5 minutes' walk time based on an average walk speed of 1.33m per second.
- 3.18. Within Zone 1, access to bus services is to be provided well within 400m walking distance of every dwelling and both the proposed temporary and new train stations are located well within 1km walking distance of every dwelling in Zone 1. It is therefore considered that all areas of Zone 1 benefit from **High Accessibility**.

Design

- 3.19. The proposed development is to be designed to ensure pedestrian and cyclist priority over car use, with the internal highway layout designed in such a way that walking and cycling becomes an attractive and realistic alternative to car travel, subsequently reducing the need for car travel and car ownership requirements.
- 3.20. Walking and cycling routes are to be designed to provide direct access to local facilities, amenities and public transport stops, with the routes intended to reduce travel time via these modes at the expense of car use. Dedicated walking and cycle links, one-way routing and restricted car access will be implemented to encourage walking and cycling as an alternative to car use, with all streets designed to be 20mph safe streets anticipating multi-modal movement to be accommodated on the carriageway.
- 3.21. As previously identified, the development is to be designed to ensure that bus routes available with 400m (5 mins walk) of every dwelling within the Site.
- 3.22. In the context of the Proposed Development, the proposals for on-site public realm, amenity areas and recreational space, will offer services to local people within the area, which will reduce the need to travel away from the Site.

Parking Restrictions

- 3.23. As the residential road network will remain private, a parking control service will be utilised to enforce parking regulations on the site giving the parking control normally achieved by a CPZ.
- 3.24. To ensure that no unauthorised parking, including additional unpermitted household vehicles, and that short stay visitor parking is properly controlled, it is anticipated that a site wide permit scheme will be enforced.
- 3.25. The zonal parking provision and parking strategy will be monitored and reviewed as the Purfleet Centre Regeneration Scheme develops to ensure that parking is not displaced into neighbouring

16 Zone 1 Car Parking Strategy (Condition I1) & Cycle Parking Strategy (Condition I3) Project Number: WIE13745 Document Reference: WIE13745.103.R.8.5.3.CPS



areas or zones within the Site.

Access to Car Clubs

- 3.26. For each of the development zones, 5 Car Club spaces will be provided to give choice in terms of car accessibility. Given Car Clubs are a direct payment service, not only do they result in the reduction of car ownership, they also reduce the frequency and the length of individual car trips. Discounts and introductory offers will be investigated and implemented for residents in early years of scheme operation.
- 3.27. The proposals to provide a minimum of 5 Car Club spaces within each zone, the equivalent to the replacement of up to 20 cars per Car Club vehicle, based on industry findings, is expected to negate the need for car ownership, particularly second car ownership, for residents. This limits the overall parking requirements across the Site, allowing for a reduced parking ratio than that identified in Thurrock's guidance.
- 3.28. Car Club spaces will predominantly be located close to apartment buildings, which are typically subject to lower levels of occupation by families, where the provision is considered more likely to encourage residents to be car free, although car club spaces will be available for use by all members. Additionally, Car Club vehicles will be located within the Town Centre area, close to the railway station, to assist with a reduced dependence on car ownership and encourage modal shift in favour of sustainable travel modes.
- 3.29. The Car Club provision will be monitored and spaces for dedicated Car Club use increased as demand grows within the development.

Travel Plan

- 3.30. The implementation of stringent Travel Plan measures would be expected to encourage a modal shift among residents, employees and site users away from car use to more sustainable modes of travel including walking, cycling and public transport use.
- 3.31. This modal shift away from car use would in-turn reduce the overall need for car ownership, particularly taking into account the proposed improvements to access to public transport and access to car club facilities when car use is absolutely necessary.

Future Trends, Opportunity and Technology

- 3.32. With the Proposed Development's construction programme extending into the future, the car parking strategy will be reviewed in accordance with ongoing and future travel and car ownership trends.
- 3.33. It is acknowledged that there is current trend for reduced levels of car ownership amongst young people, be it through the expense of owning and maintaining a vehicle, availability of public transport services or environmental choices of the individual. This trend is anticipated to influence future car ownership levels and the necessity for car parking.
- 3.34. There is an ongoing increase to the reach of Mobility-as-a-Service (MaaS) outside of City locations, which is a type of service that through a joint digital channel enables users to plan, book, and pay for multiple types of mobility services such as Uber. The concept of MaaS results in a shift away from personally owned modes of transportation and towards mobility provided as a service.
- 3.35. The trend towards MaaS is being driven by new mobility service providers such as carpool and ridesharing companies, bicycle-sharing systems programs, scooter-sharing systems and

17



carsharing services as well as on-demand "pop-up" bus services. As such, MaaS is anticipated to result in a decline in private car ownership.

- 3.36. With the ongoing Covid-19 situation significantly restricting movement and travel for many, home, remote and digital working has become the norm for many in employment. The use of digital working had been on the increase in previous years, with the Covid-19 situation significantly accelerating the uptake of this method of working. It is considered highly likely that digital working will continue to increase following a return to non-Covid-19 conditions. The provision of appropriate internet connections within new developments facilitates digital working and negates the need to commute or travel to a place of work regularly, therefore further reducing the necessity of car use and ownership.
- 3.37. The Site benefits from jetty infrastructure that, subject to design and structural considerations, offers the potential to be developed to provide a Thames Clipper berthing facility with tidal access. The provision of Thames Clipper access is a scheme ambition, however, would be the subject of a detailed feasibility assessment and a later application and relevant consents. Should this be made available, the facility would offer a further alternative to car travel, therefore reducing the need for car ownership and subsequently car parking.

Zone 1 Car Parking Provision

3.38. Taking into account the above factors, the proposed strategy is to provide a maximum parking ratio in line with the High Accessibility to public transport, employment, retail, services and facilities within the zone. The proposed Zone 1 layout is identified in Figure 5 below.

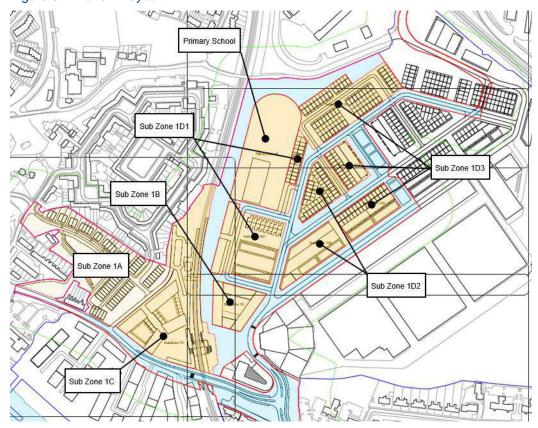


Figure 5: Zone 1 Layout

18 Zone 1 Car Parking Strategy (Condition I1) & Cycle Parking Strategy (Condition I3) Project Number: WIE13745 Document Reference: WIE13745.103.R.8.5.3.CPS



- 3.39. Zone 1 (excluding Sub Zone 1A) seeks to provide a total of 940 residential dwellings across 5 Sub Zones, as follows:
 - Zone 1B 189 Apartments/Flats;
 - Zone 1C 151 Apartments/Flats, 14 Houses;
 - Zone 1D1 145 Apartments/Flats, 47 Houses;
 - Zone 1D2 167 Apartments/Flats, 27 House; and
 - Zone 1D3 121 Apartments/Flats, 79 Houses.
- 3.40. As such, the maximum car parking ratio across Zone 1 is as follows:
 - PRS Studio flats and apartments car-free;
 - PRS 1 bedroom flats and apartments car-free;
 - PRS 2+ bedroom flats and apartments 0.5 spaces per dwelling;
 - Market Housing Studio flats and apartments car-free;
 - Market Housing 1 bedroom flats and apartments 0.5 spaces per dwelling;
 - Market Housing 2+ bedroom flats and apartments 0.5 0.8 spaces per dwelling;
 - Market Housing 2+ bedroom houses 1.25 spaces per dwelling.
- 3.41. The above parking ratio, applied to the proposed Zone 1 residential provision provides a range of parking to be provided within the Zone, as detailed in Table 7 (flats and apartments) and Table 8 (houses) overleaf.



Sub Zone	Studio	Ratio	Spaces	1 Bed	Ratio	Spaces	2 Bed	Ratio	Spaces	3 Bed	Ratio	Spaces	Total Flats	Total Spaces
Zone 1B	19	0	0	38	0-0.5	0-19	132	0.5-0.8	66-106	0	0.5-0.8	0	189	66-135
Zone 1C	0	0	0	66	0-0.5	0-33	68	0.5-0.8	34-54	17	0.5-0.8	9-14	151	43-101
Zone 1D1	0	0	0	23	0-0.5	0-12	107	0.5-0.8	54-86	15	0.5-0.8	8-12	145	62-110
Zone 1D2	0	0	0	23	0-0.5	0-12	117	0.5-0.8	59-94	27	0.5-0.8	14-22	167	73-128
Zone 1D3	0	0	0	14	0-0.5	0-7	80	0.5-0.8	40-64	27	0.5-0.8	14-22	121	54-93
Total Zone 1	19		0	164		0-83	504		253-404	86	45-70		773	298-567

Table 7: Zone 1 Car Parking Range – Flats and Apartments

Table 8: Zone 1 Car Parking Range – Houses

Sub Zone	2 Bed	Ratio	Spaces	3 Bed	Ratio	Spaces	4 Bed	Ratio	Spaces	Total Houses	Total Spaces
Zone 1B	0	1.25	0	0	1.25	0	0	1.25	0	0	0
Zone 1C	7	1.25	9	7	1.25	9	0	1.25	0	14	18
Zone 1D1	12	1.25	15	20	1.25	25	15	1.25	19	47	59
Zone 1D2	8	1.25	10	10	1.25	13	9	1.25	11	27	34
Zone 1D3	13	1.25	16	30	1.25	38	36	1.25	45	79	99
Total Zone 1	40		50	67		64	60		75	167	209*

*includes visitor parking



- 3.42. The above tables demonstrate that, in line with the Zone 1 car parking ratios as detailed at paragraph 3.37, the required car parking range for each Sub Zone within Zone 1, based on the proposed number and type of residential dwellings, will be as follows:
 - Zone 1B 66 135 parking spaces;
 - Zone 1C 61 119 parking spaces;
 - Zone 1D1 121 169 parking spaces;
 - Zone 1D2 107 162 parking spaces; and
 - Zone 1D3 153 192 parking spaces.
- 3.43. The resulting range of car parking for the 940 residential dwellings provided within Zone 1 (excluding Zone 1A) is between 507 and 776 car parking spaces, which equates to a ratio of 0.54-0.83 car parking spaces per dwelling.
- 3.44. It is considered that the residential parking spaces will not be allocated to specific units, but rather leased to prospective residents. This is to ensure future flexibility in a potential future scenario where the approach to individual car ownership has shifted.
- 3.45. Parking permission will be provided on a first come, first served basis, with a maximum of one vehicle per household in line with the zonal requirements. Once the level of parking has met the provision available within the zone, no additional permission will be granted, until provision becomes available. Should demand remain low within the zone, residential parking will be converted to visitor or car club parking where applicable.
- 3.46. In order to ensure the Site is capable of meeting the demands of future occupants, due to the forthcoming government ban on all petrol/diesel car sales by 2040, recently advanced to 2035, EV parking and charging infrastructure will be provided to further promote sustainable modes of transport.

Disabled Parking Bays

3.47. Disabled car parking will be provided in accordance with the Thurrock Parking Standards and Good Practice (March 2012) guidance, as follows:

"200 vehicle bays or less = 3 bays or 6% of total capacity whichever is greater, over 200 vehicle bays = 4 bays plus 4% of total capacity"

3.48. The residential disabled parking bays will be allocated and provided to blue badge holders upon completion of the permit application and upon appropriate evidence of blue badge status being provided.

Motorcycle and Powered Two-Wheeler Parking

3.49. Motorcycle and powered two-wheeler parking will be provided in accordance with the Thurrock Parking Standards and Good Practice (March 2012) guidance, as follows:

"1 space plus 1 per 20 car parking spaces (for 1st 100 car spaces) then 1 space per 30 car spaces"

3.50. Motorcycle parking will be distributed evenly throughout the Zone and monitored to ensure the provision is sufficient for the demand, and will be relocated, increased or decreased where necessary.



4. CAR PARKING MANAGEMENT

Proposed Car Parking Management

- 4.1. This will be managed by the managing agent who will be responsible for the overall running and implementation of the Car Park Management Plan (CPMP). The managing agent details are subject to separate appointment and will be linked to the long-term land stewardship arrangement.
- 4.2. The managing agent will be responsible for the following:
 - Regular liaison with Thurrock Council and relevant parties or individuals;
 - Implementation of the CPMP.
- 4.3. Access to the off-street parking areas will be controlled via an access gate / shutter, with access restricted to those residents through the use of either fob access (RFID or equivalent, allowing out of hours access) and door access, subject to final design and specification.

Proposed Car Parking Restrictions

- 4.4. Parking will be monitored by one of two methods, to be determined prior to first occupation, following appointment of a managing agent and to be agreed upon by Thurrock Council, as follows:
 - On-site surveillance; to be undertaken by the managing agent through regular walking beats.
 - Automatic Number Plate Recognition (ANPR), with residents, staff and employees to register upon first occupation and employment.
- 4.5. It is anticipated that all deliveries will be subject to a set time limit e.g. maximum of 1 hour, unless pre-registered or registered for longer term on-site dwell times. This is to ensure deliveries can be undertaken easily and without penalty to account for the lower levels of car use and car ownership of residents within the site.
- 4.6. It is also anticipated that visitor parking will be subject to a set time limit unless pre-booked. Additional visitor car parking will be provided within the Town Centre for longer term visitors to the Zone, with parking charges in place to regulate use.
- 4.7. It is acknowledged that private car park management companies are often viewed in a negative light, as such it is proposed that any Parking Charge Notice (PCN) income will be split between the administrative costs of implementing the car parking enforcement and an estate fund to be reinvested into the development.
- 4.8. Motorcycles and powered two-wheelers will not be subject to permits or parking charges.

Parking Charge Notice Enforcement

- 4.9. It is anticipated that the PCN enforcement process, to be confirmed upon appointment of parking management, is to include the following:
 - PCN Issue this can be issued at the scene, being fixed to the vehicle or by post e.g. if parking enforcement is undertaken by ANPR.
 - Notice to Owner (at Scene) if PCN served at the scene, payment details are provided on the PCN. If paid within 14 days, the cost of the PCN would be reduced. If PCN not paid within 28 days, then the enforcing body reserve right to issue notice to the owner.
 - Notice to Owner (Post) if by post, PCN details are provided on the PCN. If payment received



within first 14 days, the PCN cost is reduced. If PCN not paid within 28 days, then the enforcing body reserve right to issue notice to the owner.

- Representations representations to the enforcing body can be made no later than 28 days from the notice being served to the enforcing body, setting out the grounds as to why it is thought the PCN should not be paid. Representations can either be Accepted or Rejected (and consequently Appealed).
- Charge Certificate if payment is not received or representations (Rejection/Appeal) are not made or are rejected within the 28-day period, the enforcing body can increase the charge, issuing a Charge Certificate.
- Registration of Debt and Order for Recovery if after 14 days of the Charge Certificate being issued, the PCN is not paid, the enforcing body may register it as a debt at the Traffic Enforcement Centre, which can then be recovered through the County Court. This can then only be challenged, should an appropriate Witness Statement be provided.
- 4.10. Should any circumstances arise where a vehicle becomes unregistered or is left/abandoned on-site for an extended period of time, the enforcing body reserves the right to remove the vehicle from the premises.
- 4.11. Appropriate signage will be displayed upon entry, exit and throughout the Zone to warn potential offenders of the consequences of parking without valid permission or parking ticket depending on the enforcement method.

Permit Process and Allocation

- 4.12. A site-wide permit system will aid in restricting unauthorised use of the car parking facilities. Residents will complete a permit application form, including details of any blue badge permits and vehicle identification details (number plate details for ANPR if used).
- 4.13. Residents who are blue badge holders will be eligible for prioritised on-site car parking.
- 4.14. Residents will not be eligible to apply for other on-street CPZ permits that may come forward in this or the surrounding zones.
- 4.15. Residents may not sub-let, lease or rent out car parking spaces and the spaces will remain in use for the residents only. Any issued permits will be reviewed on an annual basis by the on-site management company.
- 4.16. Permits (including blue badge evidence) will need to be displayed on the windscreen at all times if non-ANPR method of control is used.

Vehicles with SORN Notices

4.17. Residents that display a SORN notice will not automatically be given exemption from the parking controls. The resident in question will need to provide detailed information regarding the reason for SORN notice in order to obtain a one month's exemption. Extensions beyond that period need to be applied for in writing and approved by the managing agent.



CYCLE PARKING 5.

5.1. The wider aspiration for the site is to encourage sustainable travel uptake and align itself with future trends in the way people travel and to effectively promote and encourage cycling as one of the main forms of travel (in addition to walking).

Thurrock Cycle Parking Standards

5.2. The Thurrock Parking Standards and Good Practice (March 2012) document provides details of the minimum cycle parking standards for all developments within the Thurrock area. The minimum cycle parking standards for all proposed site uses are detailed in Table 9 below.

Land Use	Cycle Parking Ratio						
Retail – Food and non-food	1 space per 400m ² for staff and 1 space per 400m ² for customers						
Restaurants and Cafés	1 space per 100m ² for staff and 1 space per 100m ² for customers						
Business, Financial & Professional services	1 space per 100m ² for staff and 1 space per 200m ² for visitors						
Residential (all dwellings)	1 secure and covered space per dwelling (to be provided in garage space where available)						
Residential visitor and unallocated	1 secure and covered space per dwelling in a communal area						

Cycle Parking Standards (minimum) Table 9:

Residential Cycle Parking

- 5.3. In line with the above standards, and specified within Condition 13, all residential dwellings will benefit from the provision of a minimum of 1 cycle parking space per dwelling. Where available, cycle parking will be provided within garage spaces and on-plot for houses.
- Where no on-plot space is available for cycle parking, secure, lit communal cycle parking facilities 5.4. will be provided in accessible locations subject to high levels of natural surveillance.
- 5.5. Communal residential cycle parking will be secured via the use of key fobs or access codes that prevent unauthorised access. Where possible, communal residential cycle parking will be provided internally, close to residential access points or easily accessible by dedicated ramps, lifts and access routes.
- 5.6. Visitor cycle parking associated with the residential dwellings will remain separate from the residents' provision to maintain security, located close to relevant access points.
- Appropriate provision will be made for accessible bicycles and electric, with wider cycle parking 5.7. facilities provided for accessibility and cargo bicycles and electric bicycle charging points to be provided.

Non-Residential Cycle Parking

5.8. As per the Thurrock Cycle Parking minimum standards, all non-residential uses will provide cycle parking in excess of the standards identified in Table 9 above.

> Zone 1 Car Parking Strategy (Condition I1) & Cycle Parking Strategy (Condition I3) Project Number: WIE13745 Document Reference: WIE13745.103.R.8.5.3.CPS

24



- 5.9. Where possible, staff cycle parking will be provided within the non-residential uses, albeit segregated in line with Secure by Design principles. Where multiple non-residential occupiers are present within one building, shared staff cycle parking facilities will be provided which will be subject to security measures (e.g. key fob/access code entry).
- 5.10. All staff and employee cycle parking will be provided in accessible locations, with appropriate access routes, ramps and dedicated cycle lifts provided.
- 5.11. Visitor and customer cycle parking will be located in accessible external locations, although covered from inclement weather conditions and in areas with good levels of natural surveillance. It is proposed that communal cycle parking facilities will be located in the proposed Town Centre area to serve the combined non-residential uses within this area.
- 5.12. Appropriate provision will be made for accessible bicycles and electric, with wider cycle parking facilities provided for accessibility and cargo bicycles and electric bicycle charging points to be provided

Proposed Cycle Parking Management

- 5.13. Communal cycle parking for both residential and non-residential uses will not be allocated, with cycle parking access (key fob/access code) provided upon occupation, with additional provision supplied upon request, with proof of residence or employment provided.
- 5.14. The cycle parking provision will be monitored on a Zonal basis at regular intervals, with additional parking spaces and facilities to be provided if required.



6. CONCLUSIONS

Overview

- 6.1. Waterman Infrastructure & Environment Limited (Waterman) has been instructed by Purfleet Centre Regeneration Limited (PCRL, the Applicant) to provide a site wide car parking management strategy for the redevelopment of land located north of the River Thames and south of the Channel Tunnel Rail Link in Purfleet-on-Thames, Essex.
- 6.2. The proposed **maximum** car parking ratio across the Site for the Proposed Development, with a potential variation to the following on a zonal basis, is as follows:
 - Studio/1 bedroom flats and apartments 0.5 spaces per dwelling;
 - 2+ bedroom flats and apartments 0.8 spaces per dwelling;
 - 2+ bedroom houses 1.25 spaces per dwelling.
- 6.3. Given the proposed improvements to accessibility and taking into account the existing levels of car ownership within the area, it is considered that a lower car parking ratio than that specified within the Thurrock Parking Standards and Good Practice (March 2012) document is appropriate for the Site, with the improvements to sustainability and access to public transport modes allowing for a relaxation of the parking requirements.
- 6.4. Taking into account the high levels of accessibility within Zone 1 of the Proposed Development, owing to the Town Centre provision, train station and primary school, the proposed car parking ratio is as follows:
 - PRS Studio flats and apartments car-free;
 - PRS 1 bedroom flats and apartments car-free;
 - PRS 2+ bedroom flats and apartments 0.5 spaces per dwelling;
 - Market Housing Studio flats and apartments car-free;
 - Market Housing 1 bedroom flats and apartments 0.5 spaces per dwelling;
 - Market Housing 2+ bedroom flats and apartments 0.5 0.8 spaces per dwelling;
 - Market Housing 2+ bedroom houses 1.25 spaces per dwelling.
- 6.5. The resulting range of car parking for the 940 residential dwellings provided within Zone 1 (excluding Zone 1A) is between 507 and 776 car parking spaces, which equates to a ratio of 0.54-0.83 car parking spaces per dwelling, based on the proposed Zone 1 car parking ratio.
- 6.6. The proposed car parking ratios reflect the move away from the existing suburban land use and density towards a more urban development in line with the Purfleet Centre Regeneration aspirations and Thurrock's growth agenda.
- 6.7. Cycle parking will be provided at a level in excess of the minimum Thurrock Parking Standards and Good Practice guidance. Levels of parking use will be monitored and increased when required.
- 6.8. Cycle parking will be provided in secure, covered facilities, when not provided in garage spaces or on-plot and will be located in areas with high levels of natural surveillance. Resident and staff cycle parking will be kept separate from visitor and customer cycle parking provision to maintain security.



APPENDICES



A. Space Syntax Walkability Index & Location Efficiency Analysis



Purfleet Centre Regeneration Urban Catalyst

Walkability Index & Location Efficiency analysis

Draft 01

February 2021

Space Syntax

Space Syntax

1 St John's Lane London EC1M 4BL United Kingdom

+44 20 7400 1320

london@spacesyntax.com www.spacesyntax.com

TEAM

Tim Stonor

t.stonor@spacesyntax.com

Oscar McDonald

o.mcdonald@spacesyntax.com

Ioanna Kolovou

i.kolovou@spacesyntax.com

DOCUMENT REFERENCE

P:\2641C_Purfleet_Centre_Regeneration\2641C_Outputs\2641C_Purfleet_Centre_Re generation_Walkability_analysis.pptx

Space Syntax is a registered trademark of Space Syntax Limited. All rights reserved.

Space Syntax Limited © 2021 Purfleet Centre Regeneration Urban Catalyst

Disclaimer

The scope of this Report, and all Services performed in connection with it, are limited to the Project as disclosed to us and defined in the Proposal. Any models created, and any evaluations and/or recommendations made by Space Syntax Limited in connection with the Project are specifically designed for the parameters of the Project and may only be used in the context of the Project. Space Syntax Limited excludes all liability for any use made by the Client or by its customers of any Space Syntax Deliverables or Services in any other context including in respect of any changes subsequently made to the parameters of the Project.

Executive Summary

Walkability Index analysis

Space Syntax has undertaken 'Walkability Index' analysis to evaluate "outflow" movement demand from the development into the wider area. The results of this work have informed the overall Transport Assessment, providing evidence for the Sustainable Urban Mobility strategy by demonstrating how the designs release pressure on a) the wider road network and b) parking capacity on site by encouraging local trip containment.

The factors that comprise the Walkability Index are:

Public Transport Accessibility

The location of bus and train stops within a short walk from homes and other local buildings.

Land Use Mix

The number of different 'everyday' land uses, including shops, schools and offices within a short walk from homes and other local buildings.

Spatial Layout Attraction

The connectedness of the street and foot/cyclepath network, allowing effective movement across the local area.

Local trip containment

'Walkability Index' analysis has evaluated the potential of the development to contain local trips by generating local walking and, as a consequence, reducing levels of car-dependence and parking.

Location Efficiency analysis

Walkability Index scores have been used to evaluate the 'Location Efficiency' of a) the existing site, b) the proposed development and c) a set of case study locations.

Location Efficiency is a measure of the *balance* between i) the density of existing or proposed development and ii) the Walkability Index of the area in which that development is located.

A Density Score is calculated based on the quantum of existing/proposed floor area per hectare. This is then compared with the Walkability Index and the difference is calculated as a percentage of the sum of the two scores, then subtracted from 100% to produce a Location Efficiency score.

The difference between the Density Score and the Walkability Index of an area is a measure of 'Location Efficiency'. The higher the Location Efficiency score, the better the balance between the quantum of development and the amount of 'walkable infrastructure' to support that development. An area with a higher Location Efficiency can be considered to be more likely to generate a higher level of local trip containment and, as a consequence, to be less car-dependent.

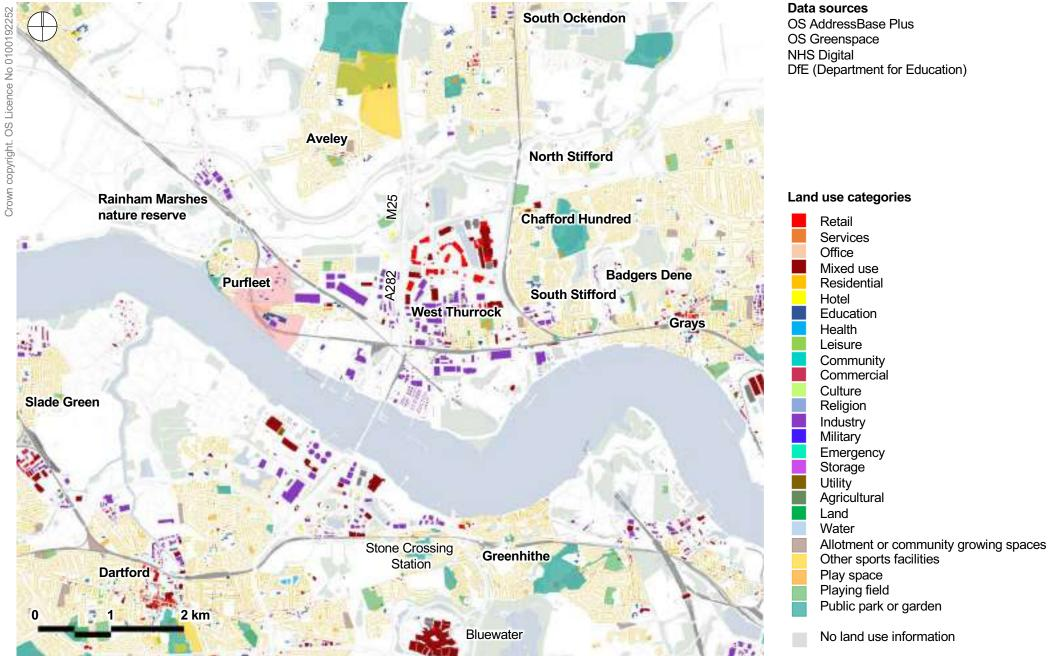
Influence on the urban planning & design of the development

Overall, the Walkability Index analysis has informed the Urban Design strategy, providing evidence to demonstrate how the designs support a 'slow speed, active mobility' urban design approach that, with wide footways, narrow roadways, tight turning radii, minimal road markings, will encourage residents of - and visitors to - the development to move around by walking and cycling.

Walkability Index analysis

The following maps present the Land Use Mix & Public Transport Accessibility data used in creating the Walkability Index analysis

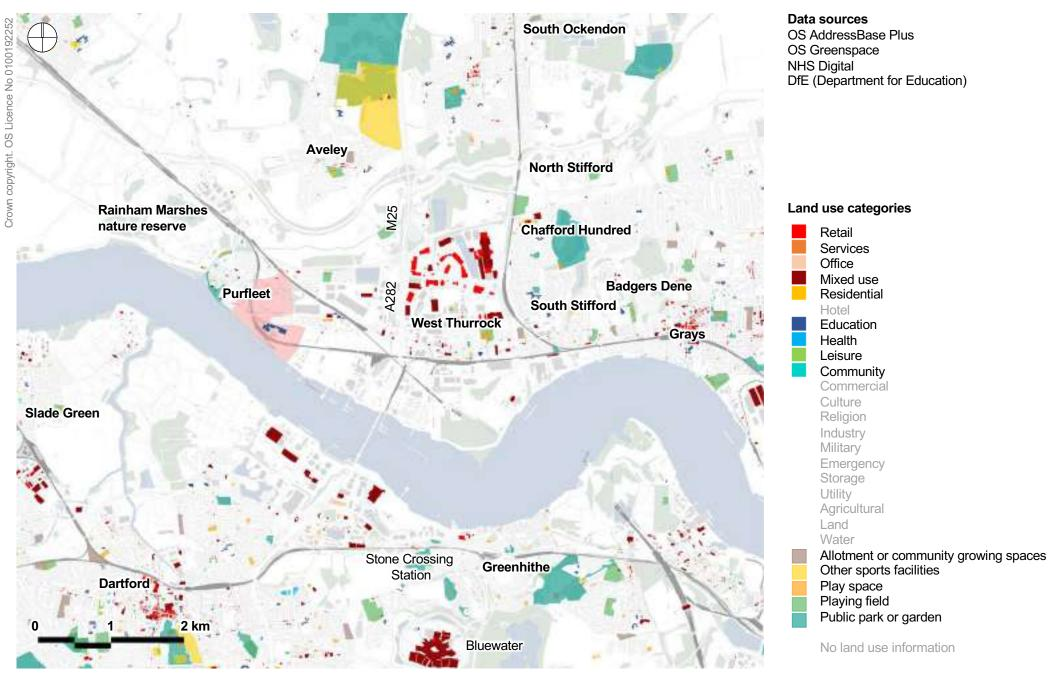
Land Use Mix All land uses Wider area



Walkability Index & Location Efficiency analysis Draft 01

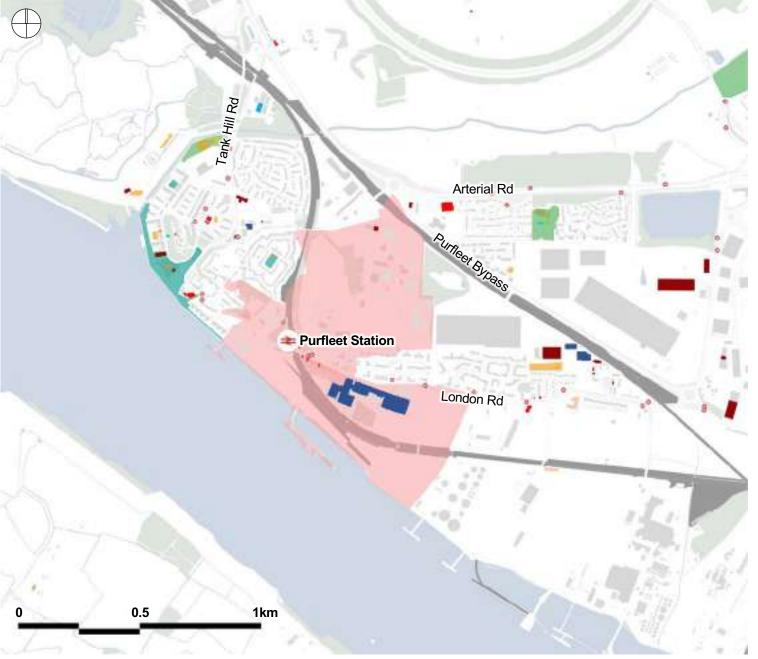
Space Syntax Limited © 2021 Purfleet Centre Regeneration Urban Catalyst

Land Use Mix Land uses included in the Walkability Index analysis Wider area



Space Syntax Limited © 2021 Purfleet Centre Regeneration Urban Catalyst

Land Use Mix Land uses included in the Walkability Index analysis Site & surroundings



Community Commercial Culture Religion Industry Military Emergency Storage Utility Agricultural Land Water Allotment or community growing spaces Other sports facilities Play space Playing field Public park or garden No land use information

Space Syntax Limited © 2021 Purfleet Centre Regeneration Urban Catalyst

Walkability Index & Location Efficiency analysis Draft 01

Data sources

OS AddressBase Plus OS Greenspace NHS Digital

NAPTAN Database

Public transport

₹ 0 Rail station

Bus stop

Land use categories

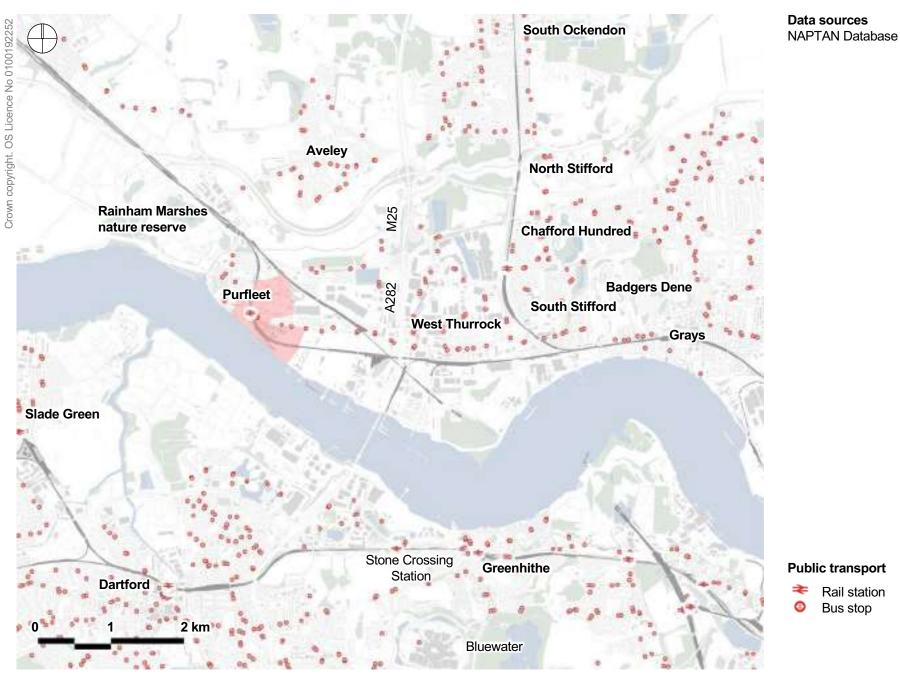
Services Office Mixed use Residential Hotel Education Health

Leisure

Retail

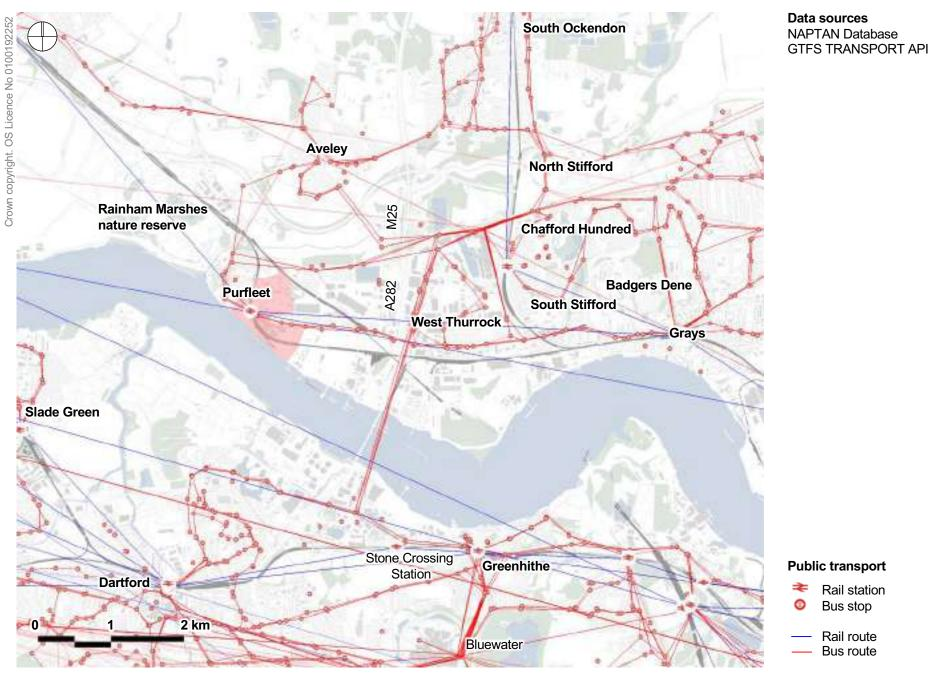
DfE (Department for Education)

Public Transport Accessibility Bus stops & rail stations Wider area



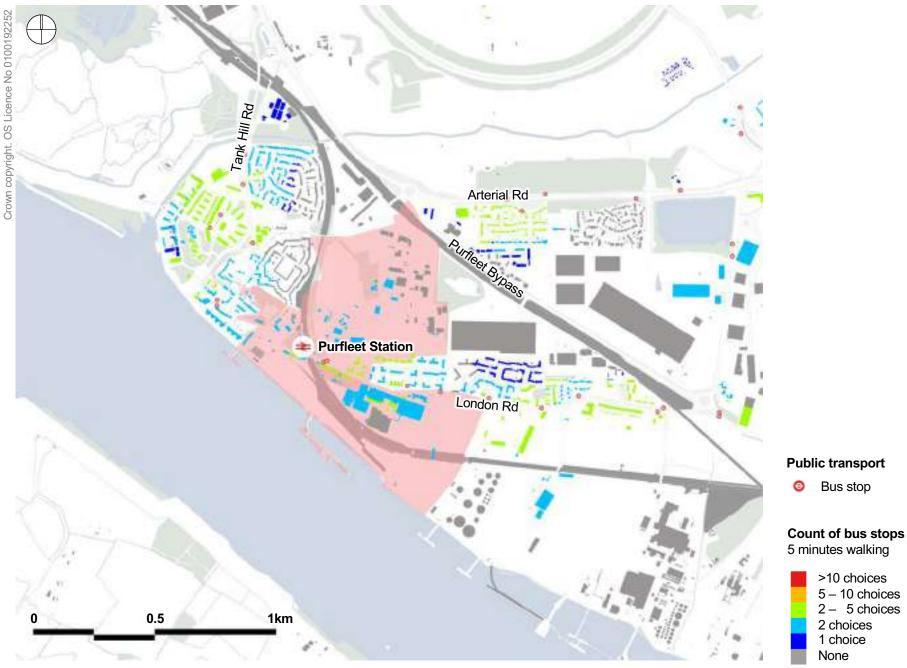
Space Syntax Limited © 2021 Purfleet Centre Regeneration Urban Catalyst

Public Transport Accessibility Bus & rail routes Wider area



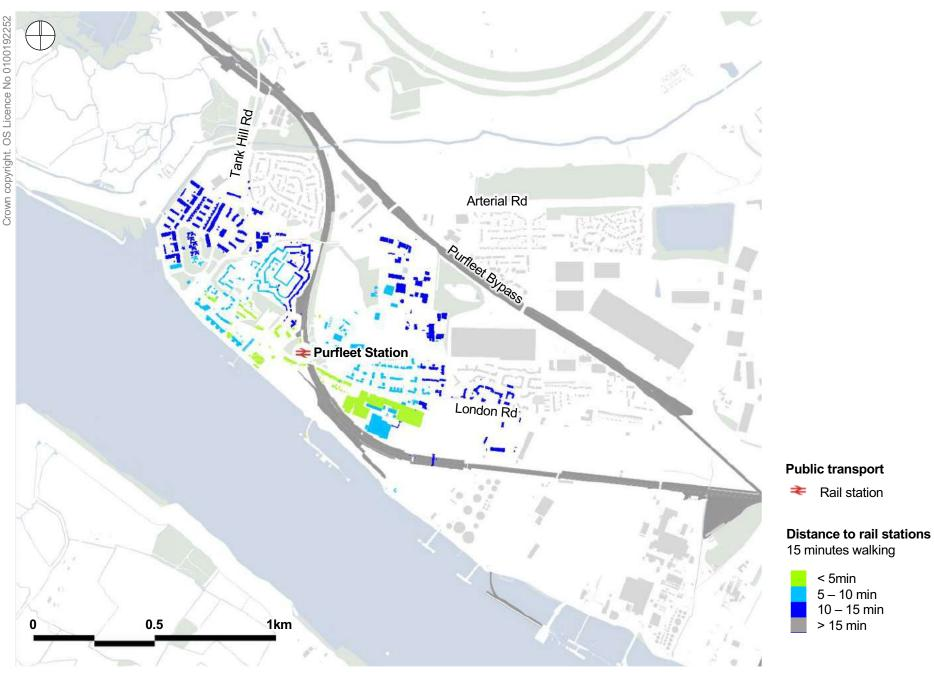
Space Syntax Limited © 2021 Purfleet Centre Regeneration Urban Catalyst

Public Transport Accessibility Bus stop accessibility Site & surroundings



Space Syntax Limited © 2021 Purfleet Centre Regeneration Urban Catalyst

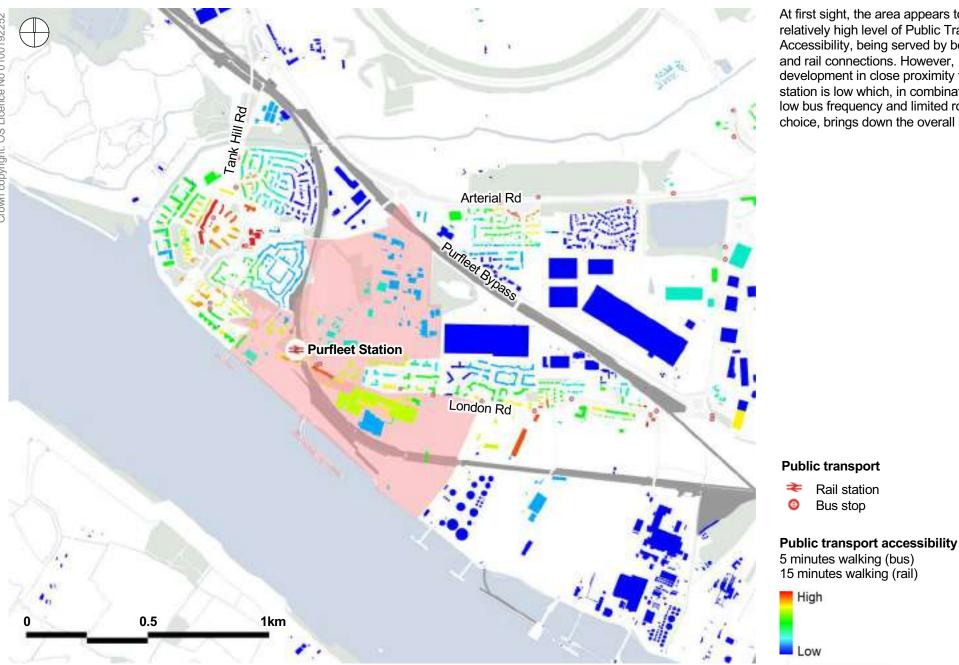
Public Transport Accessibility Train station accessibility Site & surroundings



Space Syntax Limited © 2021 Purfleet Centre Regeneration Urban Catalyst

Public Transport Accessibility Bus & train accessibility Site & surroundings

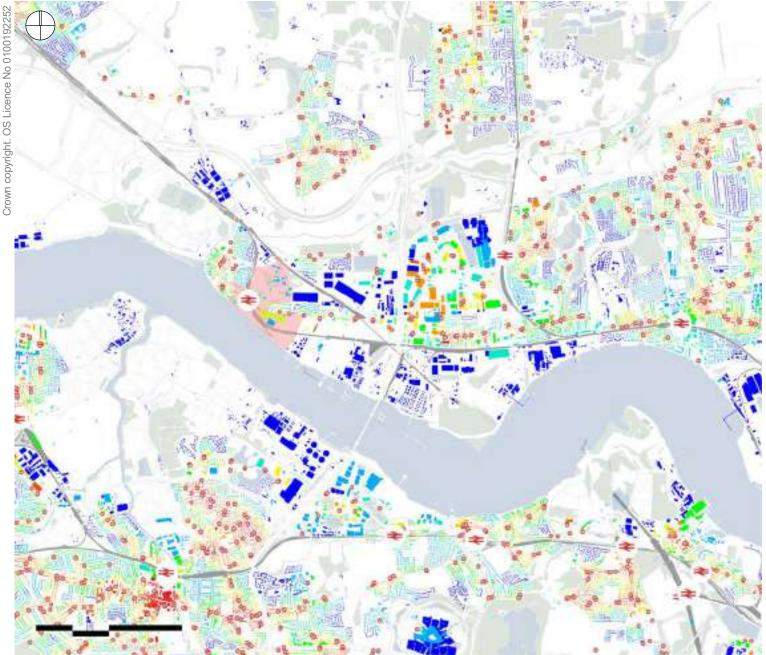
Crown copyright. OS Licence No 0100192252



At first sight, the area appears to have a relatively high level of Public Transport Accessibility, being served by both bus and rail connections. However, development in close proximity to the station is low which, in combination with low bus frequency and limited route choice, brings down the overall score.

Space Syntax Limited © 2021 **Purfleet Centre Regeneration Urban Catalyst**

Public Transport Accessibility Bus & train accessibility Wider area



Space Syntax Limited © 2021 Purfleet Centre Regeneration Urban Catalyst Public transport

₹ 0

High

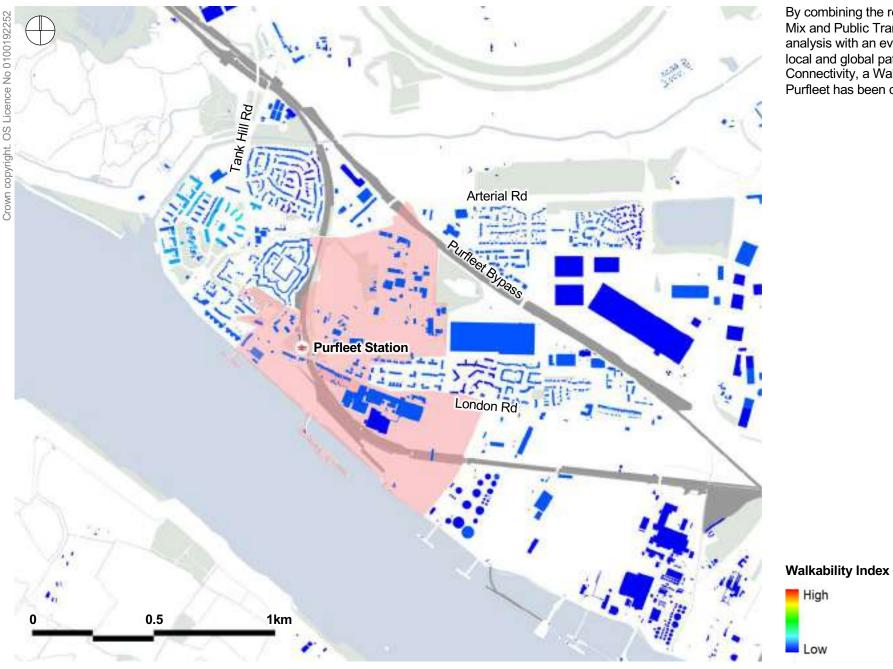
Rail station

5 minutes walking (bus) 15 minutes walking (rail)

Public transport accessibility

Bus stop

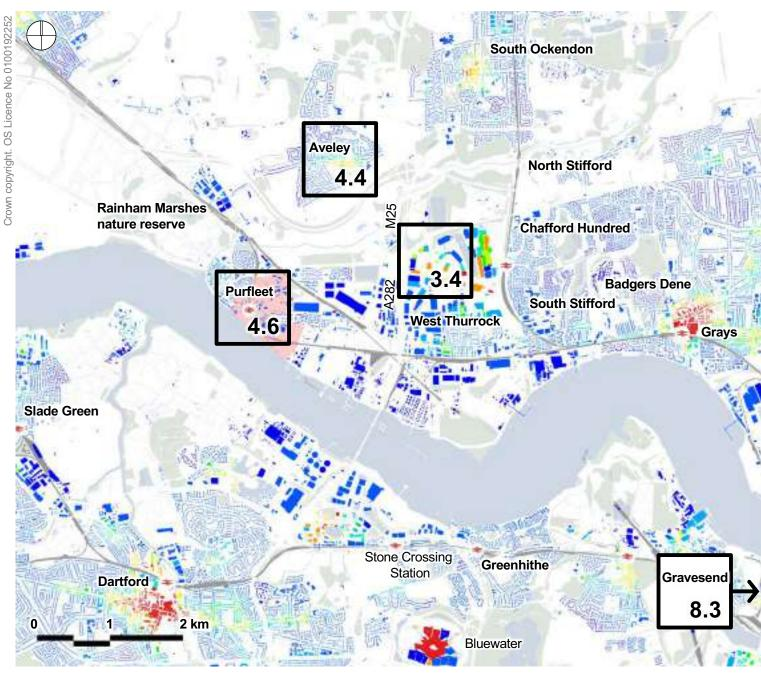
Walkability Index Site & surroundings



By combining the results of the Land Use Mix and Public Transport Accessibility analysis with an evaluation of the area's local and global patterns of Spatial Connectivity, a Walkability Index for Purfleet has been calculated.

Space Syntax Limited © 2021 Purfleet Centre Regeneration Urban Catalyst

Walkability Index analysis Wider area



For the purposes of this study, Purfleet plus three case study areas have been selected. A Walkability Index has been calculated for each, based on an assessment of Land Use Mix, Public Transport Accessibility and Spatial Connectivity within a 1km by 1km area

The aim in doing so has been first, to identify areas with similar, lower and higher Walkability Index scores to Purfleet and then second, to examine the relationship between these scores and the density of development within each case study – the 'Density Score'.

The difference between the Density Score and the Walkability Index of an area is a measure of 'Location Efficiency'. The higher the Location Efficiency score, the better the balance between the quantum of development and the amount of 'walkable infrastructure' to support that development.

An area with a higher Location Efficiency can be considered to be more likely to generate a higher level of local trip containment and, as a consequence, to be less car-dependent.

The Location Efficiency of each of the case studies is considered in the following part of this report.

Walkability Index High Low

Space Syntax Limited © 2021 Purfleet Centre Regeneration Urban Catalyst

Location Efficiency analysis

Location Efficiency Aveley




56% Imbalanced with high potential for further development

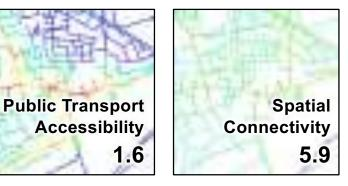
Aveley is an established local centre scoring highly on Land Use Mix and Spatial Connectivity (both global and local). While bus services are reasonable there is no access to rail, which may lead to greater use of private vehicles. Overall, this creates a middle-order Walkability Index which, when compared with the low Density Score, creates a high potential for further, walkable development.

Density Score 1.7





Walkability Index 4.4



 Δ


Location Efficiency West Thurrock



71% Imbalanced with potential for walkable infrastructure

West Thurrock has a high Density Score and low Walkability Index, scoring lowest for Public Transport Accessibility and Land Use Mix. This creates the potential for the development of walkable infrastructure. In the absence of this infrastructure, the area is highly cardependent.

Density Score 6.2





Walkability Index 3.4





Public Transport

Accessibility

1.0

Location Efficiency Gravesend




89% Balanced with potential for further development

Gravesend demonstrates many of the spatial qualities of a successful centre; having high Land Use Mix, Public Transport Accessibility and Spatial Connectivity. The relatively lower density suggests that the centre could support higher density as long as this does not negatively impact its current characteristics. It is also likely to be able to support further regeneration.

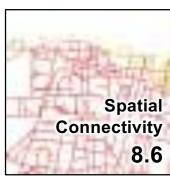
Walkability Index 8.3

Density Score 6.6





Public Transport Accessibility 6.9





Location Efficiency Purfleet existing




49% Imbalanced with high potential for further development


Purfleet currently has a middle-order Walkability Index score. In combination with a low Density Score, this result suggests that significant development could be supported while maintaining strong walkability.

Density Score 1.5





Walkability Index 4.6





Accessibility

3.8

Development assessment

Location Efficiency Purfleet Phase 1



80%

Balanced with potential for further development

Land Use Mix and Public Transport Accessibility improve significantly from the existing condition, while local Spatial Connectivity also improves.

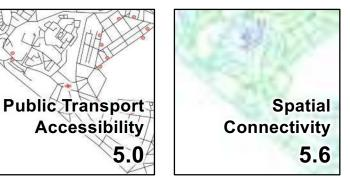
These characteristics produce a higher Walkability Index than existing and are likely to encourage trips to be conducted within the development using active modes. This in turn is likely to reduce cardependence and demand for parking.

Density Score 4.1





Walkability Index 6.2

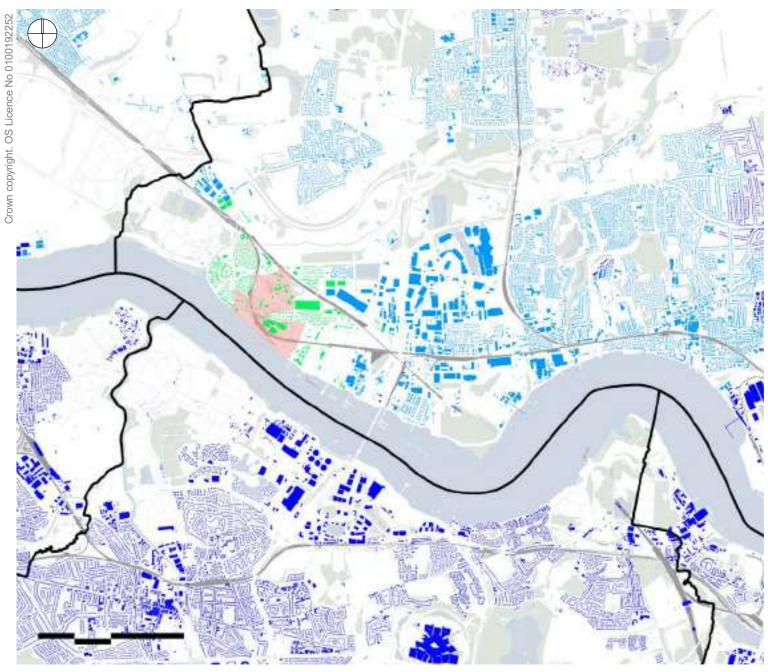




Appendix Catchment analysis

Walkability Index & Location Efficiency analysis Draft 01

Catchment analysis Wider area



Walking

The catchment analysis shows the whole of Purfleet to be accessible on foot for people living within the development. This suggests significant potential to reduce outflow private vehicle trips when coupled with a high level of Land Use Mix within the development.

Cycling

Much of the borough is currently accessible within a 30-minute cycle journey, demonstrating the significant potential for an increase in cycling to and from the site and, as a result, reduce car trips. This is particularly important when combined with local planning and design measures to promote cycling within the development.

The location and quality of cycle infrastructure has not yet been factored into the calculation of Location Efficiency but it is worth noting that, alongside Walkability, *Cyclability* is a factor that has the potential to be enhanced across the Borough..

Public transport

Rail stationBus stop

Catchment analysis

30 minute journey time

car cycle walk

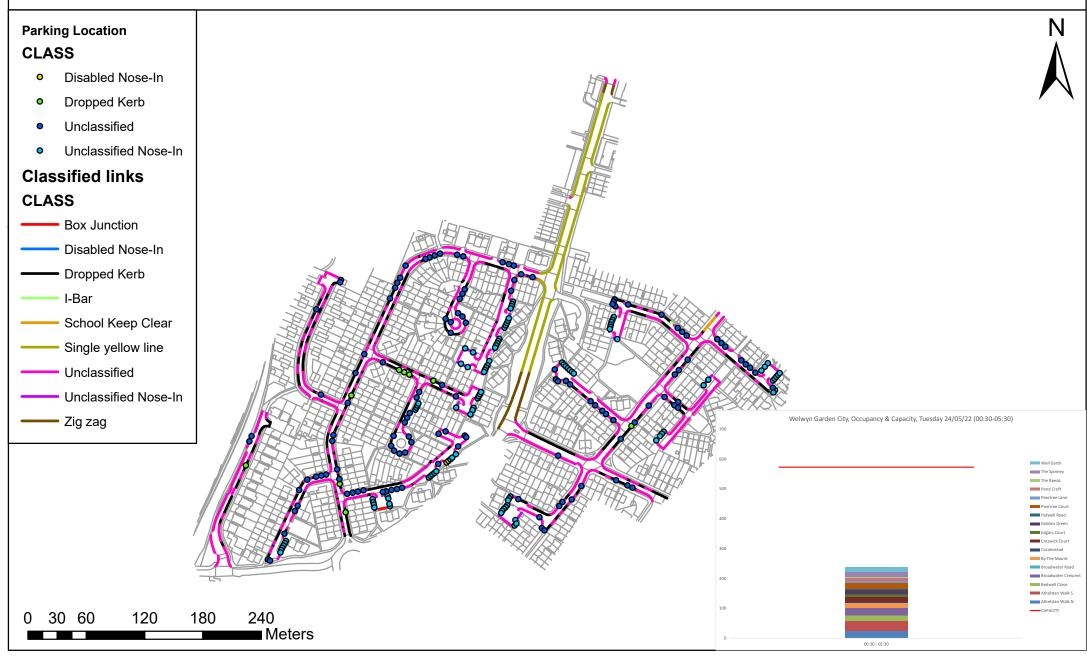
Space Syntax Limited © 2021 Purfleet Centre Regeneration Urban Catalyst

UK and Ireland Office Locations



APPENDIX B Parking Beat Surveys

Welwyn Garden City - Tuesday 24th May 2022 (00:30 - 05:30) Occupation & Capacity

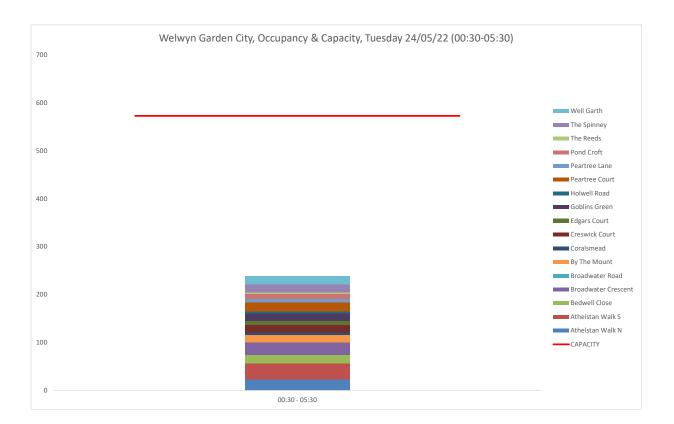




Streetwise Services Ltd <u>www.streetwiseservices.com</u> Tel: 01133 222 602 Email: <u>england@streetwiseservices.com</u>



Vehicle Occupancy b	oy Link
TIME PERIOD	
LINK	00:30 - 05:30
Athelstan Walk N	25
Athelstan Walk S	33
Bedwell Close	18
Broadwater Crescent	26
Broadwater Road	0
By The Mount	16
Coralsmead	4
Creswick Court	16
Edgars Court	9
Goblins Green	15
Holwell Road	4
Peartree Court	19
Peartree Lane	7
Pond Croft	10
The Reeds	3
The Spinney	17
Well Garth	16
OCCUPANCY	238
CAPACITY	573





OBJECTID	TOWN	LINK	CLASS	CAPACITY (Spaces)	NOTES	RESTRICTIONS	LENGTH (M)
3793	Welwyn Garden City	Broadwater Road	Zig zag	0			10.230204
	Welwyn Garden City	Broadwater Road	Single yellow line	24	CALCULATED		122.234986
	Welwyn Garden City	Broadwater Road		0			53.658003
-			Zig zag				
3797	Welwyn Garden City	Broadwater Road	Single yellow line	15	CALCULATED		78.443792
3798	Welwyn Garden City	Broadwater Road	Zig zag	0			63.982185
	Welwyn Garden City	Holwell Road	Dropped Kerb	0			16.170148
-							
	Welwyn Garden City	Holwell Road	Dropped Kerb	0			6.911916
3801	Welwyn Garden City	Holwell Road	Dropped Kerb	0			6.987792
3802	Welwyn Garden City	Holwell Road	Dropped Kerb	0			6.859312
	Welwyn Garden City	Holwell Road	Dropped Kerb	0			11.418308
3804	Welwyn Garden City	Holwell Road	Dropped Kerb	0			7.140567
3805	Welwyn Garden City	Holwell Road	Dropped Kerb	0			5.678232
3806	Welwyn Garden City	Holwell Road	Dropped Kerb	0			8.664515
	Welwyn Garden City	Holwell Road	Dropped Kerb	0			4.834238
3808	Welwyn Garden City	Holwell Road	Dropped Kerb	0			9.392665
3809	Welwyn Garden City	Holwell Road	Dropped Kerb	0			5.08548
3810	Welwyn Garden City	Holwell Road	Dropped Kerb	0			8.989409
				0			
	Welwyn Garden City	Peartree Court	Dropped Kerb				8.510189
3812	Welwyn Garden City	Peartree Court	Dropped Kerb	0			8.95054
3813	Welwyn Garden City	Peartree Court	Dropped Kerb	0			8.138992
	Welwyn Garden City	Peartree Court	Dropped Kerb	0			7.435209
3815	Welwyn Garden City	Peartree Court	Unclassified Nose-In	2			7.316078
	Welwyn Garden City	Peartree Court	Dropped Kerb	0			7.335265
3817	Welwyn Garden City	Peartree Court	Dropped Kerb	0			9.991922
	Welwyn Garden City	Peartree Court	Dropped Kerb	0			6.394813
	Welwyn Garden City	Peartree Court	Dropped Kerb	0			5.182024
	Welwyn Garden City	Peartree Court	Dropped Kerb	0			7.928653
	Welwyn Garden City	Peartree Lane	Dropped Kerb	0			9.871486
	Welwyn Garden City		Dropped Kerb	0			6.959352
		Peartree Lane					
	Welwyn Garden City	Peartree Lane	Dropped Kerb	0			5.373481
3824	Welwyn Garden City	The Spinney	Dropped Kerb	0			4.018085
-	Welwyn Garden City	The Spinney	Dropped Kerb	0			8.236419
				0			8.054606
	Welwyn Garden City	The Spinney	Dropped Kerb				
	Welwyn Garden City	The Spinney	Unclassified Nose-In	7			19.568655
3828	Welwyn Garden City	Peartree Court	Unclassified Nose-In	6	i li		16.757461
	Welwyn Garden City	Peartree Court	Unclassified Nose-In	4			11.412625
	Welwyn Garden City	Peartree Lane	Dropped Kerb	0			7.416321
3831	Welwyn Garden City	Peartree Lane	Dropped Kerb	0			8.78658
3832	Welwyn Garden City	Peartree Lane	Dropped Kerb	0			3.707029
3833		Peartree Lane	Dropped Kerb	0			4.776273
	, , ,						
3834	Welwyn Garden City	Peartree Lane	School Keep Clear	0			19.67813
3835	Welwyn Garden City	Well Garth	Dropped Kerb	0			4.126897
3836	Welwyn Garden City	Well Garth	Dropped Kerb	0			9.090331
				0			
	Welwyn Garden City	Well Garth	Dropped Kerb				10.145155
3838	Welwyn Garden City	Well Garth	Dropped Kerb	0			8.243359
3839	Welwyn Garden City	Well Garth	Unclassified Nose-In	7	,		17.509713
3840		Well Garth	Unclassified Nose-In	2			5.407864
	, ,						
3841	, ,	Well Garth	Dropped Kerb	0			8.108957
3842	Welwyn Garden City	Well Garth	Dropped Kerb	0			8.632424
3843	Welwyn Garden City	Well Garth	Dropped Kerb	0			7.662436
	Welwyn Garden City	Well Garth	Dropped Kerb	0			8.006444
	Welwyn Garden City	Well Garth	Dropped Kerb	0			9.564966
3846	Welwyn Garden City	Well Garth	I-Bar	0			4.627034
3847	Welwyn Garden City	Bedwell Close	Unclassified Nose-In	4			12.1918
		Bedwell Close					
	Welwyn Garden City		Unclassified Nose-In	4			11.985407
	Welwyn Garden City	Bedwell Close	Dropped Kerb	0			9.111549
3850	Welwyn Garden City	Bedwell Close	Dropped Kerb	0			5.132009
3851	Welwyn Garden City	Bedwell Close	Unclassified Nose-In	2			5.667892
	Welwyn Garden City	Bedwell Close	Dropped Kerb	0			9.137136
	Welwyn Garden City	Bedwell Close	Dropped Kerb	0			8.538752
3854	Welwyn Garden City	Bedwell Close	Dropped Kerb	0			15.792075
	Welwyn Garden City	Peartree Lane	Dropped Kerb	0			14.151225
	Welwyn Garden City	Peartree Lane	Dropped Kerb	0			7.443914
	, ,						
	Welwyn Garden City	Pond Croft	Dropped Kerb	0			7.399758
3858	Welwyn Garden City	Pond Croft	Dropped Kerb	0			9.258012
3859	Welwyn Garden City	Pond Croft	Unclassified Nose-In	6			15.294566
	Welwyn Garden City	Pond Croft	Unclassified Nose-In	6			15.020566
	Welwyn Garden City	Pond Croft	Dropped Kerb	0			9.839775
3863	Welwyn Garden City	Pond Croft	Dropped Kerb	0			6.486547
	Welwyn Garden City	Peartree Lane	Dropped Kerb	0			9.310145
	Welwyn Garden City	Peartree Lane	Dropped Kerb	0			5.530089
	Welwyn Garden City	Peartree Lane	Dropped Kerb	0			13.842084
3867	Welwyn Garden City	Peartree Lane	Dropped Kerb	0			6.156248
	Welwyn Garden City	Peartree Lane	Dropped Kerb	0			6.121021
	Welwyn Garden City	Broadwater Road	Single yellow line		CALCULATED		92.948626
3870	Welwyn Garden City	Broadwater Crescent	Single yellow line	2	CALCULATED		10.389685
	Welwyn Garden City	Broadwater Crescent	Dropped Kerb	0			4.65451
		Athelstan Walk N		4			
	Welwyn Garden City		Unclassified Nose-In				10.144469
3873	Welwyn Garden City	Athelstan Walk N	Unclassified Nose-In	6			17.38655
3874	Welwyn Garden City	Athelstan Walk N	Unclassified Nose-In	5			14.876575
	Welwyn Garden City	Athelstan Walk N	Unclassified Nose-In	6			16.55295
3875		Athelstan Walk N	Unclassified Nose-In	5			14.048932
3875 3876	Welwyn Garden City						13.93422
3875 3876	Welwyn Garden City Welwyn Garden City	Athelstan Walk N	Unclassified Nose-In	5			
3875 3876 3877			Unclassified Nose-In Dropped Kerb	5			4.377202
3875 3876 3877 3878	Welwyn Garden City Welwyn Garden City	Athelstan Walk N Athelstan Walk N	Dropped Kerb	0			4.377202
3875 3876 3877 3878 3878 3879	Welwyn Garden City Welwyn Garden City Welwyn Garden City	Athelstan Walk N Athelstan Walk N Athelstan Walk N	Dropped Kerb Dropped Kerb	0			4.377202 4.060607
3875 3876 3877 3878 3879 3880	Welwyn Garden City Welwyn Garden City	Athelstan Walk N Athelstan Walk N	Dropped Kerb	0			4.377202

	-				-		
	2 Welwyn Garden City	Athelstan Walk N	Dropped Kerb	0			4.978111
	3 Welwyn Garden City	Athelstan Walk N	Dropped Kerb	0			10.773579
-	4 Welwyn Garden City	Broadwater Crescent	Dropped Kerb	0			22.712657
	5 Welwyn Garden City	Edgars Court	Dropped Kerb	0			7.40543
	6 Welwyn Garden City	Edgars Court	Dropped Kerb	0			2.331805
	7 Welwyn Garden City	Edgars Court	Dropped Kerb	0			8.569271
	8 Welwyn Garden City 9 Welwyn Garden City	Edgars Court	Dropped Kerb	0			12.824082
		Edgars Court Edgars Court	Dropped Kerb	0			4.406566
	0 Welwyn Garden City		Dropped Kerb	0			4.406566
-	1 Welwyn Garden City	Edgars Court	Dropped Kerb	0			
-	2 Welwyn Garden City 3 Welwyn Garden City	Edgars Court Broadwater Crescent	Dropped Kerb	0			4.037476
-	4 Welwyn Garden City	Broadwater Crescent	Dropped Kerb Dropped Kerb	0			7.932499
	5 Welwyn Garden City	Broadwater Crescent	Dropped Kerb	0			8.871464
	6 Welwyn Garden City	Broadwater Crescent	Dropped Kerb	0			7.317037
	7 Welwyn Garden City	Broadwater Crescent	Dropped Kerb	0			9.424248
	8 Welwyn Garden City	Broadwater Crescent	Dropped Kerb	0			6.56989
	9 Welwyn Garden City	Broadwater Crescent	Dropped Kerb	0			2.836147
-	0 Welwyn Garden City	Goblins Green	Dropped Kerb	0			2.377579
	1 Welwyn Garden City	Goblins Green	Dropped Kerb	0			7.273179
	2 Welwyn Garden City	Goblins Green	Dropped Kerb	0			9.235469
	3 Welwyn Garden City	Goblins Green	Dropped Kerb	0			9.36449
	4 Welwyn Garden City	Goblins Green	Dropped Kerb	0			8.35833
	5 Welwyn Garden City	Goblins Green	Dropped Kerb	0			4.97634
	6 Welwyn Garden City	Goblins Green	Dropped Kerb	0			8.73771
	7 Welwyn Garden City	Goblins Green	Dropped Kerb	0	1		8.403449
390	8 Welwyn Garden City	Goblins Green	Dropped Kerb	0			7.703402
	9 Welwyn Garden City	Goblins Green	Unclassified Nose-In	3			9.753589
391	0 Welwyn Garden City	Goblins Green	Unclassified Nose-In	3			9.935416
391	1 Welwyn Garden City	Goblins Green	Unclassified Nose-In	2			7.13477
391	2 Welwyn Garden City	Goblins Green	Dropped Kerb	0			7.91679
391	3 Welwyn Garden City	Goblins Green	Dropped Kerb	0			5.29420
	4 Welwyn Garden City	Goblins Green	Dropped Kerb	0			9.18674
	5 Welwyn Garden City	Creswick Court	Dropped Kerb	0			3.684497
391	6 Welwyn Garden City	Creswick Court	Unclassified Nose-In	4			11.028259
-	7 Welwyn Garden City	Creswick Court	Dropped Kerb	0			7.340561
-	8 Welwyn Garden City	Creswick Court	Dropped Kerb	0			7.962213
	9 Welwyn Garden City	Creswick Court	Dropped Kerb	0			9.311942
	0 Welwyn Garden City	Creswick Court	Dropped Kerb	0			6.600761
	1 Welwyn Garden City	Creswick Court	Dropped Kerb	0			4.19293
	2 Welwyn Garden City	Creswick Court	Dropped Kerb	0			4.454193
	3 Welwyn Garden City	Creswick Court	Dropped Kerb	0			3.310589
-	4 Welwyn Garden City	Goblins Green	Dropped Kerb	0			1.785714
	5 Welwyn Garden City	Goblins Green	Dropped Kerb	0			23.923899
	6 Welwyn Garden City	Goblins Green	Dropped Kerb	0			6.619365
	7 Welwyn Garden City	Goblins Green	Dropped Kerb	0			2.565706
	8 Welwyn Garden City	Broadwater Crescent	Dropped Kerb	0			4.484096
	9 Welwyn Garden City	Broadwater Crescent	Dropped Kerb	0			7.80858
	0 Welwyn Garden City	Broadwater Crescent	Dropped Kerb	0			9.359664
393	1 Welwyn Garden City 2 Welwyn Garden City	Broadwater Crescent Broadwater Crescent	Dropped Kerb Dropped Kerb	0			5.43389
		Broadwater Crescent Broadwater Crescent		0			
	3 Welwyn Garden City 4 Welwyn Garden City	Broadwater Crescent Broadwater Crescent	Dropped Kerb Dropped Kerb	0			8.093288
	5 Welwyn Garden City	Broadwater Crescent	Dropped Kerb	0			4.719734
	6 Welwyn Garden City	Broadwater Crescent	Dropped Kerb	0			8.360258
	7 Welwyn Garden City	Broadwater Crescent	Dropped Kerb	0			6.87136
	8 Welwyn Garden City	Broadwater Crescent	Dropped Kerb	0			7.180226
	9 Welwyn Garden City	Athelstan Walk S	Dropped Kerb	0			15.964906
	0 Welwyn Garden City	Athelstan Walk S	Dropped Kerb	0			12.27200
	1 Welwyn Garden City	Athelstan Walk S	Dropped Kerb	0			9.98111
-	2 Welwyn Garden City	Athelstan Walk S	Dropped Kerb	0			2.522056
	3 Welwyn Garden City	Athelstan Walk S	Dropped Kerb	0			3.6741
	4 Welwyn Garden City	Athelstan Walk S	Dropped Kerb	0			4.107753
	5 Welwyn Garden City	Athelstan Walk S	Dropped Kerb	0			4.092289
	6 Welwyn Garden City	Athelstan Walk S	Dropped Kerb	0			6.477522
	7 Welwyn Garden City	Athelstan Walk S	Disabled Nose-In		CALCULATED		4.43187
394	8 Welwyn Garden City	Athelstan Walk S	Unclassified Nose-In	4			10.759732
394	9 Welwyn Garden City	Athelstan Walk S	Unclassified Nose-In	5			13.559984
	0 Welwyn Garden City	Athelstan Walk S	Dropped Kerb	0			4.26383
395	1 Welwyn Garden City	Athelstan Walk S	Unclassified Nose-In	5			12.62071
	2 Welwyn Garden City	Athelstan Walk S	Unclassified Nose-In	5			12.64950
	3 Welwyn Garden City	Athelstan Walk S	Box Junction	0			7.02899
	4 Welwyn Garden City	Athelstan Walk S	Dropped Kerb	0			5.59676
	5 Welwyn Garden City	Broadwater Crescent	Dropped Kerb	0			6.39733
	6 Welwyn Garden City	Broadwater Crescent	Dropped Kerb	0			11.12101
	7 Welwyn Garden City	Broadwater Crescent	Dropped Kerb	0			5.93744
	8 Welwyn Garden City	Broadwater Crescent	Dropped Kerb	0			7.31111
	9 Welwyn Garden City	Broadwater Crescent	Dropped Kerb	0			4.18718
	0 Welwyn Garden City	Broadwater Crescent	Dropped Kerb	0			3.50833
	1 Welwyn Garden City	Broadwater Crescent	Dropped Kerb	0			7.80033
	2 Welwyn Garden City	Broadwater Crescent	Dropped Kerb	0			8.11668
	3 Welwyn Garden City	Broadwater Crescent	Dropped Kerb	0			3.82939
	4 Welwyn Garden City	Broadwater Crescent	Dropped Kerb	0			4.10571
	5 Welwyn Garden City	By The Mount	Dropped Kerb	0			12.3960
	6 Welwyn Garden City	By The Mount	Dropped Kerb	0			2.61629
396		By The Mount	Unclassified Nose-In	5			14.96412
396 396	7 Welwyn Garden City			0			5.52244
396 396 396	8 Welwyn Garden City	By The Mount	Dropped Kerb	-			a = a = 1 -
396 396 396 396	8 Welwyn Garden City 9 Welwyn Garden City	By The Mount By The Mount	Dropped Kerb	0			3.58510
396 396 396 396 396 397	8 Welwyn Garden City 9 Welwyn Garden City 0 Welwyn Garden City	By The Mount By The Mount By The Mount	Dropped Kerb Dropped Kerb	0			5.09705
396 396 396 396 396 397 397	8 Welwyn Garden City 9 Welwyn Garden City 0 Welwyn Garden City 1 Welwyn Garden City	By The Mount By The Mount By The Mount By The Mount	Dropped Kerb Dropped Kerb Dropped Kerb	0			5.09705 9.46892
396 396 396 396 396 397 397 397	8 Welwyn Garden City 9 Welwyn Garden City 0 Welwyn Garden City	By The Mount By The Mount By The Mount	Dropped Kerb Dropped Kerb	0			5.09705

 3975 Welwy	yn Garden City	By The Mount	Dropped Kerb	0		7.771468
		By The Mount		0		4.898217
		Broadwater Crescent		0		6.233288
		Broadwater Crescent		0		
	, ,					5.151494
 		Broadwater Crescent		0		18.034
3980 Welwy	yn Garden City	Broadwater Crescent	Dropped Kerb	0		5.582187
3981 Welwy	yn Garden City	Broadwater Crescent	Dropped Kerb	0		9.545893
3982 Welwy	yn Garden City	Coralsmead	Dropped Kerb	0		14.647194
	yn Garden City	Coralsmead		0		9.379848
	yn Garden City	Coralsmead		0		9.185409
3985 Welwy	yn Garden City	Coralsmead	Dropped Kerb	0		9.076045
3986 Welwy	yn Garden City	Coralsmead	Dropped Kerb	0		9.546928
		Coralsmead		0		10.021985
	yn Garden City	Coralsmead		0		7.020709
 						-
		Coralsmead		0		8.330785
 3990 Welwy	yn Garden City	Coralsmead	Dropped Kerb	0		8.562527
3991 Welwy	yn Garden City	Coralsmead	Dropped Kerb	0		9.049193
	yn Garden City	Coralsmead		0		10.059589
		Coralsmead		0		4.664667
		Coralsmead		0		16.274943
3995 Welwy	yn Garden City	Coralsmead	Dropped Kerb	0		6.192819
3996 Welwy	yn Garden City	Coralsmead	Dropped Kerb	0		2.758332
3997 Welwy	yn Garden City	Coralsmead	Dropped Kerb	0		2.645633
 - /		Broadwater Crescent		0		8.606327
 		Broadwater Crescent		0		5.041459
 		Broadwater Crescent		0		11.159959
4001 Welwy	yn Garden City	Broadwater Crescent	Dropped Kerb	0		5.883559
		Broadwater Crescent		0		8.057503
		Broadwater Crescent		0		7.824096
		Broadwater Crescent		0		5.313169
		Broadwater Crescent		0		10.103173
4006 Welwy	yn Garden City	Broadwater Crescent	Dropped Kerb	0		8.420509
		Broadwater Crescent		0		7.764906
		Broadwater Crescent		0		8.970131
 		Broadwater Crescent		0		4.275764
		Broadwater Crescent	Single yellow line	2 CALCULATED	M-SAT 8AM-6PM NO LOADING M-F 8-9AM 5-6PM	11.209424
4011 Welwy	yn Garden City	Broadwater Road	Single yellow line 2	2 CALCULATED	M-SAT 8AM-6PM NO LOADING M-F 8-9AM 5-6PM	112.247802
		Broadwater Road		0		9.878711
		The Reeds	0.0	3 CALCULATED		18.581151
 						-
	, ,	The Reeds		8 CALCULATED		40.077157
 4015 Welwy	yn Garden City	The Reeds	Dropped Kerb	0		4.740451
4016 Welwy	yn Garden City	The Reeds	Dropped Kerb	0		7.042181
		The Reeds		0		7.188501
 		The Reeds		0		7.112439
				0		
		The Reeds				6.271419
		The Reeds		0		7.926841
4021 Welwy	yn Garden City	The Reeds	Dropped Kerb	0		5.893779
4022 Welwy	yn Garden City	The Reeds	Dropped Kerb	0		10.249981
		The Reeds		0		6.002298
 				0		
 		The Reeds				6.030034
 4025 Welwy						
		The Reeds		0		5.419266
4026 Welwy	yn Garden City	The Reeds		0		5.419266 5.166975
			Dropped Kerb			-
4027 Welwy	yn Garden City	The Reeds The Reeds	Dropped Kerb Dropped Kerb	0		5.166975 6.968246
4027 Welwyr 4028 Welwyr	yn Garden City yn Garden City	The Reeds The Reeds Peartree Lane	Dropped Kerb Dropped Kerb Unclassified	0 0 0		5.166975 6.968246 3.935557
 4027 Welwyr 4028 Welwyr 4029 Welwyr	yn Garden City yn Garden City yn Garden City	The Reeds The Reeds Peartree Lane Broadwater Crescent	Dropped Kerb Dropped Kerb Unclassified Unclassified	0 0 0 0 UNSUITABLE FOR PARKING		5.166975 6.968246 3.935557 14.741568
4027 Welwyr 4028 Welwyr 4029 Welwyr 4030 Welwyr	yn Garden City yn Garden City yn Garden City yn Garden City	The Reeds The Reeds Peartree Lane Broadwater Crescent Coralsmead	Dropped Kerb Dropped Kerb Unclassified Unclassified Unclassified	0 0 0 0 UNSUITABLE FOR PARKING 0 UNSUITABLE FOR PARKING		5.166975 6.968246 3.935557 14.741568 8.386107
 4027 Welwyr 4028 Welwyr 4029 Welwyr 4030 Welwyr	yn Garden City yn Garden City yn Garden City yn Garden City	The Reeds The Reeds Peartree Lane Broadwater Crescent	Dropped Kerb Dropped Kerb Unclassified Unclassified Unclassified	0 0 0 0 UNSUITABLE FOR PARKING		5.166975 6.968246 3.935557 14.741568
 4027 Welwyr 4028 Welwyr 4029 Welwyr 4030 Welwyr 4031 Welwyr	yn Garden City yn Garden City yn Garden City yn Garden City yn Garden City	The Reeds The Reeds Peartree Lane Broadwater Crescent Coralsmead	Dropped Kerb Dropped Kerb Unclassified Unclassified Unclassified Unclassified 1	0 0 0 0 UNSUITABLE FOR PARKING 0 UNSUITABLE FOR PARKING		5.166975 6.968246 3.935557 14.741568 8.386107
 4027 Welwyr 4028 Welwyr 4029 Welwyr 4030 Welwyr 4031 Welwyr 4032 Welwyr	yn Garden City yn Garden City yn Garden City yn Garden City yn Garden City yn Garden City	The Reeds The Reeds Peartree Lane Broadwater Crescent Coralsmead Holwell Road	Dropped Kerb Dropped Kerb Unclassified Unclassified Unclassified Unclassified Unclassified 1	0 0 0 0 UNSUITABLE FOR PARKING 0 UNSUITABLE FOR PARKING 5 CALCULATED		5.166975 6.968246 3.935557 14.741568 8.386107 75.644184
4027 Welwyr 4028 Welwyr 4029 Welwyr 4030 Welwyr 4031 Welwyr 4032 Welwyr 4033 Welwyr	yn Garden City yn Garden City yn Garden City yn Garden City yn Garden City yn Garden City yn Garden City	The Reeds The Reeds Peartree Lane Broadwater Crescent Coralsmead Holwell Road Broadwater Crescent Holwell Road	Dropped Kerb Dropped Kerb Unclassified Unclassified Unclassified Unclassified Unclassified Dropped Kerb Unclassified Dropped Kerb	0 0 0 0 0 UNSUITABLE FOR PARKING 0 UNSUITABLE FOR PARKING 0 UNSUITABLE FOR PARKING 0		5.166975 6.968246 3.935557 14.741568 8.386107 75.644184 28.498789 10.989074
4027 Welwyr 4028 Welwyr 4029 Welwyr 4030 Welwyr 4031 Welwyr 4032 Welwyr 4033 Welwyr 4034 Welwyr	yn Garden City yn Garden City	The Reeds The Reeds Peartree Lane Broadwater Crescent Coralsmead Holwell Road Broadwater Crescent Holwell Road Bedwell Close	Dropped Kerb Dropped Kerb Unclassified Unclassified Unclassified Unclassified Dropped Kerb Unclassified	0 0 0 0 0 UNSUITABLE FOR PARKING 0 UNSUITABLE FOR PARKING 5 CALCULATED 0 5 CALCULATED		5.166975 6.968246 3.935557 14.741568 8.386107 75.644184 28.498789 10.989074 28.408341
4027 Welwyr 4028 Welwyr 4029 Welwyr 4030 Welwyr 4031 Welwyr 4032 Welwyr 4033 Welwyr 4034 Welwyr 4035 Welwyr	yn Garden City yn Garden City	The Reeds The Reeds Peartree Lane Broadwater Crescent Coralsmead Holwell Road Broadwater Crescent Holwell Road Bedwell Close Broadwater Road	Dropped Kerb Dropped Kerb Unclassified Unclassified Unclassified Unclassified Dropped Kerb Unclassified Unclassified Unclassified Unclassified	0 0 0 0 0 0 0 0 0 0 0 0 0 0 0 0 0 0 0		5.166975 6.968246 3.935557 14.741568 8.386107 75.644184 28.498789 10.989074 28.408341 4.642512
4027 Welwyr 4028 Welwyr 4029 Welwyr 4030 Welwyr 4031 Welwyr 4032 Welwyr 4033 Welwyr 4034 Welwyr 4035 Welwyr 4037 Welwyr	yn Garden City yn Garden City	The Reeds The Reeds Peartree Lane Broadwater Crescent Coraismead Holwell Road Broadwater Crescent Holwell Road Bedwell Close Bedwell Close Edgars Court	Dropped Kerb Dropped Kerb Unclassified Unclassified Unclassified Unclassified Unclassified Dropped Kerb Unclassified Unclassified Unclassified Unclassified Unclassified Unclassified Unclassified Unclassified Unclassified	0 0 0 0 0 UNSUITABLE FOR PARKING 0 UNSUITABLE FOR PARKING 5 CALCULATED 0 5 CALCULATED 0 6 CALCULATED		5.166975 6.968246 3.935557 14.741568 8.386107 75.644184 28.498789 10.989074 28.408341 4.642512 31.332245
4027 Welwyr 4028 Welwyr 4029 Welwyr 4030 Welwyr 4031 Welwyr 4032 Welwyr 4033 Welwyr 4034 Welwyr 4035 Welwyr 4037 Welwyr	yn Garden City yn Garden City	The Reeds The Reeds Peartree Lane Broadwater Crescent Coralsmead Holwell Road Broadwater Crescent Holwell Road Bedwell Close Broadwater Road	Dropped Kerb Dropped Kerb Unclassified Unclassified Unclassified Unclassified Unclassified Dropped Kerb Unclassified Unclassified Unclassified Unclassified Unclassified Unclassified	0 0 0 0 0 0 0 0 0 0 0 0 0 0 0 0 0 0 0		5.166975 6.968246 3.935557 14.741568 8.386107 75.644184 28.498789 10.989074 28.408341 4.642512
4027 Welwyr 4028 Welwyr 4029 Welwyr 4030 Welwyr 4031 Welwyr 4032 Welwyr 4033 Welwyr 4034 Welwyr 4035 Welwyr 4037 Welwyr	yn Garden City yn Garden City	The Reeds The Reeds Peartree Lane Broadwater Crescent Coraismead Holwell Road Broadwater Crescent Holwell Road Bedwell Close Bedwell Close Edgars Court	Dropped Kerb Dropped Kerb Unclassified	0 0 0 0 0 UNSUITABLE FOR PARKING 0 UNSUITABLE FOR PARKING 5 CALCULATED 0 5 CALCULATED 0 6 CALCULATED		5.166975 6.968246 3.935557 14.741568 8.386107 75.644184 28.498789 10.989074 28.408341 4.642512 31.332245
4027 Welwyr 4028 Welwyr 4029 Welwyr 4030 Welwyr 4031 Welwyr 4032 Welwyr 4033 Welwyr 4034 Welwyr 4035 Welwyr 4037 Welwyr 4038 Welwyr	yn Garden City yn Garden City	The Reeds The Reeds Peartree Lane Broadwater Crescent Coralsmead Holwell Road Broadwater Crescent Holwell Road Bedwell Close Broadwater Road Edgars Court Broadwater Crescent Broadwater Crescent	Dropped Kerb Dropped Kerb Unclassified	0 0 0 0 0 0 0 0 0 0 0 0 5 CALCULATED 0 0 6 CALCULATED 0 6 CALCULATED 4 CALCULATED 0 1 0 0 0 0 0 0 0 0 0 0 0 0 0		5.166975 6.968246 3.935557 14.741568 8.386107 75.644184 28.498789 10.989074 28.408341 4.642512 31.332245 21.760346
4027 Welwyr 4028 Welwyr 4029 Welwyr 4030 Welwyr 4031 Welwyr 4032 Welwyr 4033 Welwyr 4034 Welwyr 4035 Welwyr 4035 Welwyr 4038 Welwyr 4038 Welwyr	yn Garden City yn Garden City	The Reeds The Reeds Peartree Lane Broadwater Crescent Coralsmead Holwell Road Broadwater Crescent Holwell Road Bedwell Close Broadwater Road Edgars Court Broadwater Crescent Broadwater Crescent Broadwater Crescent	Dropped Kerb Dropped Kerb Unclassified Unclassified Unclassified Unclassified Unclassified Dropped Kerb Unclassified	0 0 0 0 0 0 0 0 0 0 0 0 5 CALCULATED 0 5 CALCULATED 0 6 CALCULATED 0 0 0 0 0 0 0 0 0 0 0 0 0		5.166975 6.968246 3.935557 14.741568 8.386107 75.644184 28.498789 10.989074 28.408341 4.642512 31.332245 21.760346 17.328294 16.088443
4027 Welwyr 4028 Welwyr 4029 Welwyr 4030 Welwyr 4031 Welwyr 4032 Welwyr 4033 Welwyr 4034 Welwyr 4035 Welwyr 4037 Welwyr 4038 Welwyr 4039 Welwyr 4039 Welwyr	yn Garden City yn Garden City	The Reeds The Reeds Peartree Lane Broadwater Crescent Coralsmead Holwell Road Broadwater Crescent Holwell Road Bedwell Close Broadwater Crescent Broadwater Crescent Broadwater Crescent Broadwater Rosad Eroadwater Rosad	Dropped Kerb Dropped Kerb Unclassified Unclassified Unclassified Unclassified Unclassified Dropped Kerb Unclassified Unclassified Unclassified Unclassified Unclassified Unclassified Unclassified Single yellow line	0 0 0 0 0 0 0 0 0 0 0 0 5 CALCULATED 0 5 CALCULATED 0 6 6 CALCULATED 0 6 6 CALCULATED 0 0 0 0 0 0 0 0 0 0 0 0 0		5.166975 6.968246 3.935557 14.741568 8.386107 75.644184 28.498789 10.989074 28.408341 4.642512 31.332245 21.760346 17.328294 4.6088443 65.529718
4027 Welwyr 4028 Welwyr 4029 Welwyr 4030 Welwyr 4031 Welwyr 4032 Welwyr 4032 Welwyr 4033 Welwyr 4035 Welwyr 4037 Welwyr 4038 Welwyr 4039 Welwyr 4040 Welwyr 4041 Welwyr	yn Garden City yn Garden City	The Reeds The Reeds Peartree Lane Broadwater Crescent Coralsmead Holwell Road Broadwater Crescent Holwell Road Bedwell Close Broadwater Road Edgars Court Broadwater Crescent Droadwater Crescent The Crescent The Codes The Reeds	Dropped Kerb Dropped Kerb Unclassified Uncla	0 0 0 0 0 0 0 0 0 0 0 0 0 0 0 0 0 0 0		5.166975 6.968246 3.935557 14.741568 8.386107 75.644184 28.498789 10.989074 28.408341 4.642512 31.332245 21.760346 17.328294 16.088443 5.270542 5.270472
4027 Welwyy 4028 Welwyy 4029 Welwyy 4030 Welwyy 4031 Welwyy 4031 Welwyy 4032 Welwyy 4033 Welwyy 4035 Welwyy 4035 Welwyy 4039 Welwyy 4039 Welwyy 4039 Welwyy 4030 Welwyy 4040 Welwyy 4041 Welwyy	yn Garden City yn Garden City	The Reeds The Reeds Peartree Lane Proadwater Crescent Coralsmead Holwell Road Broadwater Crescent Holwell Road Bedwell Close Broadwater Road Edgars Court Broadwater Crescent Broadwater C	Dropped Kerb Dropped Kerb Unclassified	0 0 0 0 0 0 0 0 0 0 0 0 5 CALCULATED 0 0 5 CALCULATED 0 0 0 0 0 0 0 0 0 0 0 0 0		5.166975 6.968246 3.935557 14.741568 8.386107 75.644184 28.498789 10.989074 28.408341 4.642512 31.332245 21.760346 17.328294 16.088443 65.529718 5.270472 7.88862
4027 Welwyy 4028 Welwyy 4029 Welwyy 4030 Welwyy 4031 Welwyy 4031 Welwyy 4032 Welwyy 4033 Welwyy 4035 Welwyy 4035 Welwyy 4039 Welwyy 4039 Welwyy 4039 Welwyy 4030 Welwyy 4040 Welwyy 4041 Welwyy	yn Garden City yn Garden City	The Reeds The Reeds Peartree Lane Broadwater Crescent Coralsmead Holwell Road Broadwater Crescent Holwell Road Bedwell Close Broadwater Road Edgars Court Broadwater Crescent Droadwater Crescent The Crescent The Codes The Reeds	Dropped Kerb Dropped Kerb Unclassified	0 0 0 0 0 0 0 0 0 0 0 0 0 0 0 0 0 0 0		5.166975 6.968246 3.935557 14.741568 8.386107 75.644184 28.498789 10.989074 28.408341 4.642512 31.332245 21.760346 17.328294 16.088443 5.270542 5.270472
4027 Weiwyn 4028 Weiwyn 4029 Weiwyn 4030 Weiwyn 4031 Weiwyn 4031 Weiwyn 4033 Weiwyn 4033 Weiwyn 4033 Weiwyn 4034 Weiwyn 4035 Weiwyn 4036 Weiwyn 4037 Weiwyn 4038 Weiwyn 4039 Weiwyn 4040 Weiwyn 4041 Weiwyn 4042 Weiwyn 4043 Weiwyn 4044 Weiwyn	yn Garden City yn Garden City	The Reeds The Reeds Peartree Lane Proadwater Crescent Coralsmead Holwell Road Broadwater Crescent Holwell Road Bedwell Close Broadwater Road Edgars Court Broadwater Crescent Broadwater C	Dropped Kerb Dropped Kerb Unclassified	0 0 0 0 0 0 0 0 0 0 0 0 5 CALCULATED 0 0 5 CALCULATED 0 0 0 0 0 0 0 0 0 0 0 0 0		5.166975 6.968246 3.935557 14.741568 8.386107 75.644184 28.498789 10.989074 28.408341 4.642512 31.332245 21.760346 17.328294 16.088443 65.529718 5.270472 7.88862
4027 Welwyn 4028 Welwyn 4029 Welwyn 4030 Welwyn 4031 Welwyn 4033 Welwyn 4034 Welwyn 4033 Welwyn 4034 Welwyn 4035 Welwyn 4037 Welwyn 4038 Welwyn 4039 Welwyn 4039 Welwyn 4030 Welwyn 4031 Welwyn 4032 Welwyn 4040 Welwyn 4041 Welwyn 4042 Welwyn 4043 Welwyn 4044 Welwyn	yn Garden City yn Garden City	The Reeds The Reeds Peartree Lane Broadwater Crescent Coraismead Holwell Road Broadwater Crescent Holwell Road Bedwell Close Broadwater Crescent Broadwater Crescent Broadwater Crescent Broadwater Crescent Broadwater Road The Reeds The Reeds The Reeds The Reeds	Dropped Kerb Dropped Kerb Unclassified	0 0 0 0 0 0 0 0 0 0 0 0 0 0		5.166975 6.968246 3.935557 14.741568 8.386107 75.644184 28.498789 10.989074 28.408341 4.642512 21.760346 17.328294 16.088443 16.088443 16.529718 5.270472 7.88862 6.24561 7.659326
4027 Welwyn 4028 Welwyn 4029 Welwyn 4030 Welwyn 4031 Welwyn 4031 Welwyn 4031 Welwyn 4033 Welwyn 4034 Welwyn 4035 Welwyn 4036 Welwyn 4037 Welwyn 4038 Welwyn 4039 Welwyn 4030 Welwyn 4031 Welwyn 4032 Welwyn 4041 Welwyn 4042 Welwyn 4043 Welwyn 4044 Welwyn 4045 Welwyn 4046 Welwyn	yn Garden City yn Garden City	The Reeds The Reeds Peartree Lane Broadwater Crescent Coralsmead Holwell Road Broadwater Crescent Holwell Road Bedwell Close Broadwater Road Edgars Court Broadwater Crescent Broadwater Crescent Broadwater Crescent Broadwater Crescent Broadwater Crescent The Reeds The Reeds The Reeds The Reeds The Reeds The Reeds	Dropped Kerb Dropped Kerb Unclassified	0 0 0 0 0 0 0 0 0 0 0 0 0 5 0 0 0 0 0 0 0 0 0 0 0 0 0		5.166975 6.968246 3.935557 14.741568 8.386107 75.644184 28.498789 10.989074 28.408341 4.642512 31.332245 21.760346 17.328294 16.088443 5.270472 7.88862 6.259718 5.270472 7.88862 6.24561
4027 Welwyn 4028 Welwyn 4029 Welwyn 4030 Welwyn 4030 Welwyn 4031 Welwyn 4033 Welwyn 4033 Welwyn 4033 Welwyn 4034 Welwyn 4035 Welwyn 4036 Welwyn 4037 Welwyn 4038 Welwyn 4040 Welwyn 4041 Welwyn 4042 Welwyn 4043 Welwyn 4044 Welwyn 4045 Welwyn 4044 Welwyn 4045 Welwyn 4046 Welwyn 4047 Welwyn	yn Garden City yn Garden City	The Reeds The Reeds Peartree Lane Broadwater Crescent Coraismead Holwell Road Broadwater Crescent Holwell Road Bedwell Close Broadwater Road Edgars Court Broadwater Crescent The Reeds The Reeds The Reeds The Reeds The Reeds	Dropped Kerb Dropped Kerb Unclassified Unclassified Unclassified Unclassified Unclassified Dropped Kerb Unclassified	0 0 0 0 0 0 0 0 0 0 0 0 0 0		5.166975 6.968246 3.93557 14.741568 8.366107 75.644184 28.498789 10.989074 28.408341 4.642512 31.332245 21.760346 17.328294 16.088443 65.529718 5.270472 7.88862 6.24561 7.659326 6.034385 4.660395
4027 Welwyn 4028 Welwyn 4029 Welwyn 4020 Welwyn 4021 Welwyn 4031 Welwyn 4031 Welwyn 4032 Welwyn 4033 Welwyn 4034 Welwyn 4035 Welwyn 4037 Welwyn 4038 Welwyn 4039 Welwyn 4038 Welwyn 4039 Welwyn 4031 Welwyn 4032 Welwyn 4040 Welwyn 4041 Welwyn 4042 Welwyn 4043 Welwyn 4044 Welwyn 4045 Welwyn 4046 Welwyn	yn Garden City yn Garden City	The Reeds The Reeds Peartree Lane Broadwater Crescent Coralsmead Holwell Road Broadwater Crescent Holwell Road Broadwater Crescent Broadwater Crescent Broadwater Crescent Broadwater Crescent Broadwater Road The Reeds	Dropped Kerb Dropped Kerb Unclassified	0 0 0 0 0 0 0 0 0 0 0 0 0 0		5.166975 6.968246 3.935557 14.741568 8.386107 75.644184 28.498789 10.989074 28.408341 4.642512 31.332245 21.760346 17.328294 4.6088443 65.529718 5.270472 7.88862 6.24561 7.659326 6.034385 17.142722
4027 Welwyn 4028 Welwyn 4029 Welwyn 4020 Welwyn 4021 Welwyn 4031 Welwyn 4031 Welwyn 4032 Welwyn 4033 Welwyn 4034 Welwyn 4035 Welwyn 4037 Welwyn 4038 Welwyn 4039 Welwyn 4038 Welwyn 4039 Welwyn 4031 Welwyn 4032 Welwyn 4040 Welwyn 4041 Welwyn 4042 Welwyn 4043 Welwyn 4044 Welwyn 4045 Welwyn 4046 Welwyn	yn Garden City yn Garden City	The Reeds The Reeds Peartree Lane Broadwater Crescent Coraismead Holwell Road Broadwater Crescent Holwell Road Bedwell Close Broadwater Road Edgars Court Broadwater Crescent The Reeds The Reeds The Reeds The Reeds The Reeds	Dropped Kerb Dropped Kerb Unclassified	0 0 0 0 0 0 0 0 0 0 0 0 0 0		5.166975 6.968246 3.93557 14.741568 8.366107 75.644184 28.498789 10.989074 28.408341 4.642512 31.332245 21.760346 17.328294 16.088443 65.529718 5.270472 7.88862 6.24561 7.659326 6.034385 4.660395
4027 Welwyn 4028 Welwyn 4029 Welwyn 4020 Welwyn 4031 Welwyn 4031 Welwyn 4031 Welwyn 4032 Welwyn 4033 Welwyn 4034 Welwyn 4035 Welwyn 4036 Welwyn 4037 Welwyn 4038 Welwyn 4039 Welwyn 4040 Welwyn 4041 Welwyn 4042 Welwyn 4043 Welwyn 4044 Welwyn 4045 Welwyn 4046 Welwyn 4047 Welwyn 4048 Welwyn	yn Garden City yn Garden City	The Reeds The Reeds Peartree Lane Broadwater Crescent Coralsmead Holwell Road Broadwater Crescent Holwell Road Broadwater Crescent Broadwater Crescent Broadwater Crescent Broadwater Crescent Broadwater Road The Reeds	Dropped Kerb Dropped Kerb Unclassified	0 0 0 0 0 0 0 0 0 0 0 0 0 0		5.166975 6.968246 3.935557 14.741568 8.386107 75.644184 28.498789 10.989074 28.408341 4.642512 31.332245 21.760346 17.328294 4.6088443 65.529718 5.270472 7.88862 6.24561 7.659326 6.034385 17.142722
4027 Welwyn 4028 Welwyn 4029 Welwyn 4030 Welwyn 4031 Welwyn 4031 Welwyn 4033 Welwyn 4033 Welwyn 4033 Welwyn 4034 Welwyn 4035 Welwyn 4036 Welwyn 4037 Welwyn 4038 Welwyn 4039 Welwyn 4041 Welwyn 4042 Welwyn 4043 Welwyn 4044 Welwyn 4045 Welwyn 4046 Welwyn 4047 Welwyn 4048 Welwyn 4047 Welwyn 4048 Welwyn 4047 Welwyn 4048 Welwyn 4049 Welwyn 4041 Welwyn 4042 Welwyn 4043 Welwyn 4044 <td>yn Garden City yn Garden City</td> <td>The Reeds The Reeds Peartree Lane Broadwater Crescent Coralsmead Holwell Road Broadwater Crescent Holwell Road Bedwell Close Broadwater Road Edgars Court Broadwater Road Edgars Court Broadwater Crescent Broadwater Crescent Broadwater Crescent Broadwater Crescent Broadwater Crescent The Reeds The</td> <td>Dropped Kerb Dropped Kerb Unclassified Unclassified Unclassified Unclassified Unclassified Dropped Kerb Unclassified Unclassified</td> <td>0 0 0 0 0 0 0 0 0 0 0 0 0 0 0 0 0 0 0</td> <td></td> <td>5.166975 6.968246 3.933557 14.741568 8.386107 75.644184 28.498789 10.989074 28.408341 4.642512 31.332245 21.760346 17.328294 16.088443 65.529718 5.270472 7.88862 6.24561 7.659326 6.034385 4.680395 17.142722 3.296946 2.778776</td>	yn Garden City yn Garden City	The Reeds The Reeds Peartree Lane Broadwater Crescent Coralsmead Holwell Road Broadwater Crescent Holwell Road Bedwell Close Broadwater Road Edgars Court Broadwater Road Edgars Court Broadwater Crescent Broadwater Crescent Broadwater Crescent Broadwater Crescent Broadwater Crescent The Reeds The	Dropped Kerb Dropped Kerb Unclassified Unclassified Unclassified Unclassified Unclassified Dropped Kerb Unclassified	0 0 0 0 0 0 0 0 0 0 0 0 0 0 0 0 0 0 0		5.166975 6.968246 3.933557 14.741568 8.386107 75.644184 28.498789 10.989074 28.408341 4.642512 31.332245 21.760346 17.328294 16.088443 65.529718 5.270472 7.88862 6.24561 7.659326 6.034385 4.680395 17.142722 3.296946 2.778776
4027 Welwyn 4028 Welwyn 4029 Welwyn 4030 Welwyn 4031 Welwyn 4032 Welwyn 4033 Welwyn 4034 Welwyn 4035 Welwyn 4034 Welwyn 4035 Welwyn 4036 Welwyn 4037 Welwyn 4038 Welwyn 4039 Welwyn 4031 Welwyn 4032 Welwyn 4043 Welwyn 4044 Welwyn 4045 Welwyn 4046 Welwyn 4047 Welwyn 4048 Welwyn 4049 Welwyn 4048 Welwyn 4049 Welwyn 4048 Welwyn 4049 Welwyn 4041 Welwyn 4042 Welwyn 4043 Welwyn 4044 <td>yn Garden City yn Garden City</td> <td>The Reeds The Reeds Peartree Lane Broadwater Crescent Coraismead Holwell Road Broadwater Crescent Holwell Road Bedwell Close Broadwater Crescent The Reeds T</td> <td>Dropped Kerb Dropped Kerb Dropped Kerb Unclassified Unclassified</td> <td>0 0 0 0 0 0 0 0 0 0 0 0 0 0</td> <td></td> <td>5.166975 6.968246 3.93557 14.741568 8.386107 75.644184 28.498789 10.989074 28.408341 4.642512 31.332245 21.760346 17.328294 16.088443 65.529718 5.270472 7.88862 6.24561 7.659326 6.034385 17.142722 3.296946 2.778776 4.205916</td>	yn Garden City yn Garden City	The Reeds The Reeds Peartree Lane Broadwater Crescent Coraismead Holwell Road Broadwater Crescent Holwell Road Bedwell Close Broadwater Crescent The Reeds T	Dropped Kerb Dropped Kerb Dropped Kerb Unclassified	0 0 0 0 0 0 0 0 0 0 0 0 0 0		5.166975 6.968246 3.93557 14.741568 8.386107 75.644184 28.498789 10.989074 28.408341 4.642512 31.332245 21.760346 17.328294 16.088443 65.529718 5.270472 7.88862 6.24561 7.659326 6.034385 17.142722 3.296946 2.778776 4.205916
4027 Welwyn 4028 Welwyn 4029 Welwyn 4020 Welwyn 4030 Welwyn 4031 Welwyn 4031 Welwyn 4032 Welwyn 4033 Welwyn 4034 Welwyn 4035 Welwyn 4037 Welwyn 4038 Welwyn 4039 Welwyn 4030 Welwyn 4031 Welwyn 4032 Welwyn 4043 Welwyn 4044 Welwyn 4045 Welwyn 4046 Welwyn 4047 Welwyn 4048 Welwyn 4049 Welwyn 4050 Welwyn 4051 Welwyn 4052 Welwyn	yn Garden City yn Garden City	The Reeds The Reeds Peartree Lane Broadwater Crescent Coraismead Holwell Road Broadwater Crescent Holwell Road Broadwater Crescent Broadwater Crescent Broadwater Road Ereds The Reeds The Reeds The Reeds The Reeds The Reeds Broadwater Crescent	Dropped Kerb Dropped Kerb Unclassified	0 0 0 0 0 0 0 0 0 0 0 0 0 0		5.166975 6.968246 3.935557 14.741568 8.386107 75.644184 28.498789 10.989074 28.408341 4.642512 21.760346 17.328294 16.088443 16.088443 16.088443 16.088443 16.088443 16.088443 16.088443 16.088443 17.78285 17.142722 3.296946 2.778776 4.205916 3.365767
4027 Welwyn 4028 Welwyn 4029 Welwyn 4021 Welwyn 4030 Welwyn 4031 Welwyn 4031 Welwyn 4031 Welwyn 4033 Welwyn 4034 Welwyn 4035 Welwyn 4037 Welwyn 4038 Welwyn 4039 Welwyn 4030 Welwyn 4031 Welwyn 4032 Welwyn 4041 Welwyn 4042 Welwyn 4043 Welwyn 4044 Welwyn 4045 Welwyn 4046 Welwyn 4047 Welwyn 4048 Welwyn 4049 Welwyn 4041 Welwyn 4042 Welwyn 4043 Welwyn 4044 Welwyn 4045 Welwyn 4051 <td>yn Garden City yn Garden City</td> <td>The Reeds The Reeds Peartree Lane Proadwater Crescent Coralsmead Holwell Road Broadwater Crescent Holwell Road Bedwell Close Broadwater Road Edgars Court Broadwater Crescent Broadwater Crescent Broadwater Road The Reeds The Reeds The Reeds The Reeds The Reeds Broadwater Crescent Broadwater Crescent</td> <td>Dropped Kerb Dropped Kerb Unclassified Unclassified</td> <td>0 0 0 0 0 0 0 0 0 0 0 0 0 0</td> <td></td> <td>5.166975 6.968246 3.935557 14.741568 8.386107 75.644184 28.498789 10.989074 28.408341 4.642512 31.332245 21.760346 17.328294 16.088443 5.270472 7.88862 6.24561 7.659326 6.034385 4.680395 17.142722 3.296946 2.778776 4.205916 3.365767 3.013738</td>	yn Garden City yn Garden City	The Reeds The Reeds Peartree Lane Proadwater Crescent Coralsmead Holwell Road Broadwater Crescent Holwell Road Bedwell Close Broadwater Road Edgars Court Broadwater Crescent Broadwater Crescent Broadwater Road The Reeds The Reeds The Reeds The Reeds The Reeds Broadwater Crescent	Dropped Kerb Dropped Kerb Unclassified	0 0 0 0 0 0 0 0 0 0 0 0 0 0		5.166975 6.968246 3.935557 14.741568 8.386107 75.644184 28.498789 10.989074 28.408341 4.642512 31.332245 21.760346 17.328294 16.088443 5.270472 7.88862 6.24561 7.659326 6.034385 4.680395 17.142722 3.296946 2.778776 4.205916 3.365767 3.013738
4027 Welwyn 4028 Welwy 4029 Welwy 4020 Welwy 4031 Welwy 4032 Welwy 4033 Welwy 4034 Welwy 4035 Welwy 4034 Welwy 4035 Welwy 4036 Welwy 4037 Welwy 4038 Welwy 4039 Welwy 4031 Welwy 4032 Welwy 4043 Welwy 4044 Welwy 4045 Welwy 4046 Welwy 4047 Welwy 4048 Welwy 4049 Welwy 4040 Welwy 4041 Welwy 4042 Welwy 4043 Welwy 4044 Welwy 4045 Welwy 4045 Welwy 4045 Welwy <	yn Garden City yn Garden City	The Reeds The Reeds Peartree Lane Broadwater Crescent Coraismead Holwell Road Broadwater Crescent Holwell Road Broadwater Crescent Broadwater Crescent Broadwater Road Ereds The Reeds The Reeds The Reeds The Reeds The Reeds Broadwater Crescent	Dropped Kerb Dropped Kerb Dropped Kerb Unclassified	0 0 0 0 0 0 0 0 0 0 0 0 0 0 0 0 0 0 0		5.166975 6.968246 3.935557 14.741568 8.386107 75.644184 28.498789 10.989074 28.408341 4.642512 21.760346 17.328294 16.088443 16.088443 16.088443 16.088443 16.088443 16.088443 16.088443 16.088443 17.78285 17.142722 3.296946 2.778776 4.205916 3.365767
4027 Welwyn 4028 Welwy 4029 Welwy 4020 Welwy 4031 Welwy 4032 Welwy 4033 Welwy 4034 Welwy 4035 Welwy 4034 Welwy 4035 Welwy 4036 Welwy 4037 Welwy 4038 Welwy 4039 Welwy 4031 Welwy 4032 Welwy 4043 Welwy 4044 Welwy 4045 Welwy 4046 Welwy 4047 Welwy 4048 Welwy 4049 Welwy 4040 Welwy 4041 Welwy 4042 Welwy 4043 Welwy 4044 Welwy 4045 Welwy 4045 Welwy 4045 Welwy <	yn Garden City yn Garden City	The Reeds The Reeds Peartree Lane Proadwater Crescent Coralsmead Holwell Road Broadwater Crescent Holwell Road Bedwell Close Broadwater Road Edgars Court Broadwater Crescent Broadwater Crescent Broadwater Road The Reeds The Reeds The Reeds The Reeds The Reeds Broadwater Crescent	Dropped Kerb Dropped Kerb Dropped Kerb Unclassified	0 0 0 0 0 0 0 0 0 0 0 0 0 0		5.166975 6.968246 3.935557 14.741568 8.386107 75.644184 28.498789 10.989074 28.408341 4.642512 31.332245 21.760346 17.328294 16.088443 5.270472 7.88862 6.24561 7.659326 6.034385 4.680395 17.142722 3.296946 2.778776 4.205916 3.365767 3.013738
4027 Welwyn 4028 Welwyn 4029 Welwyn 4020 Welwyn 4021 Welwyn 4031 Welwyn 4031 Welwyn 4032 Welwyn 4033 Welwyn 4034 Welwyn 4035 Welwyn 4038 Welwyn 4039 Welwyn 4038 Welwyn 4039 Welwyn 4031 Welwyn 4032 Welwyn 4033 Welwyn 4040 Welwyn 4041 Welwyn 4042 Welwyn 4043 Welwyn 4044 Welwyn 4045 Welwyn 4046 Welwyn 4050 Welwyn 4051 Welwyn 4052 Welwyn 4053 Welwyn 4054 Welwyn 4055 Welwyn 4054 <td>yn Garden City yn Garden City</td> <td>The Reeds The Reeds Peartree Lane Proadwater Crescent Graismead Holwell Road Broadwater Crescent Holwell Road Broadwater Crescent Broadwater Crescent Gradwater Crescent Broadwater Crescent Broadwater Road The Reeds T</td> <td>Dropped Kerb Dropped Kerb Unclassified Uncla</td> <td>0 0 0 0 0 0 0 0 0 0 0 0 0 0 0 0 0 0 0</td> <td></td> <td>5.166975 6.968246 3.93557 14.741568 8.386107 75.644184 28.498789 10.989074 28.408341 4.642512 31.332245 21.760346 17.328294 16.088443 65.529718 5.270472 7.88862 6.24561 7.659326 6.034385 17.142722 3.296946 2.778776 4.205916 3.365767 3.013738 10.946948 31.433013</td>	yn Garden City yn Garden City	The Reeds The Reeds Peartree Lane Proadwater Crescent Graismead Holwell Road Broadwater Crescent Holwell Road Broadwater Crescent Broadwater Crescent Gradwater Crescent Broadwater Crescent Broadwater Road The Reeds T	Dropped Kerb Dropped Kerb Unclassified Uncla	0 0 0 0 0 0 0 0 0 0 0 0 0 0 0 0 0 0 0		5.166975 6.968246 3.93557 14.741568 8.386107 75.644184 28.498789 10.989074 28.408341 4.642512 31.332245 21.760346 17.328294 16.088443 65.529718 5.270472 7.88862 6.24561 7.659326 6.034385 17.142722 3.296946 2.778776 4.205916 3.365767 3.013738 10.946948 31.433013
4027 Welwyn 4028 Welwyn 4029 Welwyn 4020 Welwyn 4021 Welwyn 4031 Welwyn 4031 Welwyn 4031 Welwyn 4032 Welwyn 4033 Welwyn 4034 Welwyn 4035 Welwyn 4038 Welwyn 4039 Welwyn 4039 Welwyn 4040 Welwyn 4041 Welwyn 4042 Welwyn 4043 Welwyn 4044 Welwyn 4045 Welwyn 4046 Welwyn 4051 Welwyn 4052 Welwyn 4051 Welwyn 4052 Welwyn 4053 Welwyn 4054 Welwyn 4055 Welwyn 4055 Welwyn	yn Garden City yn Garden City	The Reeds The Reeds Peartree Lane Broadwater Crescent Coraismead Holwell Road Broadwater Crescent Holwell Road Broadwater Crescent Broadwater Crescent Broadwater Crescent Broadwater Road The Reeds The Reeds The Reeds The Reeds The Reeds Broadwater Crescent Broadwate	Dropped Kerb Dropped Kerb Unclassified Uncla	0 0 0 0 0 0 0 0 0 0 0 0 0 0		5.166975 6.968246 3.93557 14.741568 8.386107 75.644184 28.498789 10.989074 28.408341 4.642512 21.760346 17.328294 16.088443 21.760346 17.328294 16.088443 5.529718 5.270472 7.88862 6.24561 7.659326 6.034385 4.680395 4.680395 4.2659326 6.3365567 3.013738 10.946948 3.1433013 22.20929
4027 Welwyn 4028 Welwyn 4029 Welwyn 4021 Welwyn 4030 Welwyn 4031 Welwyn 4031 Welwyn 4033 Welwyn 4034 Welwyn 4035 Welwyn 4036 Welwyn 4037 Welwyn 4038 Welwyn 4039 Welwyn 4030 Welwyn 4031 Welwyn 4032 Welwyn 4041 Welwyn 4042 Welwyn 4043 Welwyn 4044 Welwyn 4045 Welwyn 4046 Welwyn 4047 Welwyn 4048 Welwyn 4049 Welwyn 4050 Welwyn 4051 Welwyn 4052 Welwyn 4053 Welwyn 4054 Welwyn 4055 <td>yn Garden City yn Garden City</td> <td>The Reeds The Reeds Peartree Lane Broadwater Crescent Coraismead Holwell Road Broadwater Crescent Holwell Road Bedwell Close Broadwater Road Edgars Court Broadwater Road Edgars Court Broadwater Crescent Broadwater Crescent Broadwater Crescent Che Reeds The Reeds The</td> <td>Dropped Kerb Dropped Kerb Dropped Kerb Unclassified Unclassified Unclassified Unclassified Unclassified Dropped Kerb Unclassified Unclassified</td> <td>0 0 0 0 0 0 0 0 0 0 0 0 0 0</td> <td></td> <td>5.166975 6.968246 3.935557 14.741568 8.386107 75.644184 28.498789 10.989074 28.408341 4.642512 31.332245 21.760346 17.328294 16.088443 65.529718 5.270472 7.88862 6.24561 7.659326 6.034385 4.680395 17.142722 3.296946 3.365767 3.013738 10.946948 31.433013 22.20929 5.727128</td>	yn Garden City yn Garden City	The Reeds The Reeds Peartree Lane Broadwater Crescent Coraismead Holwell Road Broadwater Crescent Holwell Road Bedwell Close Broadwater Road Edgars Court Broadwater Road Edgars Court Broadwater Crescent Broadwater Crescent Broadwater Crescent Che Reeds The	Dropped Kerb Dropped Kerb Dropped Kerb Unclassified Unclassified Unclassified Unclassified Unclassified Dropped Kerb Unclassified	0 0 0 0 0 0 0 0 0 0 0 0 0 0		5.166975 6.968246 3.935557 14.741568 8.386107 75.644184 28.498789 10.989074 28.408341 4.642512 31.332245 21.760346 17.328294 16.088443 65.529718 5.270472 7.88862 6.24561 7.659326 6.034385 4.680395 17.142722 3.296946 3.365767 3.013738 10.946948 31.433013 22.20929 5.727128
4027 Welwyn 4028 Welwyn 4029 Welwyn 4020 Welwyn 4020 Welwyn 4031 Welwyn 4031 Welwyn 4032 Welwyn 4033 Welwyn 4034 Welwyn 4035 Welwyn 4038 Welwyn 4039 Welwyn 4030 Welwyn 4031 Welwyn 4032 Welwyn 4033 Welwyn 4040 Welwyn 4041 Welwyn 4042 Welwyn 4043 Welwyn 4044 Welwyn 4045 Welwyn 4046 Welwyn 4047 Welwyn 4048 Welwyn 4051 Welwyn 4052 Welwyn 4053 Welwyn 4054 Welwyn 4055 Welwyn 4056 <td>yn Garden City yn Garden City</td> <td>The Reeds The Reeds Peartree Lane Proadwater Crescent Froadwater Crescent Holwell Road Broadwater Crescent Holwell Road Bedwell Close Broadwater Crescent Broadwater B</td> <td>Dropped Kerb Dropped Kerb Dropped Kerb Unclassified Unclassified</td> <td>0 0 0 0 0 0 0 0 0 0 0 0 0 0</td> <td></td> <td>5.166975 6.968246 3.93557 14.741568 8.386107 75.644184 28.498789 10.989074 28.408341 4.642512 31.332245 21.760346 17.328294 16.088443 65.529718 5.270472 7.88862 6.24561 7.659326 6.034385 17.142722 3.296946 2.778776 4.205916 3.365767 3.013738 31.034598 31.433013 22.20299 5.727128</td>	yn Garden City yn Garden City	The Reeds The Reeds Peartree Lane Proadwater Crescent Froadwater Crescent Holwell Road Broadwater Crescent Holwell Road Bedwell Close Broadwater Crescent Broadwater B	Dropped Kerb Dropped Kerb Dropped Kerb Unclassified	0 0 0 0 0 0 0 0 0 0 0 0 0 0		5.166975 6.968246 3.93557 14.741568 8.386107 75.644184 28.498789 10.989074 28.408341 4.642512 31.332245 21.760346 17.328294 16.088443 65.529718 5.270472 7.88862 6.24561 7.659326 6.034385 17.142722 3.296946 2.778776 4.205916 3.365767 3.013738 31.034598 31.433013 22.20299 5.727128
4027 Welwyn 4028 Welwyn 4029 Welwyn 4020 Welwyn 4030 Welwyn 4031 Welwyn 4031 Welwyn 4031 Welwyn 4032 Welwyn 4033 Welwyn 4034 Welwyn 4035 Welwyn 4037 Welwyn 4038 Welwyn 4039 Welwyn 4040 Welwyn 4041 Welwyn 4042 Welwyn 4043 Welwyn 4044 Welwyn 4045 Welwyn 4050 Welwyn 4051 Welwyn 4052 Welwyn 4053 Welwyn 4054 Welwyn 4055 Welwyn 4054 Welwyn 4055 Welwyn 4055 Welwyn 4055 Welwyn 4056 <td>yn Garden City yn Garden City</td> <td>The Reeds The Reeds Peartree Lane Broadwater Crescent Coraismead Holwell Road Broadwater Crescent Holwell Road Bedwell Close Broadwater Road Edgars Court Broadwater Road Edgars Court Broadwater Crescent Broadwater Crescent Broadwater Crescent Che Reeds The Reeds The</td> <td>Dropped Kerb Dropped Kerb Dropped Kerb Unclassified Uncla</td> <td>0 0 0 0 0 0 0 0 0 0 0 0 0 0</td> <td></td> <td>5.166975 6.968246 3.935557 14.741568 8.386107 75.644184 28.498789 10.989074 28.408341 4.642512 21.760346 17.328294 16.088443 65.529718 5.270472 7.88862 6.24561 7.659326 6.034385 17.142722 3.296946 2.778776 4.205916 3.365767 3.013738 10.946948 31.433013 22.20929 5.727128</td>	yn Garden City yn Garden City	The Reeds The Reeds Peartree Lane Broadwater Crescent Coraismead Holwell Road Broadwater Crescent Holwell Road Bedwell Close Broadwater Road Edgars Court Broadwater Road Edgars Court Broadwater Crescent Broadwater Crescent Broadwater Crescent Che Reeds The	Dropped Kerb Dropped Kerb Dropped Kerb Unclassified Uncla	0 0 0 0 0 0 0 0 0 0 0 0 0 0		5.166975 6.968246 3.935557 14.741568 8.386107 75.644184 28.498789 10.989074 28.408341 4.642512 21.760346 17.328294 16.088443 65.529718 5.270472 7.88862 6.24561 7.659326 6.034385 17.142722 3.296946 2.778776 4.205916 3.365767 3.013738 10.946948 31.433013 22.20929 5.727128
4027 Welwyn 4028 Welwyn 4029 Welwyn 4020 Welwyn 4030 Welwyn 4031 Welwyn 4031 Welwyn 4031 Welwyn 4032 Welwyn 4033 Welwyn 4034 Welwyn 4035 Welwyn 4037 Welwyn 4038 Welwyn 4039 Welwyn 4040 Welwyn 4041 Welwyn 4042 Welwyn 4043 Welwyn 4044 Welwyn 4045 Welwyn 4050 Welwyn 4051 Welwyn 4052 Welwyn 4053 Welwyn 4054 Welwyn 4055 Welwyn 4054 Welwyn 4055 Welwyn 4055 Welwyn 4055 Welwyn 4056 <td>yn Garden City yn Garden City</td> <td>The Reeds The Reeds Peartree Lane Proadwater Crescent Froadwater Crescent Holwell Road Broadwater Crescent Holwell Road Bedwell Close Broadwater Crescent Broadwater B</td> <td>Dropped Kerb Dropped Kerb Dropped Kerb Unclassified Uncla</td> <td>0 0 0 0 0 0 0 0 0 0 0 0 0 0</td> <td></td> <td>5.166975 6.968246 3.93557 14.741568 8.386107 75.644184 28.498789 10.989074 28.408341 4.642512 31.332245 21.760346 17.328294 16.088443 65.529718 5.270472 7.88862 6.24561 7.659326 6.034385 17.142722 3.296946 2.778776 4.205916 3.365767 3.013738 31.034598 31.433013 22.20929 5.727128</td>	yn Garden City yn Garden City	The Reeds The Reeds Peartree Lane Proadwater Crescent Froadwater Crescent Holwell Road Broadwater Crescent Holwell Road Bedwell Close Broadwater Crescent Broadwater B	Dropped Kerb Dropped Kerb Dropped Kerb Unclassified Uncla	0 0 0 0 0 0 0 0 0 0 0 0 0 0		5.166975 6.968246 3.93557 14.741568 8.386107 75.644184 28.498789 10.989074 28.408341 4.642512 31.332245 21.760346 17.328294 16.088443 65.529718 5.270472 7.88862 6.24561 7.659326 6.034385 17.142722 3.296946 2.778776 4.205916 3.365767 3.013738 31.034598 31.433013 22.20929 5.727128
4027 Welwyn 4028 Welwyn 4029 Welwyn 4021 Welwyn 4030 Welwyn 4031 Welwyn 4031 Welwyn 4031 Welwyn 4033 Welwyn 4034 Welwyn 4035 Welwyn 4037 Welwyn 4038 Welwyn 4039 Welwyn 4040 Welwyn 4041 Welwyn 4042 Welwyn 4043 Welwyn 4044 Welwyn 4045 Welwyn 4046 Welwyn 4047 Welwyn 4048 Welwyn 4049 Welwyn 4051 Welwyn 4052 Welwyn 4053 Welwyn 4054 Welwyn 4055 Welwyn 4055 Welwyn 4055 Welwyn 4056 <td>yn Garden City yn Garden City</td> <td>The Reeds The Reeds Peartree Lane Broadwater Crescent Groalsmead Holwell Road Broadwater Crescent Holwell Road Bedwell Close Broadwater Road Edgars Court Broadwater Road Edgars Court Broadwater Crescent Broadwater Crescent Broadwater Crescent Che Reeds The Reeds The</td> <td>Dropped Kerb Dropped Kerb Dropped Kerb Unclassified Unclassified Unclassified Unclassified Dropped Kerb Unclassified Unclassified</td> <td>0 0 0 0 0 0 0 0 0 0 0 0 0 0</td> <td></td> <td>5.166975 6.968246 3.935557 14.741568 8.386107 75.644184 28.498789 10.989074 28.408341 4.642512 31.332245 21.760346 17.328294 16.088443 65.529718 5.270472 7.88862 6.24561 7.659326 6.034385 4.680395 17.142722 3.295946 2.778776 4.205916 3.365767 3.013738 10.946948 31.433013 22.20929 5.727128 16.776941 5.59699 3.178751</td>	yn Garden City yn Garden City	The Reeds The Reeds Peartree Lane Broadwater Crescent Groalsmead Holwell Road Broadwater Crescent Holwell Road Bedwell Close Broadwater Road Edgars Court Broadwater Road Edgars Court Broadwater Crescent Broadwater Crescent Broadwater Crescent Che Reeds The	Dropped Kerb Dropped Kerb Dropped Kerb Unclassified Unclassified Unclassified Unclassified Dropped Kerb Unclassified	0 0 0 0 0 0 0 0 0 0 0 0 0 0		5.166975 6.968246 3.935557 14.741568 8.386107 75.644184 28.498789 10.989074 28.408341 4.642512 31.332245 21.760346 17.328294 16.088443 65.529718 5.270472 7.88862 6.24561 7.659326 6.034385 4.680395 17.142722 3.295946 2.778776 4.205916 3.365767 3.013738 10.946948 31.433013 22.20929 5.727128 16.776941 5.59699 3.178751
4027 Welwyn 4028 Welwyn 4029 Welwyn 4020 Welwyn 4031 Welwyn 4032 Welwyn 4033 Welwyn 4034 Welwyn 4035 Welwyn 4034 Welwyn 4035 Welwyn 4036 Welwyn 4037 Welwyn 4038 Welwyn 4039 Welwyn 4041 Welwyn 4042 Welwyn 4043 Welwyn 4044 Welwyn 4045 Welwyn 4046 Welwyn 4047 Welwyn 4048 Welwyn 4049 Welwyn 4050 Welwyn 4051 Welwyn 4052 Welwyn 4053 Welwyn 4054 Welwyn 4055 Welwyn 4055 Welwyn 4056 <td>yn Garden City yn Garden City</td> <td>The Reeds The Reeds Peartree Lane Proadwater Crescent Proadwater Crescent Holwell Road Bedwell Close Broadwater Crescent By The Mount Coralsmead By The Mount B</td> <td>Dropped Kerb Dropped Kerb Dropped Kerb Unclassified Uncla</td> <td>0 0 0 0 0 0 0 0 0 0 0 0 0 0</td> <td></td> <td>5.166975 6.968246 3.935557 14.741568 8.386107 75.644184 28.498789 10.989074 28.408341 4.642512 31.332245 21.760346 17.328294 16.088443 65.529718 5.270472 7.88862 6.24561 7.659326 6.034385 4.680395 17.142722 3.296946 2.778776 4.205916 3.365767 3.013738 10.946948 31.433013 22.20929 5.727128 16.776941 5.69699 3.178751 6.690921</td>	yn Garden City yn Garden City	The Reeds The Reeds Peartree Lane Proadwater Crescent Proadwater Crescent Holwell Road Bedwell Close Broadwater Crescent By The Mount Coralsmead By The Mount B	Dropped Kerb Dropped Kerb Dropped Kerb Unclassified Uncla	0 0 0 0 0 0 0 0 0 0 0 0 0 0		5.166975 6.968246 3.935557 14.741568 8.386107 75.644184 28.498789 10.989074 28.408341 4.642512 31.332245 21.760346 17.328294 16.088443 65.529718 5.270472 7.88862 6.24561 7.659326 6.034385 4.680395 17.142722 3.296946 2.778776 4.205916 3.365767 3.013738 10.946948 31.433013 22.20929 5.727128 16.776941 5.69699 3.178751 6.690921
4027 Welwyn 4028 Welwyn 4029 Welwyn 4020 Welwyn 4021 Welwyn 4023 Welwyn 4031 Welwyn 4032 Welwyn 4033 Welwyn 4034 Welwyn 4035 Welwyn 4037 Welwyn 4038 Welwyn 4039 Welwyn 4031 Welwyn 4032 Welwyn 4033 Welwyn 4033 Welwyn 4031 Welwyn 4032 Welwyn 4041 Welwyn 4042 Welwyn 4043 Welwyn 4044 Welwyn 4045 Welwyn 4046 Welwyn 4051 Welwyn 4052 Welwyn 4053 Welwyn 4054 Welwyn 4055 Welwyn 4056 <td>yn Garden City yn Garden City</td> <td>The Reeds The Reeds Peartree Lane Proadwater Crescent Graismead Holwell Road Broadwater Crescent Holwell Road Broadwater Crescent Broadwater Crescent Crescent Broadwater Crescent Broadwater Crescent Broadwater Road The Reeds T</td> <td>Dropped Kerb Dropped Kerb Dropped Kerb Unclassified Unclassified</td> <td>0 0 0 0 0 0 0 0 0 0 0 0 0 0</td> <td></td> <td>5.166975 6.968246 3.93557 14.741568 8.386107 75.644184 28.498789 10.989074 28.408341 4.642512 31.332245 21.760346 17.328294 16.088443 65.529718 5.270472 7.88862 6.24561 7.659326 6.034385 17.142722 3.296946 2.778776 4.205916 3.365767 3.013738 10.946948 31.433013 22.20929 3.178751 10.946948 31.433013 22.20929 3.178751 10.946948 31.433013 22.20929 3.178751 10.946948 31.433013 22.20929 3.178751 3.669921 3.669921 3.669921 3.669921</td>	yn Garden City yn Garden City	The Reeds The Reeds Peartree Lane Proadwater Crescent Graismead Holwell Road Broadwater Crescent Holwell Road Broadwater Crescent Broadwater Crescent Crescent Broadwater Crescent Broadwater Crescent Broadwater Road The Reeds T	Dropped Kerb Dropped Kerb Dropped Kerb Unclassified	0 0 0 0 0 0 0 0 0 0 0 0 0 0		5.166975 6.968246 3.93557 14.741568 8.386107 75.644184 28.498789 10.989074 28.408341 4.642512 31.332245 21.760346 17.328294 16.088443 65.529718 5.270472 7.88862 6.24561 7.659326 6.034385 17.142722 3.296946 2.778776 4.205916 3.365767 3.013738 10.946948 31.433013 22.20929 3.178751 10.946948 31.433013 22.20929 3.178751 10.946948 31.433013 22.20929 3.178751 10.946948 31.433013 22.20929 3.178751 3.669921 3.669921 3.669921 3.669921
4027 Welwyn 4028 Welwyn 4029 Welwyn 4021 Welwyn 4023 Welwyn 4031 Welwyn 4031 Welwyn 4032 Welwyn 4033 Welwyn 4034 Welwyn 4035 Welwyn 4036 Welwyn 4037 Welwyn 4038 Welwyn 4039 Welwyn 4040 Welwyn 4041 Welwyn 4042 Welwyn 4043 Welwyn 4044 Welwyn 4045 Welwyn 4046 Welwyn 4051 Welwyn 4052 Welwyn 4053 Welwyn 4054 Welwyn 4055 Welwyn 4056 Welwyn 4057 Welwyn 4058 Welwyn 4059 Welwyn 4050 <td>yn Garden City yn Garden City</td> <td>The Reeds The Reeds Peartree Lane Proadwater Crescent Coralsmead Holwell Road Broadwater Crescent Holwell Road Broadwater Crescent Broadwater Crescent Broadwater Crescent Broadwater Road The Reeds Broadwater Crescent Broadwater Broadwater Crescen</td> <td>Dropped Kerb Dropped Kerb Unclassified Uncla</td> <td>0 0 0 0 0 0 0 0 0 0 0 0 0 0</td> <td></td> <td>5.166975 6.968246 3.935557 14.741568 8.386107 75.644184 28.498789 10.989074 28.408341 4.642512 31.332245 21.760346 17.328294 16.088443 65.529718 5.270472 7.88862 6.24561 7.659326 6.034385 4.680395 17.142722 3.296946 2.778776 4.205916 3.365767 3.013738 10.946948 31.43013 32.20929 5.727128 16.776941 15.569699 3.178751 6.639626</td>	yn Garden City yn Garden City	The Reeds The Reeds Peartree Lane Proadwater Crescent Coralsmead Holwell Road Broadwater Crescent Holwell Road Broadwater Crescent Broadwater Crescent Broadwater Crescent Broadwater Road The Reeds Broadwater Crescent Broadwater Broadwater Crescen	Dropped Kerb Dropped Kerb Unclassified Uncla	0 0 0 0 0 0 0 0 0 0 0 0 0 0		5.166975 6.968246 3.935557 14.741568 8.386107 75.644184 28.498789 10.989074 28.408341 4.642512 31.332245 21.760346 17.328294 16.088443 65.529718 5.270472 7.88862 6.24561 7.659326 6.034385 4.680395 17.142722 3.296946 2.778776 4.205916 3.365767 3.013738 10.946948 31.43013 32.20929 5.727128 16.776941 15.569699 3.178751 6.639626
4027 Welwyn 4028 Welwyn 4029 Welwyn 4021 Welwyn 4023 Welwyn 4031 Welwyn 4031 Welwyn 4032 Welwyn 4033 Welwyn 4034 Welwyn 4035 Welwyn 4036 Welwyn 4037 Welwyn 4038 Welwyn 4039 Welwyn 4040 Welwyn 4041 Welwyn 4042 Welwyn 4043 Welwyn 4044 Welwyn 4045 Welwyn 4046 Welwyn 4051 Welwyn 4052 Welwyn 4053 Welwyn 4054 Welwyn 4055 Welwyn 4056 Welwyn 4057 Welwyn 4058 Welwyn 4059 Welwyn 4050 <td>yn Garden City yn Garden City</td> <td>The Reeds The Reeds Peartree Lane Proadwater Crescent Graismead Holwell Road Broadwater Crescent Holwell Road Broadwater Crescent Broadwater Crescent Crescent Broadwater Crescent Broadwater Crescent Broadwater Road The Reeds T</td> <td>Dropped Kerb Dropped Kerb Unclassified Uncla</td> <td>0 0 0 0 0 0 0 0 0 0 0 0 0 0</td> <td></td> <td>5.166975 6.968246 3.935557 14.741568 8.386107 75.644184 28.498789 10.989074 28.408341 4.642512 31.332245 21.760346 17.328294 16.088443 65.529718 5.270472 7.88862 6.24561 7.659326 6.034385 4.680395 17.142722 3.296946 2.778776 4.205916 3.365767 3.013738 10.946948 31.43013 32.20929 5.727128 16.776941 15.569699 3.178751 6.639626</td>	yn Garden City yn Garden City	The Reeds The Reeds Peartree Lane Proadwater Crescent Graismead Holwell Road Broadwater Crescent Holwell Road Broadwater Crescent Broadwater Crescent Crescent Broadwater Crescent Broadwater Crescent Broadwater Road The Reeds T	Dropped Kerb Dropped Kerb Unclassified Uncla	0 0 0 0 0 0 0 0 0 0 0 0 0 0		5.166975 6.968246 3.935557 14.741568 8.386107 75.644184 28.498789 10.989074 28.408341 4.642512 31.332245 21.760346 17.328294 16.088443 65.529718 5.270472 7.88862 6.24561 7.659326 6.034385 4.680395 17.142722 3.296946 2.778776 4.205916 3.365767 3.013738 10.946948 31.43013 32.20929 5.727128 16.776941 15.569699 3.178751 6.639626
4027 Welwyn 4028 Welwy 4028 Welwy 4029 Welwy 4030 Welwy 4031 Welwy 4032 Welwy 4033 Welwy 4034 Welwy 4035 Welwy 4034 Welwy 4035 Welwy 4038 Welwy 4039 Welwy 4031 Welwy 4032 Welwy 4033 Welwy 4043 Welwy 4044 Welwy 4045 Welwy 4046 Welwy 4051 Welwy 4052 Welwy 4053 Welwy 4054 Welwy 4055 Welwy 4054 Welwy 4055 Welwy 4056 Welwy 4057 Welwy 4058 Welwy 4059 Welwy <	yn Garden City yn Garden City	The Reeds The Reeds Peartree Lane Proadwater Crescent Foradwater Crescent Holwell Road Bedwell Close Broadwater Crescent Broadwater Road Edgars Court Broadwater Crescent By The Mount By The Mou	Dropped Kerb Dropped Kerb Dropped Kerb Unclassified	0 0 0 0 0 0 0 0 0 0 0 0 0 0		5.166975 6.968246 3.935557 14.741568 8.386107 75.644184 28.498789 10.989074 28.408341 4.642512 31.332245 21.760346 17.328294 16.088443 65.529718 5.270472 7.88862 6.24561 7.659326 6.034385 4.680395 17.142722 3.296946 3.365767 3.013738 10.946948 31.433013 22.20929 5.727128 16.776941 5.69699 3.178751 6.69921 4.496283 6.609536 6.06256
4027 Welwyn 4027 Welwyn 4028 Welwyn 4029 Welwyn 4020 Welwyn 4031 Welwyn 4031 Welwyn 4032 Welwyn 4033 Welwyn 4034 Welwyn 4035 Welwyn 4038 Welwyn 4039 Welwyn 4038 Welwyn 4039 Welwyn 4031 Welwyn 4032 Welwyn 4033 Welwyn 4040 Welwyn 4041 Welwyn 4042 Welwyn 4043 Welwyn 4044 Welwyn 4045 Welwyn 4046 Welwyn 4047 Welwyn 4048 Welwyn 4050 Welwyn 4051 Welwyn 4052 Welwyn 4053 Welwyn 4054 <td>yn Garden City yn Garden City</td> <td>The Reeds The Reeds Peartree Lane Proadwater Crescent Froadwater Crescent Holwell Road Broadwater Crescent Holwell Road Broadwater Crescent By The Mount By The Mount</td> <td>Dropped Kerb Dropped Kerb Dropped Kerb Unclassified Uncla</td> <td>0 0 0 0 0 0 0 0 0 0 0 0 0 0</td> <td></td> <td>5.166975 6.968246 3.93557 14.741568 8.386107 75.64184 28.498789 10.989074 28.408341 4.642512 31.332245 21.760346 17.328294 16.088443 65.529718 5.270472 6.24561 7.659326 6.034385 17.142722 3.296946 2.778776 4.205916 3.365767 3.013738 10.946948 31.433013 22.20929 5.727128 16.776941 5.69699 3.178751 16.60921 4.496289 4.693636 6.06256 7.340049</td>	yn Garden City yn Garden City	The Reeds The Reeds Peartree Lane Proadwater Crescent Froadwater Crescent Holwell Road Broadwater Crescent Holwell Road Broadwater Crescent By The Mount	Dropped Kerb Dropped Kerb Dropped Kerb Unclassified Uncla	0 0 0 0 0 0 0 0 0 0 0 0 0 0		5.166975 6.968246 3.93557 14.741568 8.386107 75.64184 28.498789 10.989074 28.408341 4.642512 31.332245 21.760346 17.328294 16.088443 65.529718 5.270472 6.24561 7.659326 6.034385 17.142722 3.296946 2.778776 4.205916 3.365767 3.013738 10.946948 31.433013 22.20929 5.727128 16.776941 5.69699 3.178751 16.60921 4.496289 4.693636 6.06256 7.340049
4027 Welwyn 4028 Welwyn 4029 Welwyn 4020 Welwyn 4030 Welwyn 4031 Welwyn 4031 Welwyn 4031 Welwyn 4033 Welwyn 4034 Welwyn 4035 Welwyn 4037 Welwyn 4038 Welwyn 4039 Welwyn 4040 Welwyn 4041 Welwyn 4042 Welwyn 4043 Welwyn 4044 Welwyn 4045 Welwyn 4046 Welwyn 4051 Welwyn 4052 Welwyn 4053 Welwyn 4054 Welwyn 4055 Welwyn 4054 Welwyn 4055 Welwyn 4055 Welwyn 4055 Welwyn 4056 Welwyn 4051 <td>yn Garden City yn Garden City</td> <td>The Reeds The Reeds Peartree Lane Proadwater Crescent Foradwater Crescent Holwell Road Bedwell Close Broadwater Crescent Broadwater Road Edgars Court Broadwater Crescent By The Mount By The Mou</td> <td>Dropped Kerb Dropped Kerb Dropped Kerb Unclassified Uncla</td> <td>0 0 0 0 0 0 0 0 0 0 0 0 0 0</td> <td></td> <td>5.166975 6.968246 3.935557 14.741568 8.386107 75.644184 28.498789 10.989074 28.408341 4.642512 31.332245 21.760346 17.328294 16.088443 65.529718 5.270472 7.88862 6.24561 7.659326 6.034385 4.680395 17.142722 3.296946 2.778776 4.205916 3.365767 3.013738 10.946948 31.433013 22.20929 5.727128 16.776941 5.69699 3.178751 6.690921</td>	yn Garden City yn Garden City	The Reeds The Reeds Peartree Lane Proadwater Crescent Foradwater Crescent Holwell Road Bedwell Close Broadwater Crescent Broadwater Road Edgars Court Broadwater Crescent By The Mount By The Mou	Dropped Kerb Dropped Kerb Dropped Kerb Unclassified Uncla	0 0 0 0 0 0 0 0 0 0 0 0 0 0		5.166975 6.968246 3.935557 14.741568 8.386107 75.644184 28.498789 10.989074 28.408341 4.642512 31.332245 21.760346 17.328294 16.088443 65.529718 5.270472 7.88862 6.24561 7.659326 6.034385 4.680395 17.142722 3.296946 2.778776 4.205916 3.365767 3.013738 10.946948 31.433013 22.20929 5.727128 16.776941 5.69699 3.178751 6.690921

4071					
4071	Welwyn Garden City	Broadwater Crescent	Unclassified	1 CALCULATED	6.192255
	Welwyn Garden City	Broadwater Crescent	Unclassified (0	3.915791
	Welwyn Garden City	Coralsmead		2 CALCULATED	14.695629
	, ,				
	Welwyn Garden City	Coralsmead		1 CALCULATED	8.161038
4074	Welwyn Garden City	Coralsmead		1 CALCULATED	7.663841
4075	Welwyn Garden City	Coralsmead	Unclassified	1 CALCULATED	6.088689
4076	Welwyn Garden City	Coralsmead	Unclassified	1 CALCULATED	7.041455
	Welwyn Garden City	Coralsmead		1 CALCULATED	5.840763
				1 CALCULATED	
	Welwyn Garden City	Coralsmead			6.60722
4079	Welwyn Garden City	Coralsmead	Unclassified	1 CALCULATED	8.851939
4080	Welwyn Garden City	Coralsmead	Unclassified	2 CALCULATED	11.833274
	Welwyn Garden City	Coralsmead	Unclassified (0 UNSUITABLE FOR PARKING	7.378327
-					
	Welwyn Garden City	Coralsmead		0 UNSUITABLE FOR PARKING	7.491962
	Welwyn Garden City	Coralsmead		D UNSUITABLE FOR PARKING	7.300033
4084	Welwyn Garden City	Coralsmead	Unclassified (0 UNSUITABLE FOR PARKING	6.629275
	Welwyn Garden City	Coralsmead	Unclassified (0 UNSUITABLE FOR PARKING	8.469951
	Welwyn Garden City	Coralsmead	i	0 UNSUITABLE FOR PARKING	22.421261
	Welwyn Garden City	Coralsmead		1 CALCULATED	5.970856
	Welwyn Garden City	Broadwater Crescent	Unclassified	1 CALCULATED	5.285419
4089	Welwyn Garden City	Broadwater Crescent	Unclassified (D	3.849224
4090	Welwyn Garden City	Broadwater Crescent	Unclassified (0	3.639181
	Welwyn Garden City	Broadwater Crescent		3 CALCULATED	16.08704
	Welwyn Garden City	Broadwater Crescent		0	3.238903
4093	Welwyn Garden City	Broadwater Crescent	Unclassified (0	4.337543
4094	Welwyn Garden City	Broadwater Crescent	Unclassified (0	3.978448
	Welwyn Garden City	Broadwater Crescent		0	3.3838
	Welwyn Garden City			8 CALCULATED	41.134404
		Broadwater Crescent			
-	Welwyn Garden City	Broadwater Crescent		1 CALCULATED	5.768569
	Welwyn Garden City	Athelstan Walk S		D UNSUITABLE FOR PARKING	20.637724
4099	Welwyn Garden City	Broadwater Crescent	Unclassified (0 UNSUITABLE FOR PARKING	8.474249
-	Welwyn Garden City	Athelstan Walk S		4 CALCULATED	22.77178
	Welwyn Garden City	Athelstan Walk S		5 CALCULATED	27.45465
	Welwyn Garden City	Athelstan Walk S		0	3.449839
4103	Welwyn Garden City	Athelstan Walk S	Unclassified (0 UNSUITABLE FOR PARKING	3.114164
4104	Welwyn Garden City	Athelstan Walk S	Unclassified (0 UNSUITABLE FOR PARKING	3.347864
-	Welwyn Garden City	Athelstan Walk S			4.202332
-	Welwyn Garden City	Athelstan Walk S		4 CALCULATED	21.169306
4107	Welwyn Garden City	Athelstan Walk S	Unclassified	2 CALCULATED	10.992615
4108	Welwyn Garden City	Athelstan Walk S	Unclassified (0 UNSUITABLE FOR PARKING	13.601514
4109	Welwyn Garden City	Athelstan Walk S	Unclassified 6	6 CALCULATED	33.696189
	Welwyn Garden City	Athelstan Walk S		1 CALCULATED	7.052205
	Welwyn Garden City	Broadwater Crescent		D UNSUITABLE FOR PARKING	8.864655
4114	Welwyn Garden City	Goblins Green	Unclassified (0	4.155263
4115	Welwyn Garden City	Broadwater Crescent	Unclassified (0 UNSUITABLE FOR PARKING	16.481183
4116	Welwyn Garden City	Broadwater Crescent	Unclassified (0 UNSUITABLE FOR PARKING	3.478414
	Welwyn Garden City	Broadwater Crescent	i	0 UNSUITABLE FOR PARKING	3.736978
	Welwyn Garden City	Broadwater Crescent		0	4.392359
	Welwyn Garden City	Broadwater Crescent	Unclassified (0 UNSUITABLE FOR PARKING	4.203572
4120	Welwyn Garden City	Broadwater Crescent	Unclassified (0 UNSUITABLE FOR PARKING	3.858793
4121	Welwyn Garden City	Broadwater Crescent	Unclassified	3 CALCULATED	19.34572
	Welwyn Garden City	Broadwater Crescent	Unclassified (n	3.80681
-	Welwyn Garden City			1 CALCULATED	
		Broadwater Crescent			5.98842
-	Welwyn Garden City	Broadwater Crescent		0	3.99433
	Welwyn Garden City	Goblins Green		0 UNSUITABLE FOR PARKING	3.89454
4126	Welwyn Garden City	Goblins Green	Unclassified (0 UNSUITABLE FOR PARKING	
	Welwyn Garden City				9.074824
			Unclassified (
	Wolwyn Cardon City	Goblins Green		0 UNSUITABLE FOR PARKING	3.449718
	Welwyn Garden City	Goblins Green Goblins Green	Unclassified (0 UNSUITABLE FOR PARKING 0 UNSUITABLE FOR PARKING	9.074824 3.449718 4.669259
	Welwyn Garden City	Goblins Green Goblins Green Goblins Green	Unclassified (Unclassified (UNSUITABLE FOR PARKING UNSUITABLE FOR PARKING UNSUITABLE FOR PARKING	3.449718 4.669259 3.945461
4130	Welwyn Garden City Welwyn Garden City	Goblins Green Goblins Green Goblins Green Goblins Green	Unclassified (Unclassified (Unclassified (0 UNSUITABLE FOR PARKING DUNSUITABLE FOR PARKING DUNSUITABLE FOR PARKING 1 CALCULATED	3.449718 4.669259 3.945461 6.259373
4130	Welwyn Garden City	Goblins Green Goblins Green Goblins Green	Unclassified (Unclassified (Un	UNSUITABLE FOR PARKING UNSUITABLE FOR PARKING UNSUITABLE FOR PARKING	3.449718 4.669259 3.945461
4130 4131	Welwyn Garden City Welwyn Garden City Welwyn Garden City	Goblins Green Goblins Green Goblins Green Goblins Green Goblins Green	Unclassified (Unclassified (Unclassified) Unclassified (0 UNSUITABLE FOR PARKING DUNSUITABLE FOR PARKING DUNSUITABLE FOR PARKING 1 CALCULATED	3.449718 4.669259 3.945461 6.259373 3.887673
4130 4131 4132	Welwyn Garden City Welwyn Garden City Welwyn Garden City Welwyn Garden City	Goblins Green Goblins Green Goblins Green Goblins Green Goblins Green Goblins Green	Unclassified (Unclassified (Unclassified 2 Unclassified (Unclassified 4	UNSUITABLE FOR PARKING UNSUITABLE FOR PARKING UNSUITABLE FOR PARKING 1 CALCULATED 0 4 CALCULATED	3.449718 4.669259 3.945461 6.259373 3.887673 21.565699
4130 4131 4132 4133	Welwyn Garden City Welwyn Garden City Welwyn Garden City Welwyn Garden City Welwyn Garden City	Goblins Green Goblins Green Goblins Green Goblins Green Goblins Green Goblins Green Goblins Green	Unclassified (Unclassified (Unclas	UNSUITABLE FOR PARKING UNSUITABLE FOR PARKING UNSUITABLE FOR PARKING CALCULATED C CALCULATED CALCULATED 1 CALCULATED 1 CALCULATED	3.449718 4.669259 3.945463 6.259373 3.887673 21.565699 7.376149
4130 4131 4132 4133 4134	Welwyn Garden City Welwyn Garden City Welwyn Garden City Welwyn Garden City Welwyn Garden City Welwyn Garden City	Goblins Green Goblins Green Goblins Green Goblins Green Goblins Green Goblins Green Goblins Green Goblins Green	Unclassified (Unclassified Unclassified Unclassified Unclassified Unclassified Unclassified Unclassified Unclassified Unclassified 2	UNSUITABLE FOR PARKING UNSUITABLE FOR PARKING UNSUITABLE FOR PARKING ICALCULATED ICALCULATED ICALCULATED ICALCULATED ICALCULATED ICALCULATED ICALCULATED	3.449718 4.669259 3.945463 6.259373 3.887673 21.565699 7.376149 12.044018
4130 4131 4132 4133 4134 4134	Welwyn Garden City Welwyn Garden City Welwyn Garden City Welwyn Garden City Welwyn Garden City Welwyn Garden City Welwyn Garden City	Goblins Green Goblins Green Goblins Green Goblins Green Goblins Green Goblins Green Goblins Green Goblins Green	Unclassified (Unclassified (Un	0 UNSUITABLE FOR PARKING 0 UNSUITABLE FOR PARKING 0 UNSUITABLE FOR PARKING 1 CALCULATED 4 CALCULATED 5 CALCULATED 2 CALCULATED 3 CALCULATED 3 CALCULATED	3.449718 4.669259 3.945462 6.259373 3.887673 21.565699 7.376149 12.044018 16.550244
4130 4131 4132 4133 4134 4135 4136	Welwyn Garden City Welwyn Garden City Welwyn Garden City Welwyn Garden City Welwyn Garden City Welwyn Garden City Welwyn Garden City	Goblins Green Goblins Green Goblins Green Goblins Green Goblins Green Goblins Green Goblins Green Goblins Green Goblins Green Goblins Green	Unclassified (Unclassified (Un	0 UNSUITABLE FOR PARKING 0 UNSUITABLE FOR PARKING 1 UNSUITABLE FOR PARKING 1 CALCULATED 4 CALCULATED 1 CALCULATED 2 CALCULATED 2 CALCULATED 3 CALCULATED 3 CALCULATED 0 UNSUITABLE FOR PARKING	3.44971: 4.66925: 3.94546: 6.25937: 3.88767: 21.56569: 7.37614: 12.04401: 16.55024: 3.3566:
4130 4131 4132 4133 4134 4135 4136	Welwyn Garden City Welwyn Garden City Welwyn Garden City Welwyn Garden City Welwyn Garden City Welwyn Garden City Welwyn Garden City	Goblins Green Goblins Green Goblins Green Goblins Green Goblins Green Goblins Green Goblins Green Goblins Green	Unclassified (Unclassified (Un	0 UNSUITABLE FOR PARKING 0 UNSUITABLE FOR PARKING 0 UNSUITABLE FOR PARKING 1 CALCULATED 4 CALCULATED 5 CALCULATED 2 CALCULATED 3 CALCULATED 3 CALCULATED	3.449711 4.669259 3.945463 6.259373 3.887673 21.565699 7.376149 12.044018 16.550244 3.35663
4130 4131 4132 4133 4134 4135 4136 4137	Welwyn Garden City Welwyn Garden City	Goblins Green Goblins Green	Unclassified (Unclassified (Un	UNSUITABLE FOR PARKING UNSUITABLE FOR PARKING 0 0 1 CALCULATED 1 2 CALCULATED 1 2 CALCULATED 1 2 CALCULATED 2 2 CALCULATED 0 UNSUITABLE FOR PARKING 0	3.449711 4.669259 3.94546 6.25937 3.88767 21.56569 7.376149 12.044011 16.550244 3.35666 3.57684
4130 4131 4132 4133 4134 4135 4136 4137 4138	Welwyn Garden City Welwyn Garden City	Goblins Green Goblins Green Creswick Court	Unclassified 0	UNSUITABLE FOR PARKING UNSUITABLE FOR PARKING UNSUITABLE FOR PARKING ICALCULATED IUNSUITABLE FOR PARKING INSUITABLE FOR PARKING	3.449711 4.669259 3.94546 6.25937 21.565699 7.376149 12.044018 16.55024 3.35669 3.57684 7.555014
4130 4131 4132 4133 4134 4135 4136 4137 4138 4139	Welwyn Garden City Welwyn Garden City	Goblins Green Goblins Green Goblins Green Goblins Green Goblins Green Goblins Green Goblins Green Goblins Green Goblins Green Goblins Green Creswick Court	Unclassified (Unclassified (Un	UNSUITABLE FOR PARKING UNSUITABLE FOR PARKING UNSUITABLE FOR PARKING 1 CALCULATED 4 CALCULATED 2 CALCULATED 2 CALCULATED 3 CALCULATED 0 UNSUITABLE FOR PARKING 0 UNSUITABLE FOR PARKING 0 UNSUITABLE FOR PARKING 0 UNSUITABLE FOR PARKING 1 CALCULATED	3.449711 4.66925 3.94546 6.25937 21.56569 7.37614 12.044014 16.55024 3.3566 3.57684 7.325501
4130 4131 4132 4133 4134 4135 4136 4137 4138 4139 4140	Welwyn Garden City Welwyn Garden City	Goblins Green Goblins Green Goblins Green Goblins Green Goblins Green Goblins Green Goblins Green Goblins Green Goblins Green Goblins Green Creswick Court Creswick Court Creswick Court	Unclassified () Unclassified (UNSUITABLE FOR PARKING UNSUITABLE FOR PARKING 0 1 CALCULATED 1 CALCULATED 2 CALCULATED 2 CALCULATED 3 CALCULATED 0 UNSUITABLE FOR PARKING 0 UNSUITABLE FOR PARKING 0 UNSUITABLE FOR PARKING 0 UNSUITABLE FOR PARKING 1 CALCULATED 1 CALCULATED 2 CALCULATED	3.449711 4.66925 3.94546 6.25937 21.56569 7.37614 12.044011 16.55024 3.35664 3.357684 7.355014 7.32759 9.50192
4130 4131 4132 4133 4134 4135 4136 4137 4138 4139 4140 4141	Welwyn Garden City Welwyn Garden City	Goblins Green Goblins Green Goblins Green Goblins Green Goblins Green Goblins Green Goblins Green Goblins Green Goblins Green Goblins Green Creswick Court Creswick Court Creswick Court	Unclassified 0 Unclassified 1 Unclassified 1	UNSUITABLE FOR PARKING UNSUITABLE FOR PARKING UNSUITABLE FOR PARKING ICALCULATED INSUITABLE FOR PARKING INSUITABLE FOR PARKING ICALCULATED	3.449711 4.669255 3.945465 6.25937 21.565699 7.376145 16.55024 3.35665 3.576845 7.3255014 7.3550
4130 4131 4132 4133 4134 4135 4136 4137 4138 4139 4140 4141	Welwyn Garden City Welwyn Garden City	Goblins Green Goblins Green Goblins Green Goblins Green Goblins Green Goblins Green Goblins Green Goblins Green Goblins Green Goblins Green Creswick Court Creswick Court Creswick Court	Unclassified 0 Unclassified 1 Unclassified 1	UNSUITABLE FOR PARKING UNSUITABLE FOR PARKING 0 1 CALCULATED 1 CALCULATED 2 CALCULATED 2 CALCULATED 3 CALCULATED 0 UNSUITABLE FOR PARKING 0 UNSUITABLE FOR PARKING 0 UNSUITABLE FOR PARKING 0 UNSUITABLE FOR PARKING 1 CALCULATED 1 CALCULATED 2 CALCULATED	3.449711 4.66925 3.94546 6.25937 21.56569 7.37614 12.044011 16.55024 3.3566 3.57684 7.35501 7.32759 9.50192
4130 4131 4132 4133 4134 4135 4136 4137 4138 4139 4140 4141 4142	Welwyn Garden City Welwyn Garden City	Goblins Green Goblins Green Goblins Green Goblins Green Goblins Green Goblins Green Goblins Green Goblins Green Goblins Green Goblins Green Creswick Court Creswick Court Creswick Court	Unclassified (1) Unclassified (1) Unclassified (2)	UNSUITABLE FOR PARKING UNSUITABLE FOR PARKING UNSUITABLE FOR PARKING ICALCULATED INSUITABLE FOR PARKING INSUITABLE FOR PARKING ICALCULATED	3.449711 4.66925 3.94546 6.25937 3.88767 21.56569 7.37614 12.04401 16.55024 3.3566 3.57684 7.55501 7.32759 9.50192 69.75552
4130 4131 4132 4133 4134 4135 4136 4137 4138 4139 4149 4141 4142 4143	Welwyn Garden City Welwyn Garden City	Goblins Green Goblins Green Goblins Green Goblins Green Goblins Green Goblins Green Goblins Green Goblins Green Goblins Green Goblins Green Creswick Court Creswick Court Creswick Court Creswick Court Creswick Court Creswick Court Creswick Court	Unclassified (1) Unclassified (1) Unclassified (2)	UNSUITABLE FOR PARKING UNSUITABLE FOR PARKING UNSUITABLE FOR PARKING 1 CALCULATED 4 CALCULATED 2 CALCULATED 2 CALCULATED 3 CALCULATED 0 UNSUITABLE FOR PARKING 0 UNSUITABLE FOR PARKING 0 UNSUITABLE FOR PARKING 1 CALCULATED 2 UNSUITABLE FOR PARKING 1 CALCULATED 2 UNSUITABLE FOR PARKING 0 UNSUITABLE FOR PARKING 1 CALCULATED 3 CALCULATED 0 UNSUITABLE FOR PARKING 0 UNSUITABLE FOR PARKING 0 UNSUITABLE FOR PARKING	3.44971 4.66925 3.94546 6.29337 3.88767 21.56569 7.37614 12.04401 16.55024 3.3566 3.57684 7.55501 7.32759 9.50192 69.75552 69.75552 4.1894 4.1894 5.21115
4130 4131 4132 4133 4134 4135 4136 4137 4138 4139 4140 4141 4142 4143 4144	Welwyn Garden City Welwyn Garden City	Goblins Green Goblins Green Goblins Green Goblins Green Goblins Green Goblins Green Goblins Green Goblins Green Goblins Green Goblins Green Creswick Court Creswick Court Creswick Court Creswick Court Creswick Court Creswick Court Creswick Court Creswick Court Creswick Court Creswick Court	Unclassified ()	UNSUITABLE FOR PARKING UNSUITABLE FOR PARKING 0 1 CALCULATED 1 CALCULATED 2 CALCULATED 2 CALCULATED 3 CALCULATED 0 UNSUITABLE FOR PARKING	3.449711 4.66925 3.94546 6.25937 3.88767 21.56569 7.376144 12.04401 16.55024 3.35664 7.355501 7.355501 7.355501 9.50122 69.75552 4.1894 5.21115
4130 4131 4132 4133 4134 4135 4136 4137 4138 4139 4140 4141 4142 4143 4144	Welwyn Garden City Welwyn Garden City	Goblins Green Goblins Green Goblins Green Goblins Green Goblins Green Goblins Green Goblins Green Goblins Green Goblins Green Goblins Green Creswick Court Creswick Court	Unclassified (1) Unclassified (1) Unclassified (2)	UNSUITABLE FOR PARKING UNSUITABLE FOR PARKING UNSUITABLE FOR PARKING ICALCULATED ICAL	3.44971 4.66925 3.94546 6.2933 3.88767 21.56569 7.37614 12.04401 16.55024 7.37544 7.35501 7.32759 9.50192 6.975552 4.1894 5.21115 3.72348 3.53185
4130 4131 4132 4133 4134 4135 4136 4137 4138 4139 4140 4141 4142 4143 4144 4145 4146	Welwyn Garden City Welwyn Garden City	Goblins Green Goblins Green Goblins Green Goblins Green Goblins Green Goblins Green Goblins Green Goblins Green Goblins Green Goblins Green Creswick Court Creswick Court Goblins Green Goblins Green	Unclassified (1) Unclassified (1) Unclassified (2)	UNSUITABLE FOR PARKING UNSUITABLE FOR PARKING UNSUITABLE FOR PARKING ICALCULATED ICALCULATED CALCULATED ICALCULATED	3.44971 4.66925 3.94546 6.25937 3.88767 21.56569 7.37614 16.55024 3.3566 3.57684 7.32759 9.50192 9.50192 9.50192 9.50192 5.21115 3.72318 3.53185 7.24837
4130 4131 4132 4133 4134 4135 4136 4137 4138 4139 4140 4141 4142 4143 4144 4145 4146	Welwyn Garden City Welwyn Garden City	Goblins Green Goblins Green Goblins Green Goblins Green Goblins Green Goblins Green Goblins Green Goblins Green Goblins Green Goblins Green Creswick Court Creswick Court	Unclassified (1) Unclassified (1) Unclassified (2)	UNSUITABLE FOR PARKING UNSUITABLE FOR PARKING UNSUITABLE FOR PARKING ICALCULATED ICAL	3.449711 4.66925 3.94546 6.29337 3.88767 21.56569 7.37614 16.55024 3.3566 3.57684 7.5501 7.32759 9.50192 69.75552 4.1894 4.1894
4130 4132 4132 4133 4134 4136 4136 4137 4137 4138 4139 4140 4141 4141 4142 4143 4146 4146 4147	Welwyn Garden City Welwyn Garden City	Goblins Green Goblins Green Goblins Green Goblins Green Goblins Green Goblins Green Goblins Green Goblins Green Goblins Green Goblins Green Creswick Court Creswick Court Goblins Green Goblins Green	Unclassified (1) Unclassified (1) Unclassified (2)	UNSUITABLE FOR PARKING UNSUITABLE FOR PARKING UNSUITABLE FOR PARKING ICALCULATED ICALCULATED CALCULATED ICALCULATED	3.44971 4.66925 3.94546 6.25937 3.88767 21.56569 7.37614 16.55024 3.3566 3.57684 7.32759 9.50192 9.50192 9.50192 9.50192 5.21115 3.72318 3.53185 7.24837
4130 4131 4132 4133 4134 4135 4136 4136 4137 4138 4139 4140 4141 4142 4143 4144 4145 4146 4147 4148	Welwyn Garden City Welwyn Garden City	Goblins Green Goblins Green Goblins Green Goblins Green Goblins Green Goblins Green Goblins Green Goblins Green Goblins Green Creswick Court Creswick Court Creswick Court Creswick Court Creswick Court Creswick Court Creswick Court Creswick Court Goblins Green Goblins Green Goblins Green Edgars Court Broadwater Crescent	Unclassified (1) Unclassified (1) Unclassified (2)	UNSUITABLE FOR PARKING UNSUITABLE FOR PARKING INSUITABLE FOR PARKING ICALCULATED ICAL	3.44971 4.66925 3.94546 6.25937 3.88767 21.56569 7.37614 12.04401 16.55024 7.37544 7.355501 7.3755501 7.32759 9.50192 9.50192 9.50192 9.51192 5.21115 3.73188 3.53185 7.24837 20.2833 48.0758
4130 4131 4132 4133 4134 4135 4136 4137 4138 4139 4140 4141 4142 4143 4144 4145 4146 4147 4148 4149	Welwyn Garden City Welwyn Garden City	Goblins Green Goblins Green Goblins Green Goblins Green Goblins Green Goblins Green Goblins Green Goblins Green Goblins Green Creswick Court Creswick Court Goblins Green Edgars Court Broadwater Crescent	Unclassified (1) Unclassified (2)	UNSUITABLE FOR PARKING UNSUITABLE FOR PARKING INSUITABLE FOR PARKING ICALCULATED IUNSUITABLE FOR PARKING IUNSUITABLE FOR PARKING IUNSUITABLE FOR PARKING ICALCULATED ICALCULATED ICALCULATED IUNSUITABLE FOR PARKING IUNSUITABLE FOR PARKING ICALCULATED IUNSUITABLE FOR PARKING ICALCULATED IUNSUITABLE FOR PARKING IUNSUITABLE FOR PARKING	3.44971 4.66925 3.94546 6.2937 3.88767 21.56569 7.37614 16.55024 3.3566 7.37614 7.375501 7.32759 9.50192 69.75552 4.1894 5.21115 13.72318 3.53185 7.24837 20.2833 48.0758 18.16148
4130 4132 4133 4134 4135 4136 4136 4136 4137 4137 4138 4139 4140 4141 4141 4142 4143 4146 4147 4146 4147 4148 4149 4149 4150	Welwyn Garden City Welwyn Garden City	Goblins Green Goblins Green Creswick Court Creswick Court Broadwater Crescent Broadwater Crescent	Unclassified (1) Unclassified (1) Unclassified (2)	UNSUITABLE FOR PARKING UNSUITABLE FOR PARKING INSUITABLE FOR PARKING ICALCULATED INSUITABLE FOR PARKING INSUITABLE FOR PARKING <td>3.44971 4.66925 3.94546 6.25937 3.88767 21.56569 7.37614 12.04401 16.55024 3.357684 7.35758 3.357684 7.55501 7.37759 9.50122 69.75552 4.1894 5.21115 13.72318 3.53185 7.24837 20.2833 48.0758 48.16148 5.35766</td>	3.44971 4.66925 3.94546 6.25937 3.88767 21.56569 7.37614 12.04401 16.55024 3.357684 7.35758 3.357684 7.55501 7.37759 9.50122 69.75552 4.1894 5.21115 13.72318 3.53185 7.24837 20.2833 48.0758 48.16148 5.35766
4130 4131 4132 4133 4133 4134 4135 4136 4137 4138 4139 4140 4141 4141 4142 4143 4144 4145 4146 4147 4148 4149 4151	Welwyn Garden City Welwyn Garden City	Goblins Green Goblins Green Goblins Green Goblins Green Goblins Green Goblins Green Goblins Green Goblins Green Goblins Green Creswick Court Creswick Court Goblins Green Edgars Court Broadwater Crescent	Unclassified 0	UNSUITABLE FOR PARKING UNSUITABLE FOR PARKING 0 1 CALCULATED 2 4 CALCULATED 2 2 CALCULATED 3 CALCULATED 3 CALCULATED 0 0 UNSUITABLE FOR PARKING 0 UNSUTABLE FOR PARKING 0 UNSUTABLE FOR PARKING 0 UNSUTABLE FOR PARKING <td>3.44971 4.66925 3.94546 6.25937 3.88767 21.56569 7.37614 12.04401 16.55024 3.35764 7.375501 7.32759 9.50122 69.75552 4.1894 5.21115 3.72318 3.53185 7.24837 7.25959 7.25159 7.5559 7.25159 7.2</td>	3.44971 4.66925 3.94546 6.25937 3.88767 21.56569 7.37614 12.04401 16.55024 3.35764 7.375501 7.32759 9.50122 69.75552 4.1894 5.21115 3.72318 3.53185 7.24837 7.25959 7.25159 7.5559 7.25159 7.2
4130 4131 4132 4133 4133 4134 4135 4136 4137 4138 4139 4140 4141 4141 4142 4143 4144 4145 4146 4147 4148 4149 4151	Welwyn Garden City Welwyn Garden City	Goblins Green Goblins Green Creswick Court Creswick Court Broadwater Crescent Broadwater Crescent	Unclassified 0	UNSUITABLE FOR PARKING UNSUITABLE FOR PARKING INSUITABLE FOR PARKING ICALCULATED INSUITABLE FOR PARKING INSUITABLE FOR PARKING <td>3.44971 4.66925 3.94546 6.25937 3.88767 21.56569 7.37614 12.04401 16.55024 3.3566 3.357684 7.35758 9.5012 9.5012 9.5012 9.5012 9.5012 9.5552 4.1894 5.21115 13.72318 3.53185 7.24837 20.2833 48.0758 18.16148 5.35766</td>	3.44971 4.66925 3.94546 6.25937 3.88767 21.56569 7.37614 12.04401 16.55024 3.3566 3.357684 7.35758 9.5012 9.5012 9.5012 9.5012 9.5012 9.5552 4.1894 5.21115 13.72318 3.53185 7.24837 20.2833 48.0758 18.16148 5.35766
4130 4131 4132 4133 4134 4135 4136 4136 4137 4138 4139 4140 4141 4142 4143 4144 4145 4144 4145 4149 4150	Welwyn Garden City Welwyn Garden City	Goblins Green Goblins Green Goblins Green Goblins Green Goblins Green Goblins Green Goblins Green Goblins Green Goblins Green Goblins Green Creswick Court Creswick Court Creswick Court Creswick Court Creswick Court Creswick Court Creswick Court Creswick Court Creswick Court Goblins Green Edgars Court Broadwater Crescent Broadwater Crescent Broadwater Crescent	Unclassified (1) Unclassified (1) Unclassified (2)	UNSUITABLE FOR PARKING UNSUITABLE FOR PARKING INSUITABLE FOR PARKING ICALCULATED ICAL	3.44971 4.66925 3.94546 6.25937 3.88767 21.56569 7.37614 12.04401 16.55024 7.37514 12.04401 16.55024 7.35764 7.357501 7.32759 9.75550 7.32759 9.75552 4.1894 5.21115 3.73318 3.53185 7.24837 20.2833 48.0758 18.16148 5.35796 9.15017 3.86693
4130 4132 4133 4134 4135 4136 4136 4137 4138 4139 4140 4141 4142 4143 4144 4145 4146 4147 4147 4148 4149 4150 4151	Welwyn Garden City Welwyn Garden City	Goblins Green Goblins Green Goblins Green Goblins Green Goblins Green Goblins Green Goblins Green Goblins Green Goblins Green Creswick Court Creswick Court Broadwater Crescent Broadwater Crescent Broadwater Crescent Broadwater Crescent Broadwater Crescent	Unclassified () Unclassified	UNSUITABLE FOR PARKING UNSUITABLE FOR PARKING O OUNSUITABLE FOR PARKING CALCULATED CALCULATED CALCULATED CALCULATED CALCULATED CALCULATED CALCULATED CALCULATED CALCULATED O UNSUITABLE FOR PARKING 0 UINSUITABLE FOR PARKING 1 CALCULATED 1 CALCULATED 1 CALCULATED 1 CALCULATED 0 UNSUITABLE FOR PARKING 0	3.44971 4.66925 3.94546 6.25937 3.88767 21.56569 7.37614 12.04401 16.55024 3.357684 7.357684 7.35759 9.50192 69.75552 4.1894 5.21115 13.72318 3.53185 5.21115 13.72318 3.53185 5.2115 13.72318 3.53786 9.15017 3.86693 6.49509
4130 4132 4132 4133 4134 4135 4136 4137 4137 4138 4139 4140 4141 4141 4142 4143 4144 4145 4146 4147 4148 4149 4151 4151 4151	Welwyn Garden City Welwyn Garden City	Goblins Green Goblins Green Creswick Court Creswick Court Broadwater Crescent Broadwater Crescent Broadwater Crescent Broadwater Crescent Broadwater Crescent	Unclassified 0	UNSUITABLE FOR PARKING UNSUITABLE FOR PARKING O UNSUITABLE FOR PARKING 1 CALCULATED 1 CALCULATED 2 CALCULATED 2 CALCULATED 3 CALCULATED 0 UNSUITABLE FOR PARKING	3.44971 4.66925 3.94546 6.25937 3.88767 21.56569 7.37614 12.04401 16.55024 7.37614 12.04401 16.55024 7.37568 3.357684 7.32759 9.50122 69.75552 69.75552 69.75552 69.75552 69.75552 69.75552 69.75552 69.75552 69.75552 69.75552 69.75552 69.75552 69.75552 69.75552 69.75552 69.75552 7.24837 7.2599 7.2599 7.2599 7.2599 7.2599 7.2599 7.35599 7.24837 7.24827 7.24877 7.24877 7.248777 7.248777 7.24
4130 4131 4132 4133 4133 4134 4135 4136 4136 4137 4138 4139 4140 4141 4141 4142 4143 4144 4145 4146 4147 4148 4149 4155	Welwyn Garden City Welwyn Garden City	Goblins Green Goblins Green Goblins Green Goblins Green Goblins Green Goblins Green Goblins Green Goblins Green Goblins Green Goblins Green Creswick Court Creswick Court Creswick Court Creswick Court Creswick Court Creswick Court Creswick Court Creswick Court Goblins Green Goblins Green Edgars Court Broadwater Crescent Broadwater Crescent Broadwater Crescent Broadwater Crescent Broadwater Crescent Broadwater Crescent Broadwater Crescent Broadwater Crescent	Unclassified (1) Unclassified (1) Unclassified (2)	UNSUITABLE FOR PARKING UNSUITABLE FOR PARKING INSUITABLE FOR PARKING ICALCULATED INSUITABLE FOR PARKING ICALCULATED IUNSUITABLE FOR PARKING IUNSUITABLE FOR PARKI	3.44971 4.66925 3.94546 6.25937 3.88767 21.56569 7.37614 12.04401 16.55024 3.35666 3.57684 7.35591 9.50192 69.75552 70.75552 70.75575 70.75575 70.755757 70.755757 70.7557757 70.7557757 70.7557777777777
4130 4131 4132 4133 4133 4134 4135 4136 4136 4137 4138 4139 4140 4141 4141 4142 4143 4144 4145 4146 4147 4148 4149 4155	Welwyn Garden City Welwyn Garden City	Goblins Green Goblins Green Creswick Court Creswick Court Broadwater Crescent Broadwater Crescent Broadwater Crescent Broadwater Crescent Broadwater Crescent	Unclassified (1) Unclassified (1) Unclassified (2)	UNSUITABLE FOR PARKING UNSUITABLE FOR PARKING INSUITABLE FOR PARKING ICALCULATED ICAL	3.44971 4.66925 3.94546 6.25937 3.88767 21.56569 7.37614 3.85764 7.35014 7.35014 7.350192 6.975552 4.1894 5.21115 3.73348 3.53185 7.24837 20.2833 48.0758 18.16148 5.35796 9.15017 3.86693 6.49509 4.2026 3.74582 4.63047
4130 4131 4132 4133 4133 4134 4135 4136 4137 4138 4139 4140 4141 4142 4143 4144 4145 4146 4147 4147 4148 4149 4150 4150 4155 4155 4155	Welwyn Garden City Welwyn Garden City	Goblins Green Goblins Green Goblins Green Goblins Green Goblins Green Goblins Green Goblins Green Goblins Green Goblins Green Goblins Green Creswick Court Creswick Court Creswick Court Creswick Court Creswick Court Creswick Court Creswick Court Creswick Court Goblins Green Goblins Green Edgars Court Broadwater Crescent Broadwater Crescent Broadwater Crescent Broadwater Crescent Broadwater Crescent Broadwater Crescent Broadwater Crescent Broadwater Crescent	Unclassified (1) Unclassified (1) Unclassified (2)	UNSUITABLE FOR PARKING UNSUITABLE FOR PARKING INSUITABLE FOR PARKING ICALCULATED INSUITABLE FOR PARKING ICALCULATED IUNSUITABLE FOR PARKING IUNSUITABLE FOR PARKI	3.44971 4.66925 3.94546 6.25937 3.88767 21.56569 7.37614 12.04401 16.55024 3.35664 7.357684 7.35501 7.32759 9.50122 69.75552 69.75552 69.75552 69.75552 69.75552 69.75552 69.75552 69.75552 69.75552 69.75552 69.75552 69.75552 69.75552 69.75552 69.75552 69.75552 69.75552 69.75552 7.24837 7.24837 7.24837 7.24837 7.20833 8.816148 5.35796 9.15017 9.15017 9.15017
4130 4132 4133 4134 4135 4136 4136 4137 4138 4139 4140 4141 4141 4142 4143 4144 4144 4144 4145 4146 4147 4148 4149 4150 4155 4156 4157	Welwyn Garden City Welwyn Garden City	Goblins Green Goblins Green Creswick Court Creswick Court Broadwater Crescent Broadwater Crescent	Unclassified (1) Unclassified (1) Unclassified (2)	UNSUITABLE FOR PARKING UNSUITABLE FOR PARKING INSUITABLE FOR PARKING ICALCULATED INSUITABLE FOR PARKING INSUITABLE FOR PARKING <tr< td=""><td>3.44971 4.66925 3.94546 6.25937 3.88767 21.56569 7.37614 12.04401 16.55024 3.3566 3.357684 7.35758 4.1894 5.21115 13.72318 3.53185 7.24837 20.2833 48.0758 18.16148 5.35796 9.15017 3.86693 6.45509 4.22026 3.74582 3.74582</td></tr<>	3.44971 4.66925 3.94546 6.25937 3.88767 21.56569 7.37614 12.04401 16.55024 3.3566 3.357684 7.35758 4.1894 5.21115 13.72318 3.53185 7.24837 20.2833 48.0758 18.16148 5.35796 9.15017 3.86693 6.45509 4.22026 3.74582 3.74582
4130 4132 4133 4133 4134 4135 4136 4137 4136 4137 4138 4139 4140 4141 4141 4142 4143 4144 4145 4146 4147 4148 4149 4155 4155 4155 4155 4155	Welwyn Garden City Welwyn Garden City	Goblins Green Goblins Green Goblins Green Goblins Green Goblins Green Goblins Green Goblins Green Goblins Green Goblins Green Goblins Green Creswick Court Creswick Court Broadwater Crescent Broadwater Crescent	Unclassified () Unclassified	UNSUITABLE FOR PARKING UNSUITABLE FOR PARKING 1 CALCULATED 1 CALCULATED 2 CALCULATED 2 CALCULATED 3 CALCULATED 2 CALCULATED 0 UNSUITABLE FOR PARKING 0 UNSUITABLE FOR PARKING </td <td>3.44971 4.66925 3.94546 6.25937 3.88767 21.56569 7.37614 12.04401 16.55024 3.35664 7.357684 7.35550 69.75552 7.24837 7.248</td>	3.44971 4.66925 3.94546 6.25937 3.88767 21.56569 7.37614 12.04401 16.55024 3.35664 7.357684 7.35550 69.75552 7.24837 7.248
4130 4131 4132 4133 4133 4134 4135 4136 4137 4138 4139 4140 4141 4142 4143 4144 4145 4144 4145 4146 4147 4147 4148 4149 4150 4155 4155 4156 4157 4158	Welwyn Garden City Welwyn Garden City	Goblins Green Goblins Green Goblins Green Goblins Green Goblins Green Goblins Green Goblins Green Goblins Green Goblins Green Goblins Green Creswick Court Creswick Court Creswick Court Creswick Court Creswick Court Creswick Court Creswick Court Creswick Court Creswick Court Goblins Green Edgars Court Broadwater Crescent Broadwater Crescent	Unclassified (1) Unclassified (1) Unclassified (2)	UNSUITABLE FOR PARKING UNSUITABLE FOR PARKING INSUITABLE FOR PARKING ICALCULATED ICAL	3.44971 4.66925 3.94546 6.25937 3.88767 21.56569 7.37614 12.04401 16.55024 3.35664 7.3575501 7.375501 7.32759 9.50192 69.75552 4.1894 5.21115 3.57364 9.50192 69.75552 4.1894 5.21115 3.72348 3.53185 7.24837 20.2833 48.0758 18.16148 5.35796 9.15017 3.86693 6.49509 4.22026 3.754582 4.63047 13.97802 3.75553 3.66094
$\begin{array}{c} 4130\\ 4130\\ 4131\\ 4132\\ 4133\\ 4134\\ 4135\\ 4136\\ 4137\\ 4138\\ 4139\\ 4140\\ 4141\\ 4142\\ 4142\\ 4143\\ 4144\\ 4144\\ 4144\\ 4144\\ 4145\\ 4149\\ 4150\\ 4151\\ 4155\\ 4156\\ 4155\\ 4155\\ 4156\\ 4157\\ 4158\\ 4159\\ 4160\\ 4159\\ 4160\\ 4159\\ 4160\\ 4159\\ 4160\\ 4150\\$	Welwyn Garden City Welwyn Garden City	Goblins Green Goblins Green Creswick Court Creswick Court Broadwater Crescent Broadwater Crescent Broadwa	Unclassified (1) Unclassified (1) Unclassified (2)	UNSUITABLE FOR PARKING UNSUITABLE FOR PARKING INSUITABLE FOR PARKING ICALCULATED INSUITABLE FOR PARKING INSUITABLE FOR PARKING IUNSUITABLE FOR PARKING<	3.44971 4.66925 3.94546 6.25937 3.88767 21.56569 7.37614 12.04401 16.55024 3.357684 7.357684 7.55501 7.37518 3.357684 7.55501 9.75552 4.1894 5.21115 13.72318 3.53185 7.24837 20.2833 48.16144 5.35796 9.15017 3.86693 6.49509 4.22026 3.74582 4.63047 13.97802 3.75553 3.66994 4.63047 13.97802 3.75553
$\begin{array}{c} 4130\\ 4130\\ 4131\\ 4132\\ 4133\\ 4134\\ 4135\\ 4136\\ 4137\\ 4138\\ 4139\\ 4140\\ 4141\\ 4142\\ 4142\\ 4143\\ 4144\\ 4144\\ 4144\\ 4144\\ 4145\\ 4149\\ 4150\\ 4151\\ 4155\\ 4156\\ 4155\\ 4155\\ 4156\\ 4157\\ 4158\\ 4159\\ 4160\\ 4159\\ 4160\\ 4159\\ 4160\\ 4159\\ 4160\\ 4150\\$	Welwyn Garden City Welwyn Garden City	Goblins Green Goblins Green Goblins Green Goblins Green Goblins Green Goblins Green Goblins Green Goblins Green Goblins Green Goblins Green Creswick Court Creswick Court Creswick Court Creswick Court Creswick Court Creswick Court Creswick Court Creswick Court Creswick Court Goblins Green Edgars Court Broadwater Crescent Broadwater Crescent	Unclassified (1) Unclassified (1) Unclassified (2)	UNSUITABLE FOR PARKING UNSUITABLE FOR PARKING INSUITABLE FOR PARKING ICALCULATED ICAL	3.44971 4.66925 3.94546 6.25937 3.88767 21.56569 7.37614 12.04401 16.55024 3.35664 7.3575501 7.375501 7.32759 9.50192 69.75552 4.1894 5.21115 3.57364 9.50192 69.75552 4.1894 5.21115 3.72348 3.53185 7.24837 20.2833 48.0758 18.16148 5.35796 9.15017 3.86693 6.49509 4.22026 3.754582 4.63047 13.97802 3.75553 3.66094
4130 4132 4133 4134 4135 4136 4136 4137 4137 4138 4139 4140 4141 4141 4142 4143 4144 4145 4146 4147 4148 4149 4150 4155 4155 4155 4155 4156 4157 4158 4159 4150 4159 4150 4159 4150 4159 4159 4159 4159 4159 4159 4159 4159	Welwyn Garden City Welwyn Garden City	Goblins Green Goblins Green Creswick Court Creswick Court Broadwater Crescent Broadwater C	Unclassified () Unclassified	UNSUITABLE FOR PARKING UNSUITABLE FOR PARKING INSUITABLE FOR PARKING ICALCULATED INSUITABLE FOR PARKING INSUITABLE FOR PARKING IUNSUITABLE FOR PARKING<	3.44971 4.66925 3.94546 6.25937 3.88767 21.56569 7.37614 12.0400 16.55024 3.357684 7.357684 7.357684 7.35759 9.50192 69.75552 4.1894 5.21115 13.72318 3.53185 7.24837 20.2833 48.16148 5.35796 9.15017 3.86693 6.45509 4.22026 3.74582 3.75553 3.75553 3.645909 4.237553 3.66994 4.63047 13.97802 3.75553 3.66994 4.63047 13.97802 3.75553 3.66994 4.63047 13.97802 3.75553 3.66994 4.63047 13.97802 3.75553 3.66994 4.63047 13.97802 3.75553 3.66994 4.63047 13.97802 3.75553 3.66994 4.63047 13.97802 3.75553 3.66994 4.63047 3.66994 4.63047 3.66994 4.63047 3.75553 3.66994 4.63047 3.75553 3.66994 3.75553 3.66994 3.75553 3.75555555555
4130 4131 4132 4133 4133 4134 4135 4136 4136 4137 4138 4139 4140 4141 4141 4142 4143 4144 4145 4146 4155 4155 4155 4155 4155	Welwyn Garden City Welwyn Garden City	Goblins Green Goblins Green Creswick Court Creswick Court Broadwater Crescent Broadwater Crescent Broadwa	Unclassified (1) Unclassified (1) Unclassified (2)	UNSUITABLE FOR PARKING UNSUITABLE FOR PARKING 1 CALCULATED 1 CALCULATED 2 CALCULATED 2 CALCULATED 3 CALCULATED 2 CALCULATED 0 UNSUITABLE FOR PARKING 1 CALCULATED 0 UNSUITABLE FOR PARKING	3.44971 4.66925 3.94546 6.25937 3.88767 21.56569 7.37614 12.04401 16.55024 7.37514 7.37559 9.50122 69.75552 4.1894 7.35318 7.24837 3.5559 3.75553 3.75553 3.66094 4.55559 3.75553 3.66094 4.55559 3.75553 3.66094 4.55559 3.75553 3.66094 3.75553 3.66094 3.75553 3.66094 3.732555 3.742557 3.75553 3.66094 4.55559 3.75553 3.66094 4.55559 3.75553 3.66094 3.75553 3.66094 3.732555 3.75559 3.7559

	Welwyn Garden City	Broadwater Crescent		0 UNSUITABLE FOR PARKING	5.560737
	Welwyn Garden City	Athelstan Walk N		5 CALCULATED	26.774815
	Welwyn Garden City	Athelstan Walk N		0 UNSUITABLE FOR PARKING	21.846208
	Welwyn Garden City	Athelstan Walk N		3 CALCULATED	18.241297
	Welwyn Garden City	Athelstan Walk N		0 UNSUITABLE FOR PARKING	4.660084
	Welwyn Garden City Welwyn Garden City	Athelstan Walk N Athelstan Walk N		0	3.129931 3.877924
	Welwyn Garden City	Athelstan Walk N		0 UNSUITABLE FOR PARKING	4.499499
	Welwyn Garden City	Atheistan Walk N		2 CALCULATED	13.829714
	Welwyn Garden City	Atheistan Walk N		2 CALCULATED	10.111564
	Welwyn Garden City	Athelstan Walk N		1 CALCULATED	9.998284
	Welwyn Garden City	Atheistan Walk N		1 CALCULATED	9.520152
	Welwyn Garden City	Athelstan Walk N		1 CALCULATED	9.580685
	Welwyn Garden City	Athelstan Walk N		0 UNSUITABLE FOR PARKING	4.439192
	Welwyn Garden City	Broadwater Crescent		1 CALCULATED	8.072655
	Welwyn Garden City	Broadwater Crescent		1 CALCULATED	6.586321
	Welwyn Garden City	Broadwater Road		4 CALCULATED	72.138468
	Welwyn Garden City	Broadwater Road		1 CALCULATED	5.112776
	Welwyn Garden City	Holwell Road		3 CALCULATED	16.527261
	Welwyn Garden City	Peartree Court		0 UNSUITABLE FOR PARKING	30.666073
	Welwyn Garden City	Holwell Road	Unclassified	2 CALCULATED	12.748309
	Welwyn Garden City	Peartree Lane	Unclassified	3 CALCULATED	18.110782
	Welwyn Garden City	Peartree Lane	Unclassified	1 CALCULATED	8.500202
4189	Welwyn Garden City	The Spinney	Unclassified	5 CALCULATED	25.356195
4190	Welwyn Garden City	The Spinney	Unclassified	3 CALCULATED	15.617674
4191	Welwyn Garden City	The Spinney	Unclassified	0	3.832048
4192	Welwyn Garden City	The Spinney		1 CALCULATED	9.565769
	Welwyn Garden City	The Spinney	Unclassified	0 UNSUITABLE FOR PARKING	36.033388
	Welwyn Garden City	Peartree Lane		2 CALCULATED	61.794605
	Welwyn Garden City	Peartree Lane		0	3.976565
	Welwyn Garden City	Peartree Lane		0	4.737668
	Welwyn Garden City	Peartree Lane		1 CALCULATED	9.051911
	Welwyn Garden City	Well Garth		0 UNSUITABLE FOR PARKING	25.53288
	Welwyn Garden City	Well Garth		0 UNSUITABLE FOR PARKING	15.36276
	Welwyn Garden City	Well Garth		6 CALCULATED	30.32885
	Welwyn Garden City	Well Garth		3 CALCULATED	15.418292
-	Welwyn Garden City	Well Garth		1 CALCULATED	5.728353
	Welwyn Garden City	Well Garth		0	4.691726
	Welwyn Garden City	Well Garth		0	3.835057
	Welwyn Garden City	Well Garth		0	4.589269
	Welwyn Garden City	Well Garth		5 CALCULATED	25.372288
	Welwyn Garden City	Peartree Lane		1 CALCULATED	9.313341
	Welwyn Garden City	Peartree Lane		3 CALCULATED	19.521659
	Welwyn Garden City	Bedwell Close		2 CALCULATED	11.193202
	Welwyn Garden City	Bedwell Close		6 CALCULATED	32.099801
	Welwyn Garden City	Bedwell Close		1 CALCULATED	9.09626
	Welwyn Garden City	Bedwell Close		0	3.924125
	Welwyn Garden City	Bedwell Close		0	3.7604
	Welwyn Garden City Welwyn Garden City	Bedwell Close Bedwell Close		4 CALCULATED	4.596781
	Welwyn Garden City	Peartree Lane		1 CALCULATED	9.439144
	Welwyn Garden City	Peartree Lane		1 CALCULATED	6.535322
	Welwyn Garden City	Peartree Lane		5 CALCULATED	28.420312
	Welwyn Garden City	Pond Croft		0 UNSUITABLE FOR PARKING	11.492283
	Welwyn Garden City	Pond Croft		0 UNSUITABLE FOR PARKING	4.198729
	Welwyn Garden City	Pond Croft		0 UNSUITABLE FOR PARKING	28.545773
	Welwyn Garden City	Pond Croft		0 CALCULATED	50.408074
	Welwyn Garden City	Pond Croft		9 CALCULATED	49.196644
	Welwyn Garden City	Pond Croft		0 UNSUITABLE FOR PARKING	27.322106
	Welwyn Garden City	Pond Croft		1 CALCULATED	5.582467
	Welwyn Garden City	Pond Croft		2 CALCULATED	11.514722
	Welwyn Garden City	Peartree Lane		5 CALCULATED	26.392082
	Welwyn Garden City	Peartree Lane		0	3.488618
	Welwyn Garden City	Peartree Lane		0	3.717872
	Welwyn Garden City	Peartree Lane		3 CALCULATED	17.744841
	Welwyn Garden City	Holwell Road		0 UNSUITABLE FOR PARKING	31.171201
	Welwyn Garden City	Holwell Road		0 UNSUITABLE FOR PARKING	7.409366
	Welwyn Garden City	The Reeds		2 CALCULATED	11.487119
	Welwyn Garden City	The Reeds		4 CALCULATED	21.161537
	Welwyn Garden City	Coralsmead		3 CALCULATED	16.178464
	Welwyn Garden City	Holwell Road		4 CALCULATED	20.049705
	Welwyn Garden City	Holwell Road		1 CALCULATED	7.452359
	Welwyn Garden City	Holwell Road		0	4.293686
	Welwyn Garden City	Holwell Road		0	4.135316
	Welwyn Garden City	Holwell Road		1 CALCULATED	8.01123
	Welwyn Garden City	Peartree Court		4 CALCULATED	21.983303
	Welwyn Garden City	Peartree Court		2 CALCULATED	12.176179
	Welwyn Garden City	Peartree Court		0	4.3553
	Welwyn Garden City	Peartree Court			4.527154
	Welwyn Garden City	Peartree Court		6 CALCULATED	33.09308
	Welwyn Garden City	Peartree Court		2 CALCULATED	13.34129
	Welwyn Garden City	Peartree Court		1 CALCULATED	8.36010
	Welwyn Garden City	Peartree Court		0 UNSUITABLE FOR PARKING	5.30605
	Welwyn Garden City	Peartree Court		4 CALCULATED	20.90981
	Welwyn Garden City	The Reeds		2 CALCULATED	12.63206
	Welwyn Garden City	The Reeds		4 CALCULATED	22.5412
4257	Welwyn Garden City	Holwell Road		0 UNSUITABLE FOR PARKING	8.54151
	Welwyn Garden City Welwyn Garden City	Holwell Road			5.29038
4258		The Reeds		7 CALCULATED	37.53077
4258 4263		The Read-			
4258 4263 4264	Welwyn Garden City	The Reeds		0 UNSUITABLE FOR PARKING	5.93566
4258 4263 4264 4269	Welwyn Garden City Welwyn Garden City	The Reeds	Dropped Kerb	0	4.0865
4258 4263 4264 4269 4271	Welwyn Garden City		Dropped Kerb Dropped Kerb		

4274	Welwyn Garden City	By The Mount	Unclassified	0	4.94695
4281	Welwyn Garden City	Athelstan Walk S	Unclassified	3 CALCULATED	15.773651
4283	Welwyn Garden City	Athelstan Walk S	Unclassified	1 CALCULATED	5.285505
4285	Welwyn Garden City	Athelstan Walk S	Unclassified	3 CALCULATED	18.223239
4287	Welwyn Garden City	Athelstan Walk S	Unclassified	1 CALCULATED	6.086214
4301	Welwyn Garden City	Coralsmead	Unclassified	1 CALCULATED	7.69677
4304	Welwyn Garden City	Coralsmead	Unclassified	0	4.837364
4307	Welwyn Garden City	Coralsmead	Unclassified	0	4.696729
4322	Welwyn Garden City	Athelstan Walk N	Unclassified	1 CALCULATED	6.346271
4329	Welwyn Garden City	Broadwater Road	Unclassified	0	2.684223
4330	Welwyn Garden City	Broadwater Road	Single yellow line	0	4.26235
4333	Welwyn Garden City	Holwell Road	Unclassified	1 CALCULATED	5.668743
4336	Welwyn Garden City	Peartree Court	Unclassified Nose-In	2	5.523085
4341	Welwyn Garden City	Peartree Court	Unclassified	1 CALCULATED	5.373566
4343	Welwyn Garden City	The Spinney	Unclassified	2 CALCULATED	12.955267
4345	Welwyn Garden City	The Spinney	Unclassified	1 CALCULATED	5.192783
4347	Welwyn Garden City	The Spinney	Unclassified	0	4.182907
4350	Welwyn Garden City	The Spinney	Unclassified	0 UNSUITABLE FOR PARKING	24.034615
4357	Welwyn Garden City	Bedwell Close	Unclassified	0	3.639084
4358	Welwyn Garden City	Bedwell Close	Unclassified	0	2.948976
4362	Welwyn Garden City	Well Garth	Unclassified	0	4.10588
4365	Welwyn Garden City	Well Garth	Unclassified	1 CALCULATED	7.158421
4368	Welwyn Garden City	By The Mount	Unclassified	0	2.974038



						Space' Occupied by Beat
BJECTID TYPE	ACTIVITY	LINK ID	TOWN	LINK	CLASS	00:30 - 05:30
1 LGV	Parked	4031	Welwyn Garden City	Holwell Road	Unclassified	
2 Car	Parked	4245	Welwyn Garden City	Peartree Court	Unclassified	
3 Car	Parked	4246	Welwyn Garden City	Peartree Court	Unclassified	
4 Car	Parked	4254	Welwyn Garden City	Peartree Court	Unclassified	
5 Car	Parked	4254	Welwyn Garden City	Peartree Court	Unclassified	
6 Car	Parked	4341	Welwyn Garden City	Peartree Court	Unclassified	
7 Car	Parked		Welwyn Garden City	Peartree Court	Unclassified	
8 Car	Parked		Welwyn Garden City	Peartree Court	Unclassified	
9 Car	Parked		Welwyn Garden City	Peartree Court	Unclassified	
10 Car	Parked		Welwyn Garden City	Peartree Court	Unclassified Nose-In	
11 Car	Parked		Welwyn Garden City	Peartree Court	Unclassified Nose-In	
12 Car	Parked		Welwyn Garden City	Peartree Court	Unclassified Nose-In	
13 Car	Parked		Welwyn Garden City	Peartree Court	Unclassified Nose-In	
13 Car	Parked		Welwyn Garden City	Peartree Court	Unclassified Nose-In	
			, , ,			
15 Car	Parked		Welwyn Garden City	Peartree Court	Unclassified Nose-In	
16 Car	Parked		Welwyn Garden City	Peartree Court	Unclassified Nose-In	
17 Car	Parked		Welwyn Garden City	Peartree Court	Unclassified Nose-In	
18 Car	Parked		Welwyn Garden City	Peartree Court	Unclassified Nose-In	
19 Car	Parked		Welwyn Garden City	Peartree Court	Unclassified Nose-In	
20 Car	Parked	3829	Welwyn Garden City	Peartree Court	Unclassified Nose-In	
21 Car	Parked	4233	Welwyn Garden City	Peartree Lane	Unclassified	
22 Car	Parked	4189	Welwyn Garden City	The Spinney	Unclassified	
23 Car	Parked	4189	Welwyn Garden City	The Spinney	Unclassified	
24 Car	Parked	4189	Welwyn Garden City	The Spinney	Unclassified	
25 Car	Parked	4190	Welwyn Garden City	The Spinney	Unclassified	
26 Car	Parked		Welwyn Garden City	The Spinney	Unclassified	
27 Car	Parked		Welwyn Garden City	The Spinney	Unclassified	
28 Car	Parked		Welwyn Garden City	The Spinney	Unclassified	
29 Car	Parked	3827	Welwyn Garden City	The Spinney	Unclassified Nose-In	
30 Car	Parked		Welwyn Garden City		Unclassified Nose-In	
31 LGV	Parked	3827		The Spinney	Unclassified Nose-In	-
32 Car	_		, ,	The Spinney		
	Parked	3827	Welwyn Garden City	The Spinney	Unclassified Nose-In	
33 Car	Parked		Welwyn Garden City	The Spinney	Unclassified Nose-In	
34 Car	Parked	3827	, ,	The Spinney	Unclassified Nose-In	
35 LGV	Parked		Welwyn Garden City	The Spinney	Unclassified	
36 Car	Parked		Welwyn Garden City	The Spinney	Unclassified Nose-In	
37 Car	Parked	4345	Welwyn Garden City	The Spinney	Unclassified	
38 Car	Parked	4345	Welwyn Garden City	The Spinney	Unclassified	
39 Car	Parked	3865	Welwyn Garden City	Peartree Lane	Dropped Kerb	
40 Car	Parked	4232	Welwyn Garden City	Peartree Lane	Unclassified	
41 Car	Parked	4231	Welwyn Garden City	Peartree Lane	Unclassified	
42 Car	Parked	4230	Welwyn Garden City	Pond Croft	Unclassified	
43 Car	Parked	4229	Welwyn Garden City	Pond Croft	Unclassified	
44 LGV	Parked		Welwyn Garden City	Pond Croft	Unclassified	
45 LGV	Parked		Welwyn Garden City	Pond Croft	Unclassified	
46 Car	Parked		Welwyn Garden City	Pond Croft	Unclassified Nose-In	
47 Car	Parked		Welwyn Garden City	Pond Croft	Unclassified Nose-In	
48 Car	Parked		Welwyn Garden City	Pond Croft	Unclassified Nose-In	
49 Car	Parked		Welwyn Garden City	Pond Croft	Unclassified Nose-In	
50 Car	Parked		Welwyn Garden City	Pond Croft	Unclassified Nose-In	
50 Car	Parked		Welwyn Garden City	Pond Croft	Unclassified Nose-In	
52 LGV	Parked			Pond Croft Peartree Lane	Unclassified	
			Welwyn Garden City			
53 LGV	Parked		Welwyn Garden City	Peartree Lane	Unclassified	
54 Car	Parked		Welwyn Garden City	Peartree Lane	Unclassified	
55 Car	Parked		Welwyn Garden City	Well Garth	Unclassified	
56 Car	Parked		Welwyn Garden City	Well Garth	Unclassified	
57 Car	Parked	4207	Welwyn Garden City	Well Garth	Unclassified	
58 Car	Parked	4206	Welwyn Garden City	Well Garth	Unclassified	
59 LGV	Parked	4203	Welwyn Garden City	Well Garth	Unclassified	
60 Car	Parked	4365	Welwyn Garden City	Well Garth	Unclassified	
61 Car	Parked	4365	Welwyn Garden City	Well Garth	Unclassified	
	-					1
62 Car	Parked	4365	Welwyn Garden City	Well Garth	Unclassified	

64 Car Parked 3339 Welwyn Garden City Well Garth Unclassified Nose-In 65 Car Parked 3339 Welwyn Garden City Well Garth Unclassified Nose-In 67 Car Parked 3339 Welwyn Garden City Well Garth Unclassified Nose-In 69 Car Parked 3339 Welwyn Garden City Well Garth Unclassified Nose-In 71 Car Parked 3839 Welwyn Garden City Bedwell Close Unclassified 71 Car Parked 4034 Welwyn Garden City Bedwell Close Unclassified 73 IGV Parked 4034 Welwyn Garden City Bedwell Close Unclassified 74 Car Parked 4212 Welwyn Garden City Bedwell Close Unclassified 75 Car Parked 4212 Welwyn Garden City Bedwell Close Unclassified Nose-In 77 IGV Parked 3353 Welwyn Garden City Bedwell Close Unclassified N								
66 Car Parked 3333 Weinyn Garden City Weil Garth Unclassified Nose-In 68 Car Parked 3333 Weinyn Garden City Weil Garth Unclassified Nose-In 69 Car Parked 3333 Weinyn Garden City Weil Garth Unclassified Nose-In 70 Car Parked 3344 Weinyn Garden City Weil Garth Unclassified Nose-In 71 Car Parked 4034 Weinyn Garden City Bedweil Ciose Unclassified 72 Car Parked 4034 Weinyn Garden City Bedweil Ciose Unclassified 73 GC Parked 4212 Weinyn Garden City Bedweil Ciose Unclassified 75 Car Parked 4212 Weinyn Garden City Bedweil Ciose Unclassified Nose-In 78 Car Parked 3351 Weinyn Garden City Bedweil Ciose Unclassified Nose-In 79 Car Parked 3363 Weinyn Garden City Bedweiel Ciose Unclas	64	Car	Parked	3839	Welwyn Garden City	Well Garth	Unclassified Nose-In	1
67 Carr Parked 3339 Weiwyn Garden City Weil Garth Unclassified Nose-In 68 Car Parked 3339 Weiwyn Garden City Weil Garth Unclassified Nose-In 70 Car Parked 3340 Weiwyn Garden City Weil Garth Unclassified Nose-In 71 Car Parked 4034 Weiwyn Garden City Bedweil Close Unclassified Nose-In 72 Car Parked 4034 Weiwyn Garden City Bedweil Close Unclassified 73 Car Parked 4212 Weiwyn Garden City Bedweil Close Unclassified 74 Car Parked 4212 Weiwyn Garden City Bedweil Close Unclassified Nose-In 75 Car Parked 4212 Weiwyn Garden City Bedweil Close Unclassified Nose-In 79 Car Parked 3251 Weiwyn Garden City Bedweil Close Unclassified Nose-In 80 Car Parked 3348 Weiwyn Garden City Bedweil Close	65	Car	Parked	3839	Welwyn Garden City	Well Garth	Unclassified Nose-In	1
67 Carr Parked 3339 Welwyn Garden City Well Garth Unclassified Nose-In 68 Car Parked 3339 Welwyn Garden City Well Garth Unclassified Nose-In 70 Car Parked 3340 Welwyn Garden City Well Garth Unclassified Nose-In 71 Car Parked 4034 Welwyn Garden City Bedwell Close Unclassified Nose-In 72 Car Parked 4034 Welwyn Garden City Bedwell Close Unclassified 73 Car Parked 4032 Welwyn Garden City Bedwell Close Unclassified 74 Car Parked 4212 Welwyn Garden City Bedwell Close Unclassified Nose-In 75 Car Parked 3251 Welwyn Garden City Bedwell Close Unclassified Nose-In 79 Car Parked 3351 Welwyn Garden City Bedwell Close Unclassified Nose-In 80 Car Parked 3348 Welwyn Garden City Bedwell Close	66	Car	Parked	3839	Welwyn Garden City	Well Garth	Unclassified Nose-In	1
68 Car Parked 3839 Welvyn Garden City Well Garth Unclassified Nose-In 70 Car Parked 3840 Welvyn Garden City Well Garth Unclassified Nose-In 71 Car Parked 4034 Welvyn Garden City Bedwell Close Unclassified 72 Car Parked 4034 Welvyn Garden City Bedwell Close Unclassified 73 LGV Parked 4021 Welvyn Garden City Bedwell Close Unclassified 74 Car Parked 4212 Welvyn Garden City Bedwell Close Unclassified 75 Car Parked 4212 Welvyn Garden City Bedwell Close Unclassified Nose-In 78 Car Parked 3851 Welvyn Garden City Bedwell Close Unclassified Nose-In 79 Car Parked 3848 Welvyn Garden City Bedwell Close Unclassified Nose-In 80 Car Parked 3848 Welvyn Garden City Bedwell Close Unclassi	67	Car	Parked			Well Garth	Unclassified Nose-In	1
66 Car Parked 3833 Welwyn Garden City Well Garth Unclassified Nose-in 71 Car Parked 4034 Welwyn Garden City Well Garth Unclassified Wolseyn 72 Car Parked 4034 Welwyn Garden City Bedwell Close Unclassified 73 LiCV Parked 4034 Welwyn Garden City Bedwell Close Unclassified 74 Car Parked 4212 Welwyn Garden City Bedwell Close Unclassified 75 Car Parked 4212 Welwyn Garden City Bedwell Close Unclassified 76 Car Parked 4212 Welwyn Garden City Bedwell Close Unclassified 78 Car Parked 3851 Welwyn Garden City Bedwell Close Unclassified Nose-in 80 Car Parked 3848 Welwyn Garden City Bedwell Close Unclassified Nose-in 81 Car Parked 3848 Welwyn Garden City Bedwell Close Unclassified Nose-in 82 Car Parked 3848					, ,			1
70 Car Parked 4034 Welvyn Garden City Well Garth Unclassified 71 Car Parked 4034 Welvyn Garden City Bedwell Close Unclassified 73 IGV Parked 4034 Welvyn Garden City Bedwell Close Unclassified 74 Car Parked 4212 Welvyn Garden City Bedwell Close Unclassified 75 Car Parked 4212 Welvyn Garden City Bedwell Close Unclassified 76 Car Parked 4212 Welvyn Garden City Bedwell Close Unclassified 78 Car Parked 3851 Welvyn Garden City Bedwell Close Unclassified Nose-In 79 Car Parked 3851 Welvyn Garden City Bedwell Close Unclassified Nose-In 80 Car Parked 3848 Welvyn Garden City Bedwell Close Unclassified Nose-In 81 Car Parked 3848 Welvyn Garden City Bedwell Close Unclassified Nose-In 83 Car Parked 3848 Welvyn Garden City Bedwell Close Unclassified Nose-In 84 Car Parked 3848 Welvyn Garden City Bedwell					, ,			1
71 Car Parked 4034 Weiwyn Garden City Bedwell Close Unclassified 73 LGV Parked 4034 Weiwyn Garden City Bedwell Close Unclassified 74 Car Parked 4212 Weiwyn Garden City Bedwell Close Unclassified 75 Car Parked 4212 Weiwyn Garden City Bedwell Close Unclassified 76 Car Parked 4212 Weiwyn Garden City Bedwell Close Unclassified 77 LGV Parked 4212 Weiwyn Garden City Bedwell Close Unclassified 78 Car Parked 3851 Weiwyn Garden City Bedwell Close Unclassified Nose-In 79 Car Parked 3848 Weiwyn Garden City Bedwell Close Unclassified Nose-In 81 Car Parked 3848 Weiwyn Garden City Bedwell Close Unclassified Nose-In 84 Car Parked 3848 Weiwyn Garden City Bedwell Close Unclassified Nose-In 85 Car Parked 3848 Weiwyn Garden					, ,			
22 Car Parked 4034 Welwyn Garden City Bedwell Close Unclassified 73 LGV Parked 4212 Welwyn Garden City Bedwell Close Unclassified 75 Car Parked 4212 Welwyn Garden City Bedwell Close Unclassified 76 Car Parked 4212 Welwyn Garden City Bedwell Close Unclassified 77 LGV Parked 4212 Welwyn Garden City Bedwell Close Unclassified Nose-In 78 Car Parked 3851 Welwyn Garden City Bedwell Close Unclassified Nose-In 80 Car Parked 3851 Welwyn Garden City Bedwell Close Unclassified Nose-In 81 Car Parked 3848 Welwyn Garden City Bedwell Close Unclassified Nose-In 82 Car Parked 3848 Welwyn Garden City Bedwell Close Unclassified Nose-In 83 Car Parked 3848 Welwyn Garden City Bedwell Close Unclassified Nose-In 84 Car Parked 3847 <t< td=""><td></td><td></td><td></td><td></td><td></td><td></td><td></td><td>1</td></t<>								1
73 LCV Parked 4034 Welwyn Garden City Bedwell Close Unclassified 74 Car Parked 4212 Welwyn Garden City Bedwell Close Unclassified 75 Car Parked 4212 Welwyn Garden City Bedwell Close Unclassified 77 LCV Parked 4212 Welwyn Garden City Bedwell Close Unclassified 77 LCV Parked 4212 Welwyn Garden City Bedwell Close Unclassified Mose-In 78 Car Parked 4214 Welwyn Garden City Bedwell Close Unclassified Mose-In 80 Car Parked 3448 Welwyn Garden City Bedwell Close Unclassified Mose-In 81 Car Parked 3448 Welwyn Garden City Bedwell Close Unclassified Mose-In 84 Car Parked 3448 Welwyn Garden City Bedwell Close Unclassified Mose-In 85 Car Parked 3441 Welwyn Garden City Bedwell Close Unclassified Mose-In 86 Car Parked 3441 <t< td=""><td></td><td></td><td></td><td>4034</td><td>Welwyn Garden City</td><td>Bedwell Close</td><td>Unclassified</td><td>1</td></t<>				4034	Welwyn Garden City	Bedwell Close	Unclassified	1
74 Car Parked 4212 Welwyn Garden City Bedwell Close Unclassified 75 Car Parked 4212 Welwyn Garden City Bedwell Close Unclassified 77 LGV Parked 4212 Welwyn Garden City Bedwell Close Unclassified 77 LGV Parked 4321 Welwyn Garden City Bedwell Close Unclassified Nose-In 78 Car Parked 3351 Welwyn Garden City Bedwell Close Unclassified Nose-In 80 Car Parked 3345 Welwyn Garden City Bedwell Close Unclassified Nose-In 81 Car Parked 3448 Welwyn Garden City Bedwell Close Unclassified Nose-In 82 Car Parked 3848 Welwyn Garden City Bedwell Close Unclassified Nose-In 85 Car Parked 3848 Welwyn Garden City Bedwell Close Unclassified Nose-In 85 Car Parked 3847 Welwyn Garden City Bedwell Close Unclassified Nose-In 86 Car Parked 3847 Welwyn Garden City Bedwell Close Unclassified Nose-In 87 Car Parked 3847 Welwyn Garden	72	Car	Parked	4034	Welwyn Garden City	Bedwell Close	Unclassified	1
75 Car Parked 4212 Welwyn Garden City Bedwell Close Unclassified 77 LGV Parked 4212 Welwyn Garden City Bedwell Close Unclassified 77 LGV Parked 3851 Welwyn Garden City Bedwell Close Unclassified Nose-In 78 Car Parked 3851 Welwyn Garden City Bedwell Close Unclassified Nose-In 80 Car Parked 3848 Welwyn Garden City Bedwell Close Unclassified Nose-In 81 Car Parked 3848 Welwyn Garden City Bedwell Close Unclassified Nose-In 82 Car Parked 3848 Welwyn Garden City Bedwell Close Unclassified Nose-In 83 Car Parked 3848 Welwyn Garden City Bedwell Close Unclassified Nose-In 85 Car Parked 3847 Welwyn Garden City Bedwell Close Unclassified Nose-In 86 Car Parked 3847 Welwyn Garden City Bedwell Close Unclassified Nose-In 87 Car Parked 3847 Welwyn Garden City Bedwell Close Unclassified Nose-In 88 Car Parked 3427 Welwy	73	LGV	Parked	4034	Welwyn Garden City	Bedwell Close	Unclassified	1
75 Car Parked 4212 Welwyn Garden City Bedwell Close Unclassified 77 LGV Parked 4212 Welwyn Garden City Bedwell Close Unclassified 78 Car Parked 3851 Welwyn Garden City Bedwell Close Unclassified Nose-In 78 Car Parked 3851 Welwyn Garden City Bedwell Close Unclassified Nose-In 80 Car Parked 3848 Welwyn Garden City Bedwell Close Unclassified Nose-In 81 Car Parked 3848 Welwyn Garden City Bedwell Close Unclassified Nose-In 82 Car Parked 3848 Welwyn Garden City Bedwell Close Unclassified Nose-In 83 Car Parked 3848 Welwyn Garden City Bedwell Close Unclassified Nose-In 85 Car Parked 3847 Welwyn Garden City Bedwell Close Unclassified Nose-In 86 Car Parked 3847 Welwyn Garden City Bedwell Close Unclassified Nose-In 87 Car Parked 38	74	Car	Parked	4212	Welwyn Garden City	Bedwell Close	Unclassified	1
76 Car Parked 4212 Welwyn Garden City Bedwell Close Unclassified 77 LGV Parked 4321 Welwyn Garden City Bedwell Close Unclassified Nose-In 78 Car Parked 3351 Welwyn Garden City Bedwell Close Unclassified Nose-In 80 Car Parked 3348 Welwyn Garden City Bedwell Close Unclassified Nose-In 81 Car Parked 3348 Welwyn Garden City Bedwell Close Unclassified Nose-In 82 Car Parked 3848 Welwyn Garden City Bedwell Close Unclassified Nose-In 83 Car Parked 3848 Welwyn Garden City Bedwell Close Unclassified Nose-In 84 Car Parked 3844 Welwyn Garden City Bedwell Close Unclassified Nose-In 85 Car Parked 3847 Welwyn Garden City Bedwell Close Unclassified Nose-In 85 Car Parked 3847 Welwyn Garden City Bedwell Close Unclassified Nose-In 88 Car Parked 3847 Welwyn Garden City Bedwell Close Unclassified Nose-In 89 Car Parked 4242 <	75	Car	Parked		, , ,	Bedwell Close	Unclassified	1
77 IGV Parked 4212 Welwyn Garden City Bedwell Close Unclassified 78 Car Parked 3851 Welwyn Garden City Bedwell Close Unclassified Nose-In 80 Car Parked 4214 Welwyn Garden City Bedwell Close Unclassified Nose-In 81 Car Parked 3848 Welwyn Garden City Bedwell Close Unclassified Nose-In 82 Car Parked 3848 Welwyn Garden City Bedwell Close Unclassified Nose-In 84 Car Parked 3848 Welwyn Garden City Bedwell Close Unclassified Nose-In 85 Car Parked 3848 Welwyn Garden City Bedwell Close Unclassified Nose-In 86 Car Parked 3847 Welwyn Garden City Bedwell Close Unclassified Nose-In 87 Car Parked 3847 Welwyn Garden City Bedwell Close Unclassified Nose-In 88 Car Parked 4847 Welwyn Garden City Bedwell Close Unclassified Nose-In 80 Car Parked								1
78 Car Parked 3851 Welwyn Garden City Bedwell Close Unclassified Nose-in 79 Car Parked 3851 Welwyn Garden City Bedwell Close Unclassified Nose-in 80 Car Parked 3848 Welwyn Garden City Bedwell Close Unclassified Nose-in 81 Car Parked 3848 Welwyn Garden City Bedwell Close Unclassified Nose-in 82 Car Parked 3848 Welwyn Garden City Bedwell Close Unclassified Nose-in 83 Car Parked 3848 Welwyn Garden City Bedwell Close Unclassified Nose-in 85 Car Parked 3847 Welwyn Garden City Bedwell Close Unclassified Nose-in 86 Car Parked 3847 Welwyn Garden City Bedwell Close Unclassified Nose-in 87 Car Parked 3847 Welwyn Garden City Bedwell Close Unclassified Nose-in 88 Car Parked 4242 Welwyn Garden City Howell Road Unclassified Nose-in 90 Car Parked <td></td> <td></td> <td></td> <td></td> <td>, ,</td> <td></td> <td></td> <td></td>					, ,			
79 Car Parked 3851 Welwyn Garden City Bedwell Close Unclassified Nose-In 80 Car Parked 4214 Welwyn Garden City Bedwell Close Unclassified Nose-In 81 Car Parked 3848 Welwyn Garden City Bedwell Close Unclassified Nose-In 82 Car Parked 3848 Welwyn Garden City Bedwell Close Unclassified Nose-In 84 Car Parked 3848 Welwyn Garden City Bedwell Close Unclassified Nose-In 85 Car Parked 3847 Welwyn Garden City Bedwell Close Unclassified Nose-In 86 Car Parked 3847 Welwyn Garden City Bedwell Close Unclassified Nose-In 88 Car Parked 3847 Welwyn Garden City Bedwell Close Unclassified 90 Car Parked 4347 Welwyn Garden City Bedwell Close Unclassified 91 Car Parked 4241 Welwyn Garden City Holwell Road Unclassified 92 Car Parked 4241					, ,			1
80 Car Parked 4214 Welwyn Garden City Bedwell Close Unclassified 81 Car Parked 3848 Welwyn Garden City Bedwell Close Unclassified Nose-In 82 Car Parked 3848 Welwyn Garden City Bedwell Close Unclassified Nose-In 83 Car Parked 3848 Welwyn Garden City Bedwell Close Unclassified Nose-In 84 Car Parked 3848 Welwyn Garden City Bedwell Close Unclassified Nose-In 85 Car Parked 3847 Welwyn Garden City Bedwell Close Unclassified Nose-In 86 Car Parked 3847 Welwyn Garden City Bedwell Close Unclassified Nose-In 88 Car Parked 4347 Welwyn Garden City Bedwell Close Unclassified 90 Car Parked 4241 Welwyn Garden City Holwell Road Unclassified 91 Car Parked 4241 Welwyn Garden City Broadwater Crescent Unclassified 92 Car Parked 4388					, ,			1
81 Car Parked 3848 Welwyn Garden City Bedwell Close Unclassified Nose-In 82 Car Parked 3848 Welwyn Garden City Bedwell Close Unclassified Nose-In 83 Car Parked 3848 Welwyn Garden City Bedwell Close Unclassified Nose-In 84 Car Parked 3848 Welwyn Garden City Bedwell Close Unclassified Nose-In 85 Car Parked 3847 Welwyn Garden City Bedwell Close Unclassified Nose-In 86 Car Parked 3847 Welwyn Garden City Bedwell Close Unclassified Nose-In 87 Car Parked 3847 Welwyn Garden City Bedwell Close Unclassified 90 Car Parked 4241 Welwyn Garden City Holwell Road Unclassified 91 Car Parked 4241 Welwyn Garden City Broadwater Crescent Unclassified 93 Car Parked 4139 Welwyn Garden City Broadwater Crescent Unclassified 94 Car Parked 4038 <td>79</td> <td>Car</td> <td>Parked</td> <td>3851</td> <td>Welwyn Garden City</td> <td>Bedwell Close</td> <td>Unclassified Nose-In</td> <td>1</td>	79	Car	Parked	3851	Welwyn Garden City	Bedwell Close	Unclassified Nose-In	1
82 Car Parked 3848 Welwyn Garden City Bedwell Close Unclassified Nose-In 83 Car Parked 3848 Welwyn Garden City Bedwell Close Unclassified Nose-In 84 Car Parked 3848 Welwyn Garden City Bedwell Close Unclassified Nose-In 85 Car Parked 3847 Welwyn Garden City Bedwell Close Unclassified Nose-In 86 Car Parked 3847 Welwyn Garden City Bedwell Close Unclassified Nose-In 87 Car Parked 3847 Welwyn Garden City Bedwell Close Unclassified Nose-In 88 Car Parked 4242 Welwyn Garden City Bedwell Close Unclassified Nose-In 90 Car Parked 4242 Welwyn Garden City Broadwater Crescent Unclassified 91 Car Parked 4180 Welwyn Garden City Broadwater Crescent Unclassified 93 Car Parked 4180 Welwyn Garden City Broadwater Crescent Unclassified 94 Car Parked	80	Car	Parked	4214	Welwyn Garden City	Bedwell Close	Unclassified	1
83 Car Parked 3848 Welwyn Garden City Bedwell Close Unclassified Nose-In 84 Car Parked 3848 Welwyn Garden City Bedwell Close Unclassified Nose-In 85 Car Parked 3847 Welwyn Garden City Bedwell Close Unclassified Nose-In 86 Car Parked 3847 Welwyn Garden City Bedwell Close Unclassified Nose-In 87 Car Parked 3847 Welwyn Garden City Bedwell Close Unclassified Nose-In 88 Car Parked 4242 Welwyn Garden City Bedwell Close Unclassified 90 Car Parked 4241 Welwyn Garden City Holwell Road Unclassified 91 Car Parked 4180 Welwyn Garden City Broadwater Crescent Unclassified 93 Car Parked 4038 Welwyn Garden City Broadwater Crescent Unclassified 94 Car Parked 4038 Welwyn Garden City Broadwater Crescent Unclassified 95 Car Parked 4160	81	Car	Parked	3848	Welwyn Garden City	Bedwell Close	Unclassified Nose-In	1
83 Car Parked 3848 Welwyn Garden City Bedwell Close Unclassified Nose-In 84 Car Parked 3848 Welwyn Garden City Bedwell Close Unclassified Nose-In 85 Car Parked 3847 Welwyn Garden City Bedwell Close Unclassified Nose-In 86 Car Parked 3847 Welwyn Garden City Bedwell Close Unclassified Nose-In 87 Car Parked 3847 Welwyn Garden City Bedwell Close Unclassified Nose-In 88 Car Parked 4242 Welwyn Garden City Bedwell Close Unclassified 90 Car Parked 4241 Welwyn Garden City Holwell Road Unclassified 91 Car Parked 4180 Welwyn Garden City Broadwater Crescent Unclassified 93 Car Parked 4038 Welwyn Garden City Broadwater Crescent Unclassified 94 Car Parked 4038 Welwyn Garden City Broadwater Crescent Unclassified 95 Car Parked 4160	82	Car	Parked	3848	Welwyn Garden City	Bedwell Close	Unclassified Nose-In	1
84 Car Parked 3848 Welwyn Garden City Bedwell Close Unclassified Nose-In 85 Car Parked 3847 Welwyn Garden City Bedwell Close Unclassified Nose-In 86 Car Parked 3847 Welwyn Garden City Bedwell Close Unclassified Nose-In 87 Car Parked 3847 Welwyn Garden City Bedwell Close Unclassified Nose-In 88 Car Parked 4242 Welwyn Garden City Holwell Road Unclassified 90 Car Parked 4241 Welwyn Garden City Holwell Road Unclassified 91 Car Parked 4241 Welwyn Garden City Broadwater Crescent Unclassified 93 Car Parked 4108 Welwyn Garden City Broadwater Crescent Unclassified 94 Car Parked 4038 Welwyn Garden City Broadwater Crescent Unclassified 95 Car Parked 4038 Welwyn Garden City Athelstan Walk N Unclassified 96 Car Parked 3872 <welwyn gar<="" td=""><td></td><td></td><td></td><td></td><td></td><td></td><td>Unclassified Nose-In</td><td>1</td></welwyn>							Unclassified Nose-In	1
85 Car Parked 3848 Welwyn Garden City Bedwell Close Unclassified Nose-In 86 Car Parked 3847 Welwyn Garden City Bedwell Close Unclassified Nose-In 87 Car Parked 3847 Welwyn Garden City Bedwell Close Unclassified Nose-In 88 Car Parked 3847 Welwyn Garden City Bedwell Close Unclassified Nose-In 89 Car Parked 4242 Welwyn Garden City Holwell Road Unclassified 90 Car Parked 4241 Welwyn Garden City Broadwater Crescent Unclassified 91 Car Parked 4109 Welwyn Garden City Broadwater Crescent Unclassified 93 Car Parked 4038 Welwyn Garden City Broadwater Crescent Unclassified 94 Car Parked 4038 Welwyn Garden City Athelstan Walk N Unclassified 95 Car Parked 4166 Welwyn Garden City Athelstan Walk N Unclassified Nose-In 98 Car Parked 387					, ,			1
86 Car Parked 3847 Welwyn Garden City Bedwell Close Unclassified Nose-In 87 Car Parked 3847 Welwyn Garden City Bedwell Close Unclassified Nose-In 88 Car Parked 3847 Welwyn Garden City Bedwell Close Unclassified Nose-In 89 Car Parked 4241 Welwyn Garden City Holwell Road Unclassified 90 Car Parked 4241 Welwyn Garden City Holwell Road Unclassified 91 Car Parked 4241 Welwyn Garden City Broadwater Crescent Unclassified 92 Car Parked 4179 Welwyn Garden City Broadwater Crescent Unclassified 93 Car Parked 4038 Welwyn Garden City Broadwater Crescent Unclassified 94 Car Parked 4038 Welwyn Garden City Athelstan Walk N Unclassified 95 Car Parked 4166 Welwyn Garden City Athelstan Walk N Unclassified Nose-In 94 Car Parked 3872					1 1			
87CarParked3847Welwyn Garden CityBedwell CloseUnclassified Nose-In88CarParked3847Welwyn Garden CityHolwell RoadUnclassified Nose-In89CarParked4242Welwyn Garden CityHolwell RoadUnclassified90CarParked4241Welwyn Garden CityHolwell RoadUnclassified91CarParked4241Welwyn Garden CityHolwell RoadUnclassified92CarParked4180Welwyn Garden CityBroadwater CrescentUnclassified93CarParked4038Welwyn Garden CityBroadwater CrescentUnclassified94CarParked4038Welwyn Garden CityBroadwater CrescentUnclassified95CarParked4038Welwyn Garden CityBroadwater CrescentUnclassified95CarParked4166Welwyn Garden CityAthelstan Walk NUnclassified96CarParked43872Welwyn Garden CityAthelstan Walk NUnclassified Nose-In97LGVParked3872Welwyn Garden CityAthelstan Walk NUnclassified Nose-In99CarParked3872Welwyn Garden CityAthelstan Walk NUnclassified Nose-In100CarParked3873Welwyn Garden CityAthelstan Walk NUnclassified Nose-In101CarParked3873Welwyn Garden CityAthelstan Walk NUnclassified Nose-In<								1
88 Car Parked 3847 Welwyn Garden City Bedwell Close Unclassified Nose-In 99 Car Parked 4242 Welwyn Garden City Holwell Road Unclassified 90 Car Parked 4241 Welwyn Garden City Holwell Road Unclassified 91 Car Parked 4241 Welwyn Garden City Holwell Road Unclassified 92 Car Parked 4180 Welwyn Garden City Broadwater Crescent Unclassified 93 Car Parked 4038 Welwyn Garden City Broadwater Crescent Unclassified 94 Car Parked 4038 Welwyn Garden City Broadwater Crescent Unclassified 95 Car Parked 4166 Welwyn Garden City Athelstan Walk N Unclassified 96 Car Parked 3872 Welwyn Garden City Athelstan Walk N Unclassified Nose-In 100 Car Parked 3872 Welwyn Garden City Athelstan Walk N U								1
89CarParked4242Welwyn Garden CityHolwell RoadUnclassified90CarParked4241Welwyn Garden CityHolwell RoadUnclassified91CarParked4241Welwyn Garden CityBroadwater CrescentUnclassified92CarParked4180Welwyn Garden CityBroadwater CrescentUnclassified93CarParked4179Welwyn Garden CityBroadwater CrescentUnclassified94CarParked4038Welwyn Garden CityBroadwater CrescentUnclassified95CarParked4066Welwyn Garden CityBroadwater CrescentUnclassified96CarParked4166Welwyn Garden CityAthelstan Walk NUnclassified97LGVParked4166Welwyn Garden CityAthelstan Walk NUnclassified98CarParked3872Welwyn Garden CityAthelstan Walk NUnclassified Nose-In99CarParked3872Welwyn Garden CityAthelstan Walk NUnclassified Nose-In100CarParked3872Welwyn Garden CityAthelstan Walk NUnclassified Nose-In100CarParked3873Welwyn Garden CityAthelstan Walk NUnclassified Nose-In101CarParked3873Welwyn Garden CityAthelstan Walk NUnclassified Nose-In102LGVParked3873Welwyn Garden CityAthelstan Walk NUnclassified N	87	Car	Parked	3847	Welwyn Garden City	Bedwell Close	Unclassified Nose-In	1
90CarParked4241Welwyn Garden CityHolwell RoadUnclassified91CarParked4241Welwyn Garden CityBroadwater CrescentUnclassified92CarParked4180Welwyn Garden CityBroadwater CrescentUnclassified93CarParked4179Welwyn Garden CityBroadwater CrescentUnclassified94CarParked4038Welwyn Garden CityBroadwater CrescentUnclassified95CarParked4038Welwyn Garden CityBroadwater CrescentUnclassified96CarParked4166Welwyn Garden CityAthelstan Walk NUnclassified97LGVParked4166Welwyn Garden CityAthelstan Walk NUnclassified Nose-In98CarParked3872Welwyn Garden CityAthelstan Walk NUnclassified Nose-In100CarParked3872Welwyn Garden CityAthelstan Walk NUnclassified Nose-In100CarParked3873Welwyn Garden CityAthelstan Walk NUnclassified Nose-In101CarParked3873Welwyn Garden CityAthelstan Walk NUnclassified Nose-In102LGVParked3873Welwyn Garden CityAthelstan Walk NUnclassified Nose-In102CarParked3873Welwyn Garden CityAthelstan Walk NUnclassified Nose-In103CarParked3873Welwyn Garden CityAthelstan Walk N<	88	Car	Parked	3847	Welwyn Garden City	Bedwell Close	Unclassified Nose-In	1
91CarParked4241Welwyn Garden CityHolwell RoadUnclassified92CarParked4180Welwyn Garden CityBroadwater CrescentUnclassified93CarParked4179Welwyn Garden CityBroadwater CrescentUnclassified94CarParked4038Welwyn Garden CityBroadwater CrescentUnclassified95CarParked4038Welwyn Garden CityBroadwater CrescentUnclassified95CarParked4166Welwyn Garden CityAthelstan Walk NUnclassified96CarParked4166Welwyn Garden CityAthelstan Walk NUnclassified97LGVParked4166Welwyn Garden CityAthelstan Walk NUnclassified Nose-In98CarParked3872Welwyn Garden CityAthelstan Walk NUnclassified Nose-In100CarParked3872Welwyn Garden CityAthelstan Walk NUnclassified Nose-In100CarParked3873Welwyn Garden CityAthelstan Walk NUnclassified Nose-In101CarParked3873Welwyn Garden CityAthelstan Walk NUnclassified Nose-In102LGVParked3873Welwyn Garden CityAthelstan Walk NUnclassified Nose-In103CarParked3873Welwyn Garden CityAthelstan Walk NUnclassified Nose-In104CarParked3873Welwyn Garden CityAthelstan Walk N <td>89</td> <td>Car</td> <td>Parked</td> <td>4242</td> <td>Welwyn Garden City</td> <td>Holwell Road</td> <td>Unclassified</td> <td>1</td>	89	Car	Parked	4242	Welwyn Garden City	Holwell Road	Unclassified	1
91CarParked4241Welwyn Garden CityHolwell RoadUnclassified92CarParked4180Welwyn Garden CityBroadwater CrescentUnclassified93CarParked4179Welwyn Garden CityBroadwater CrescentUnclassified94CarParked4038Welwyn Garden CityBroadwater CrescentUnclassified95CarParked4038Welwyn Garden CityBroadwater CrescentUnclassified95CarParked4166Welwyn Garden CityAthelstan Walk NUnclassified96CarParked4166Welwyn Garden CityAthelstan Walk NUnclassified97LGVParked4166Welwyn Garden CityAthelstan Walk NUnclassified Nose-In98CarParked3872Welwyn Garden CityAthelstan Walk NUnclassified Nose-In100CarParked3872Welwyn Garden CityAthelstan Walk NUnclassified Nose-In100CarParked3873Welwyn Garden CityAthelstan Walk NUnclassified Nose-In101CarParked3873Welwyn Garden CityAthelstan Walk NUnclassified Nose-In102LGVParked3873Welwyn Garden CityAthelstan Walk NUnclassified Nose-In103CarParked3873Welwyn Garden CityAthelstan Walk NUnclassified Nose-In104CarParked3873Welwyn Garden CityAthelstan Walk N <td>90</td> <td>Car</td> <td>Parked</td> <td>4241</td> <td>Welwyn Garden City</td> <td>Holwell Road</td> <td>Unclassified</td> <td>1</td>	90	Car	Parked	4241	Welwyn Garden City	Holwell Road	Unclassified	1
92CarParked4180Welwyn Garden CityBroadwater CrescentUnclassified93CarParked4179Welwyn Garden CityBroadwater CrescentUnclassified94CarParked4038Welwyn Garden CityBroadwater CrescentUnclassified95CarParked4038Welwyn Garden CityBroadwater CrescentUnclassified96CarParked4166Welwyn Garden CityAthelstan Walk NUnclassified97LGVParked4166Welwyn Garden CityAthelstan Walk NUnclassified98CarParked3872Welwyn Garden CityAthelstan Walk NUnclassified Nose-In99CarParked3872Welwyn Garden CityAthelstan Walk NUnclassified Nose-In100CarParked3872Welwyn Garden CityAthelstan Walk NUnclassified Nose-In101CarParked3872Welwyn Garden CityAthelstan Walk NUnclassified Nose-In101CarParked3873Welwyn Garden CityAthelstan Walk NUnclassified Nose-In102LGVParked3873Welwyn Garden CityAthelstan Walk NUnclassified Nose-In103CarParked3873Welwyn Garden CityAthelstan Walk NUnclassified Nose-In103CarParked3873Welwyn Garden CityAthelstan Walk NUnclassified Nose-In104CarParked3873Welwyn Garden CityAthelst					, , ,			1
93CarParked4179Welwyn Garden CityBroadwater CrescentUnclassified94CarParked4038Welwyn Garden CityBroadwater CrescentUnclassified95CarParked4038Welwyn Garden CityBroadwater CrescentUnclassified96CarParked4166Welwyn Garden CityAthelstan Walk NUnclassified97LGVParked4166Welwyn Garden CityAthelstan Walk NUnclassified98CarParked3872Welwyn Garden CityAthelstan Walk NUnclassified Nose-In99CarParked3872Welwyn Garden CityAthelstan Walk NUnclassified Nose-In100CarParked3872Welwyn Garden CityAthelstan Walk NUnclassified Nose-In101CarParked3873Welwyn Garden CityAthelstan Walk NUnclassified Nose-In101CarParked3873Welwyn Garden CityAthelstan Walk NUnclassified Nose-In102LGVParked3873Welwyn Garden CityAthelstan Walk NUnclassified Nose-In103CarParked3873Welwyn Garden CityAthelstan Walk NUnclassified Nose-In103CarParked3873Welwyn Garden CityAthelstan Walk NUnclassified Nose-In104CarParked3873Welwyn Garden CityAthelstan Walk NUnclassified Nose-In105CarParked3873Welwyn Garden CityA								
94CarParked4038Welwyn Garden CityBroadwater CrescentUnclassified95CarParked4038Welwyn Garden CityBroadwater CrescentUnclassified96CarParked4166Welwyn Garden CityAthelstan Walk NUnclassified97LGVParked4166Welwyn Garden CityAthelstan Walk NUnclassified98CarParked3872Welwyn Garden CityAthelstan Walk NUnclassified Nose-In99CarParked3872Welwyn Garden CityAthelstan Walk NUnclassified Nose-In100CarParked3872Welwyn Garden CityAthelstan Walk NUnclassified Nose-In100CarParked3872Welwyn Garden CityAthelstan Walk NUnclassified Nose-In101CarParked3872Welwyn Garden CityAthelstan Walk NUnclassified Nose-In101CarParked3873Welwyn Garden CityAthelstan Walk NUnclassified Nose-In102LGVParked3873Welwyn Garden CityAthelstan Walk NUnclassified Nose-In103CarParked3873Welwyn Garden CityAthelstan Walk NUnclassified Nose-In104CarParked3873Welwyn Garden CityAthelstan Walk NUnclassified Nose-In105CarParked3873Welwyn Garden CityAthelstan Walk NUnclassified Nose-In106CarParked3874Welwyn Garden City <td></td> <td></td> <td></td> <td></td> <td>, , ,</td> <td></td> <td></td> <td>1</td>					, , ,			1
95CarParked4038Welwyn Garden CityBroadwater CrescentUnclassified96CarParked4166Welwyn Garden CityAthelstan Walk NUnclassified97LGVParked4166Welwyn Garden CityAthelstan Walk NUnclassified98CarParked3872Welwyn Garden CityAthelstan Walk NUnclassified Nose-In99CarParked3872Welwyn Garden CityAthelstan Walk NUnclassified Nose-In100CarParked3872Welwyn Garden CityAthelstan Walk NUnclassified Nose-In100CarParked3872Welwyn Garden CityAthelstan Walk NUnclassified Nose-In101CarParked3872Welwyn Garden CityAthelstan Walk NUnclassified Nose-In102LGVParked3873Welwyn Garden CityAthelstan Walk NUnclassified Nose-In103CarParked3873Welwyn Garden CityAthelstan Walk NUnclassified Nose-In104CarParked3873Welwyn Garden CityAthelstan Walk NUnclassified Nose-In105CarParked3873Welwyn Garden CityAthelstan Walk NUnclassified Nose-In105CarParked3873Welwyn Garden CityAthelstan Walk NUnclassified Nose-In106CarParked3874Welwyn Garden CityAthelstan Walk NUnclassified Nose-In106CarParked3874Welwyn Garden Ci								1
96CarParked4166Welwyn Garden CityAthelstan Walk NUnclassified97LGVParked4166Welwyn Garden CityAthelstan Walk NUnclassified98CarParked3872Welwyn Garden CityAthelstan Walk NUnclassified Nose-In99CarParked3872Welwyn Garden CityAthelstan Walk NUnclassified Nose-In100CarParked3872Welwyn Garden CityAthelstan Walk NUnclassified Nose-In100CarParked3872Welwyn Garden CityAthelstan Walk NUnclassified Nose-In101CarParked3873Welwyn Garden CityAthelstan Walk NUnclassified Nose-In102LGVParked3873Welwyn Garden CityAthelstan Walk NUnclassified Nose-In103CarParked3873Welwyn Garden CityAthelstan Walk NUnclassified Nose-In104CarParked3873Welwyn Garden CityAthelstan Walk NUnclassified Nose-In105CarParked3873Welwyn Garden CityAthelstan Walk NUnclassified Nose-In105CarParked3873Welwyn Garden CityAthelstan Walk NUnclassified Nose-In106CarParked3874Welwyn Garden CityAthelstan Walk NUnclassified Nose-In107CarParked3874Welwyn Garden CityAthelstan Walk NUnclassified Nose-In106CarParked3874Welwyn Gar			Parked	4038	Welwyn Garden City	Broadwater Crescent	Unclassified	1
97LGVParked4166Welwyn Garden CityAthelstan Walk NUnclassified98CarParked3872Welwyn Garden CityAthelstan Walk NUnclassified Nose-In99CarParked3872Welwyn Garden CityAthelstan Walk NUnclassified Nose-In100CarParked3872Welwyn Garden CityAthelstan Walk NUnclassified Nose-In100CarParked3872Welwyn Garden CityAthelstan Walk NUnclassified Nose-In101CarParked3873Welwyn Garden CityAthelstan Walk NUnclassified Nose-In102LGVParked3873Welwyn Garden CityAthelstan Walk NUnclassified Nose-In103CarParked3873Welwyn Garden CityAthelstan Walk NUnclassified Nose-In104CarParked3873Welwyn Garden CityAthelstan Walk NUnclassified Nose-In105CarParked3873Welwyn Garden CityAthelstan Walk NUnclassified Nose-In106CarParked3873Welwyn Garden CityAthelstan Walk NUnclassified Nose-In106CarParked3874Welwyn Garden CityAthelstan Walk NUnclassified Nose-In107CarParked3874Welwyn Garden CityAthelstan Walk NUnclassified Nose-In106CarParked3874Welwyn Garden CityAthelstan Walk NUnclassified Nose-In107CarParked3874W	95	Car	Parked	4038	Welwyn Garden City	Broadwater Crescent	Unclassified	1
98CarParked3872Welwyn Garden CityAthelstan Walk NUnclassified Nose-In99CarParked3872Welwyn Garden CityAthelstan Walk NUnclassified Nose-In100CarParked3872Welwyn Garden CityAthelstan Walk NUnclassified Nose-In101CarParked3872Welwyn Garden CityAthelstan Walk NUnclassified Nose-In101CarParked3873Welwyn Garden CityAthelstan Walk NUnclassified Nose-In102LGVParked3873Welwyn Garden CityAthelstan Walk NUnclassified Nose-In103CarParked3873Welwyn Garden CityAthelstan Walk NUnclassified Nose-In104CarParked3873Welwyn Garden CityAthelstan Walk NUnclassified Nose-In104CarParked3873Welwyn Garden CityAthelstan Walk NUnclassified Nose-In105CarParked3873Welwyn Garden CityAthelstan Walk NUnclassified Nose-In106CarParked3873Welwyn Garden CityAthelstan Walk NUnclassified Nose-In107CarParked3874Welwyn Garden CityAthelstan Walk NUnclassified Nose-In107CarParked3874Welwyn Garden CityAthelstan Walk NUnclassified Nose-In108LGVParked3874Welwyn Garden CityAthelstan Walk NUnclassified Nose-In109CarParked3874<	96	Car	Parked	4166	Welwyn Garden City	Athelstan Walk N	Unclassified	1
98CarParked3872Welwyn Garden CityAthelstan Walk NUnclassified Nose-In99CarParked3872Welwyn Garden CityAthelstan Walk NUnclassified Nose-In100CarParked3872Welwyn Garden CityAthelstan Walk NUnclassified Nose-In101CarParked3872Welwyn Garden CityAthelstan Walk NUnclassified Nose-In101CarParked3873Welwyn Garden CityAthelstan Walk NUnclassified Nose-In102LGVParked3873Welwyn Garden CityAthelstan Walk NUnclassified Nose-In103CarParked3873Welwyn Garden CityAthelstan Walk NUnclassified Nose-In103CarParked3873Welwyn Garden CityAthelstan Walk NUnclassified Nose-In104CarParked3873Welwyn Garden CityAthelstan Walk NUnclassified Nose-In105CarParked3873Welwyn Garden CityAthelstan Walk NUnclassified Nose-In106CarParked3873Welwyn Garden CityAthelstan Walk NUnclassified Nose-In106CarParked3874Welwyn Garden CityAthelstan Walk NUnclassified Nose-In107CarParked3874Welwyn Garden CityAthelstan Walk NUnclassified Nose-In108LGVParked3874Welwyn Garden CityAthelstan Walk NUnclassified Nose-In109CarParked3874<	97	LGV	Parked	4166	Welwyn Garden City	Athelstan Walk N	Unclassified	1
99CarParked3872Welwyn Garden CityAthelstan Walk NUnclassified Nose-In100CarParked3872Welwyn Garden CityAthelstan Walk NUnclassified Nose-In101CarParked3872Welwyn Garden CityAthelstan Walk NUnclassified Nose-In102LGVParked3873Welwyn Garden CityAthelstan Walk NUnclassified Nose-In102LGVParked3873Welwyn Garden CityAthelstan Walk NUnclassified Nose-In103CarParked3873Welwyn Garden CityAthelstan Walk NUnclassified Nose-In104CarParked3873Welwyn Garden CityAthelstan Walk NUnclassified Nose-In104CarParked3873Welwyn Garden CityAthelstan Walk NUnclassified Nose-In105CarParked3873Welwyn Garden CityAthelstan Walk NUnclassified Nose-In106CarParked3873Welwyn Garden CityAthelstan Walk NUnclassified Nose-In106CarParked3874Welwyn Garden CityAthelstan Walk NUnclassified Nose-In107CarParked3874Welwyn Garden CityAthelstan Walk NUnclassified Nose-In108LGVParked3874Welwyn Garden CityAthelstan Walk NUnclassified Nose-In109CarParked3874Welwyn Garden CityAthelstan Walk NUnclassified Nose-In110CarParked3874	98	Car	Parked			Athelstan Walk N	Unclassified Nose-In	1
100CarParked3872Welwyn Garden CityAthelstan Walk NUnclassified Nose-In101CarParked3872Welwyn Garden CityAthelstan Walk NUnclassified Nose-In102LGVParked3873Welwyn Garden CityAthelstan Walk NUnclassified Nose-In103CarParked3873Welwyn Garden CityAthelstan Walk NUnclassified Nose-In104CarParked3873Welwyn Garden CityAthelstan Walk NUnclassified Nose-In104CarParked3873Welwyn Garden CityAthelstan Walk NUnclassified Nose-In105CarParked3873Welwyn Garden CityAthelstan Walk NUnclassified Nose-In105CarParked3873Welwyn Garden CityAthelstan Walk NUnclassified Nose-In106CarParked3873Welwyn Garden CityAthelstan Walk NUnclassified Nose-In106CarParked3874Welwyn Garden CityAthelstan Walk NUnclassified Nose-In107CarParked3874Welwyn Garden CityAthelstan Walk NUnclassified Nose-In108LGVParked3874Welwyn Garden CityAthelstan Walk NUnclassified Nose-In109CarParked3874Welwyn Garden CityAthelstan Walk NUnclassified Nose-In110CarParked3874Welwyn Garden CityAthelstan Walk NUnclassified Nose-In110CarParked387								- 1
101CarParked3872Welwyn Garden CityAthelstan Walk NUnclassified Nose-In102LGVParked3873Welwyn Garden CityAthelstan Walk NUnclassified Nose-In103CarParked3873Welwyn Garden CityAthelstan Walk NUnclassified Nose-In104CarParked3873Welwyn Garden CityAthelstan Walk NUnclassified Nose-In104CarParked3873Welwyn Garden CityAthelstan Walk NUnclassified Nose-In105CarParked3873Welwyn Garden CityAthelstan Walk NUnclassified Nose-In106CarParked3873Welwyn Garden CityAthelstan Walk NUnclassified Nose-In106CarParked3874Welwyn Garden CityAthelstan Walk NUnclassified Nose-In107CarParked3874Welwyn Garden CityAthelstan Walk NUnclassified Nose-In108LGVParked3874Welwyn Garden CityAthelstan Walk NUnclassified Nose-In109CarParked3874Welwyn Garden CityAthelstan Walk NUnclassified Nose-In110CarParked3874Welwyn Garden CityAthelstan Walk NUnclassified Nose-In110CarParked3874Welwyn Garden CityAthelstan Walk NUnclassified Nose-In110CarParked3874Welwyn Garden CityAthelstan Walk NUnclassified Nose-In111CarParked387					, , ,			1
102LGVParked3873Welwyn Garden CityAthelstan Walk NUnclassified Nose-In103CarParked3873Welwyn Garden CityAthelstan Walk NUnclassified Nose-In104CarParked3873Welwyn Garden CityAthelstan Walk NUnclassified Nose-In104CarParked3873Welwyn Garden CityAthelstan Walk NUnclassified Nose-In105CarParked3873Welwyn Garden CityAthelstan Walk NUnclassified Nose-In106CarParked3873Welwyn Garden CityAthelstan Walk NUnclassified Nose-In106CarParked3874Welwyn Garden CityAthelstan Walk NUnclassified Nose-In107CarParked3874Welwyn Garden CityAthelstan Walk NUnclassified Nose-In108LGVParked3874Welwyn Garden CityAthelstan Walk NUnclassified Nose-In109CarParked3874Welwyn Garden CityAthelstan Walk NUnclassified Nose-In110CarParked3874Welwyn Garden CityAthelstan Walk NUnclassified Nose-In111CarParked3874Welwyn Garden CityAthelstan Walk NUnclassified Nose-In111CarParked3874Welwyn Garden CityAthelstan Walk NUnclassified Nose-In111CarParked3874Welwyn Garden CityAthelstan Walk NUnclassified Nose-In1112CarParked38								
103CarParked3873Welwyn Garden CityAthelstan Walk NUnclassified Nose-In104CarParked3873Welwyn Garden CityAthelstan Walk NUnclassified Nose-In105CarParked3873Welwyn Garden CityAthelstan Walk NUnclassified Nose-In106CarParked3873Welwyn Garden CityAthelstan Walk NUnclassified Nose-In106CarParked3873Welwyn Garden CityAthelstan Walk NUnclassified Nose-In107CarParked3874Welwyn Garden CityAthelstan Walk NUnclassified Nose-In108LGVParked3874Welwyn Garden CityAthelstan Walk NUnclassified Nose-In109CarParked3874Welwyn Garden CityAthelstan Walk NUnclassified Nose-In109CarParked3874Welwyn Garden CityAthelstan Walk NUnclassified Nose-In110CarParked3874Welwyn Garden CityAthelstan Walk NUnclassified Nose-In111CarParked3874Welwyn Garden CityAthelstan Walk NUnclassified Nose-In111CarParked3875Welwyn Garden CityAthelstan Walk NUnclassified Nose-In1112CarParked3875Welwyn Garden CityAthelstan Walk NUnclassified Nose-In113CarParked3875Welwyn Garden CityAthelstan Walk NUnclassified Nose-In113CarParked38					, ,			1
104CarParked3873Welwyn Garden CityAthelstan Walk NUnclassified Nose-In105CarParked3873Welwyn Garden CityAthelstan Walk NUnclassified Nose-In106CarParked3873Welwyn Garden CityAthelstan Walk NUnclassified Nose-In106CarParked3873Welwyn Garden CityAthelstan Walk NUnclassified Nose-In107CarParked3874Welwyn Garden CityAthelstan Walk NUnclassified Nose-In108LGVParked3874Welwyn Garden CityAthelstan Walk NUnclassified Nose-In109CarParked3874Welwyn Garden CityAthelstan Walk NUnclassified Nose-In109CarParked3874Welwyn Garden CityAthelstan Walk NUnclassified Nose-In110CarParked3874Welwyn Garden CityAthelstan Walk NUnclassified Nose-In111CarParked3874Welwyn Garden CityAthelstan Walk NUnclassified Nose-In111CarParked3874Welwyn Garden CityAthelstan Walk NUnclassified Nose-In112CarParked3875Welwyn Garden CityAthelstan Walk NUnclassified Nose-In113CarParked3875Welwyn Garden CityAthelstan Walk NUnclassified Nose-In	102	LGV	Parked	3873	Welwyn Garden City	Athelstan Walk N	Unclassified Nose-In	1
105CarParked3873Welwyn Garden CityAthelstan Walk NUnclassified Nose-In106CarParked3873Welwyn Garden CityAthelstan Walk NUnclassified Nose-In107CarParked3874Welwyn Garden CityAthelstan Walk NUnclassified Nose-In107CarParked3874Welwyn Garden CityAthelstan Walk NUnclassified Nose-In108LGVParked3874Welwyn Garden CityAthelstan Walk NUnclassified Nose-In109CarParked3874Welwyn Garden CityAthelstan Walk NUnclassified Nose-In110CarParked3874Welwyn Garden CityAthelstan Walk NUnclassified Nose-In110CarParked3874Welwyn Garden CityAthelstan Walk NUnclassified Nose-In111CarParked3874Welwyn Garden CityAthelstan Walk NUnclassified Nose-In111CarParked3875Welwyn Garden CityAthelstan Walk NUnclassified Nose-In112CarParked3875Welwyn Garden CityAthelstan Walk NUnclassified Nose-In113CarParked3875Welwyn Garden CityAthelstan Walk NUnclassified Nose-In	103	Car	Parked	3873	Welwyn Garden City	Athelstan Walk N	Unclassified Nose-In	1
106CarParked3873Welwyn Garden CityAthelstan Walk NUnclassified Nose-In107CarParked3874Welwyn Garden CityAthelstan Walk NUnclassified Nose-In108LGVParked3874Welwyn Garden CityAthelstan Walk NUnclassified Nose-In109CarParked3874Welwyn Garden CityAthelstan Walk NUnclassified Nose-In109CarParked3874Welwyn Garden CityAthelstan Walk NUnclassified Nose-In110CarParked3874Welwyn Garden CityAthelstan Walk NUnclassified Nose-In111CarParked3874Welwyn Garden CityAthelstan Walk NUnclassified Nose-In111CarParked3875Welwyn Garden CityAthelstan Walk NUnclassified Nose-In112CarParked3875Welwyn Garden CityAthelstan Walk NUnclassified Nose-In113CarParked3875Welwyn Garden CityAthelstan Walk NUnclassified Nose-In	104	Car	Parked	3873	Welwyn Garden City	Athelstan Walk N	Unclassified Nose-In	1
106CarParked3873Welwyn Garden CityAthelstan Walk NUnclassified Nose-In107CarParked3874Welwyn Garden CityAthelstan Walk NUnclassified Nose-In108LGVParked3874Welwyn Garden CityAthelstan Walk NUnclassified Nose-In109CarParked3874Welwyn Garden CityAthelstan Walk NUnclassified Nose-In109CarParked3874Welwyn Garden CityAthelstan Walk NUnclassified Nose-In110CarParked3874Welwyn Garden CityAthelstan Walk NUnclassified Nose-In111CarParked3874Welwyn Garden CityAthelstan Walk NUnclassified Nose-In111CarParked3874Welwyn Garden CityAthelstan Walk NUnclassified Nose-In112CarParked3875Welwyn Garden CityAthelstan Walk NUnclassified Nose-In113CarParked3875Welwyn Garden CityAthelstan Walk NUnclassified Nose-In113CarParked3875Welwyn Garden CityAthelstan Walk NUnclassified Nose-In	105	Car	Parked	3873	Welwyn Garden City	Athelstan Walk N	Unclassified Nose-In	1
107CarParked3874Welwyn Garden CityAthelstan Walk NUnclassified Nose-In108LGVParked3874Welwyn Garden CityAthelstan Walk NUnclassified Nose-In109CarParked3874Welwyn Garden CityAthelstan Walk NUnclassified Nose-In110CarParked3874Welwyn Garden CityAthelstan Walk NUnclassified Nose-In110CarParked3874Welwyn Garden CityAthelstan Walk NUnclassified Nose-In111CarParked3874Welwyn Garden CityAthelstan Walk NUnclassified Nose-In112CarParked3875Welwyn Garden CityAthelstan Walk NUnclassified Nose-In113CarParked3875Welwyn Garden CityAthelstan Walk NUnclassified Nose-In	106	Car	Parked		, ,	Athelstan Walk N	Unclassified Nose-In	1
108LGVParked3874Welwyn Garden CityAthelstan Walk NUnclassified Nose-In109CarParked3874Welwyn Garden CityAthelstan Walk NUnclassified Nose-In110CarParked3874Welwyn Garden CityAthelstan Walk NUnclassified Nose-In110CarParked3874Welwyn Garden CityAthelstan Walk NUnclassified Nose-In111CarParked3874Welwyn Garden CityAthelstan Walk NUnclassified Nose-In112CarParked3875Welwyn Garden CityAthelstan Walk NUnclassified Nose-In113CarParked3875Welwyn Garden CityAthelstan Walk NUnclassified Nose-In					, ,			- 1
109CarParked3874Welwyn Garden CityAthelstan Walk NUnclassified Nose-In110CarParked3874Welwyn Garden CityAthelstan Walk NUnclassified Nose-In111CarParked3874Welwyn Garden CityAthelstan Walk NUnclassified Nose-In111CarParked3875Welwyn Garden CityAthelstan Walk NUnclassified Nose-In112CarParked3875Welwyn Garden CityAthelstan Walk NUnclassified Nose-In113CarParked3875Welwyn Garden CityAthelstan Walk NUnclassified Nose-In					, ,			
110CarParked3874Welwyn Garden CityAthelstan Walk NUnclassified Nose-In111CarParked3874Welwyn Garden CityAthelstan Walk NUnclassified Nose-In112CarParked3875Welwyn Garden CityAthelstan Walk NUnclassified Nose-In112CarParked3875Welwyn Garden CityAthelstan Walk NUnclassified Nose-In113CarParked3875Welwyn Garden CityAthelstan Walk NUnclassified Nose-In					, ,			1
111 Car Parked 3874 Welwyn Garden City Athelstan Walk N Unclassified Nose-In 112 Car Parked 3875 Welwyn Garden City Athelstan Walk N Unclassified Nose-In 113 Car Parked 3875 Welwyn Garden City Athelstan Walk N Unclassified Nose-In								1
112 Car Parked 3875 Welwyn Garden City Athelstan Walk N Unclassified Nose-In 113 Car Parked 3875 Welwyn Garden City Athelstan Walk N Unclassified Nose-In	110	Car	Parked	3874	Welwyn Garden City	Athelstan Walk N	Unclassified Nose-In	1
113 Car Parked 3875 Welwyn Garden City Athelstan Walk N Unclassified Nose-In	111	Car	Parked	3874	Welwyn Garden City	Athelstan Walk N	Unclassified Nose-In	1
113 Car Parked 3875 Welwyn Garden City Athelstan Walk N Unclassified Nose-In	112	Car	Parked	3875	Welwyn Garden City	Athelstan Walk N	Unclassified Nose-In	1
	113	Car	Parked	3875	Welwyn Garden City	Athelstan Walk N	Unclassified Nose-In	1
T TTTEOV TRAINED TO JUVENVILLOTUCI CITAL LUCIPITI NATION IN TOTALOSTICA INDERTINOSE IN T			Parked		Welwyn Garden City	Athelstan Walk N	Unclassified Nose-In	1
111 Lot Parked 3875 Weinyn Garden City Athelstan Wain N Unclassified Nose-In 115 Car Parked 3875 Weinyn Garden City Athelstan Wain N Unclassified Nose-In					, ,			1
					, ,			1
117 Motorcycle Parked 3876 Welwyn Garden City Athelstan Walk N Unclassified Nose-In					, ,			1
118 Car Parked 3876 Welwyn Garden City Athelstan Walk N Unclassified Nose-In			Parked					1
119 Car Parked 3877 Welwyn Garden City Athelstan Walk N Unclassified Nose-In	119	Car	Parked	3877	Welwyn Garden City	Athelstan Walk N	Unclassified Nose-In	1
120 Car Parked 3877 Welwyn Garden City Athelstan Walk N Unclassified Nose-In	120	Car	Parked	3877	Welwyn Garden City	Athelstan Walk N	Unclassified Nose-In	1
121 Car Parked 4038 Welwyn Garden City Broadwater Crescent Unclassified	121	Car				Broadwater Crescent	Unclassified	1
122 Car Parked 4162 Welwyn Garden City Edgars Court Unclassified					, , ,			1
122 Car Parked 4102 Weiwyn Garden City Edgars Court Unclassified					, , ,	-		1
					, , ,	-		
124 Car Parked 4162 Welwyn Garden City Edgars Court Unclassified					, , ,	•		1
125 Car Parked 4159 Welwyn Garden City Edgars Court Unclassified						-		1
126 LGV Parked 4037 Welwyn Garden City Edgars Court Unclassified	126	LGV	Parked	4037	Welwyn Garden City	Edgars Court	Unclassified	1
127 Car Parked 4160 Welwyn Garden City Edgars Court Unclassified	127	Car	Parked	4160	Welwyn Garden City	Edgars Court	Unclassified	1
128 Car Parked 4161 Welwyn Garden City Edgars Court Unclassified			Parked			-	Unclassified	1
129 Car Parked 4161 Welwyn Garden City Edgars Court Unclassified								1
129 Car Parked 4101 Weiwyn Garden City Edgars Court Oriclassified 130 Car Parked 4161 Weiwyn Garden City Edgars Court Unclassified					, ,	-		1
					, , ,			
131 Car Parked 4148 Welwyn Garden City Broadwater Crescent Unclassified	131	Cdl	raiked	4148	weiwyn Garden City	broadwater Crescent	Unclassified	1

132	Car	Parked	4148	Welwyn Garden City	Broadwater Crescent	Unclassified	1
133	Car	Parked	4148	Welwyn Garden City	Broadwater Crescent	Unclassified	1
134	Car	Parked	4148	Welwyn Garden City	Broadwater Crescent	Unclassified	1
135		Parked		Welwyn Garden City	Broadwater Crescent	Unclassified	1
136		Parked		Welwyn Garden City	Broadwater Crescent	Unclassified	1
				, ,			
137	LGV	Parked		Welwyn Garden City	Broadwater Crescent	Unclassified	1
138		Parked	4096	Welwyn Garden City	Broadwater Crescent	Unclassified	1
139	Car	Parked	4096	Welwyn Garden City	Broadwater Crescent	Unclassified	1
140	LGV	Parked	4096	Welwyn Garden City	Broadwater Crescent	Unclassified	1
141	LGV	Parked	4095	Welwyn Garden City	Broadwater Crescent	Unclassified	1
142		Parked		Welwyn Garden City	Broadwater Crescent	Unclassified	1
				, ,			
143	Car	Parked		Welwyn Garden City	Goblins Green	Unclassified	1
144		Parked		Welwyn Garden City	Goblins Green	Dropped Kerb	1
145	Car	Parked	3925	Welwyn Garden City	Goblins Green	Dropped Kerb	1
146	Car	Parked	3925	Welwyn Garden City	Goblins Green	Dropped Kerb	1
147	Car	Parked	3906	Welwyn Garden City	Goblins Green	Dropped Kerb	1
		Parked		Welwyn Garden City	Goblins Green	Unclassified	1
				, ,			1
149		Parked		Welwyn Garden City	Goblins Green	Unclassified	
150		Parked		Welwyn Garden City	Goblins Green	Unclassified Nose-In	1
151	Car	Parked	3910	Welwyn Garden City	Goblins Green	Unclassified Nose-In	1
152	Car	Parked	3910	Welwyn Garden City	Goblins Green	Unclassified Nose-In	1
153		Parked	3909	Welwyn Garden City	Goblins Green	Unclassified Nose-In	1
155		Parked		Welwyn Garden City	Goblins Green	Unclassified Nose-In	1
155		Parked		Welwyn Garden City	Goblins Green	Unclassified Nose-In	1
156		Parked		Welwyn Garden City	Goblins Green	Unclassified Nose-In	1
157	Car	Parked	3911	Welwyn Garden City	Goblins Green	Unclassified Nose-In	1
158	Car	Parked	4140	Welwyn Garden City	Creswick Court	Unclassified	1
159	LGV	Parked	4140	Welwyn Garden City	Creswick Court	Unclassified	1
		Parked		Welwyn Garden City	Creswick Court	Unclassified Nose-In	1
		Parked				Unclassified Nose-In	
	Car			Welwyn Garden City	Creswick Court		1
162		Parked		Welwyn Garden City	Creswick Court	Unclassified Nose-In	1
163	Car	Parked	3916	Welwyn Garden City	Creswick Court	Unclassified Nose-In	1
164	Car	Parked	4141	Welwyn Garden City	Creswick Court	Unclassified	1
165	Car	Parked	4141	Welwyn Garden City	Creswick Court	Unclassified	1
		Parked		Welwyn Garden City	Creswick Court	Unclassified	1
				, ,			1
		Parked		Welwyn Garden City	Creswick Court	Unclassified	
		Parked		Welwyn Garden City	Creswick Court	Unclassified	1
169	Car	Parked	4141	Welwyn Garden City	Creswick Court	Unclassified	1
170	Car	Parked	4141	Welwyn Garden City	Creswick Court	Unclassified	1
171	Car	Parked	4141	Welwyn Garden City	Creswick Court	Unclassified	1
172	LGV	Parked	4141	Welwyn Garden City	Creswick Court	Unclassified	1
173	Car	Parked		Welwyn Garden City	Creswick Court	Unclassified	1
				, ,			1
174		Parked		Welwyn Garden City	Broadwater Crescent	Unclassified	
175		Parked		Welwyn Garden City	Broadwater Crescent	Unclassified	1
176	Car	Parked	3930	Welwyn Garden City	Broadwater Crescent	Dropped Kerb	1
177	Car	Parked	4121	Welwyn Garden City	Broadwater Crescent	Unclassified	1
178	OGV	Parked	4121	Welwyn Garden City	Broadwater Crescent	Unclassified	1
179		Parked		Welwyn Garden City	Broadwater Crescent	Unclassified	1
175		Parked		Welwyn Garden City	Broadwater Crescent	Unclassified	1
				, ,			
181		Parked		Welwyn Garden City	Broadwater Crescent	Dropped Kerb	1
182	Icar	Parked	4100	Welwyn Garden City	Athelstan Walk S	Unclassified	1
183		Parked		Welwyn Garden City	Athelstan Walk S	Unclassified	1
	Car		4100	Welwyn Garden City Welwyn Garden City	Athelstan Walk S Athelstan Walk S	Unclassified Unclassified	1
183 184	Car Car	Parked	4100 4100	, ,			
183 184 185	Car Car LGV	Parked Parked Parked	4100 4100 4100	Welwyn Garden City Welwyn Garden City	Athelstan Walk S Athelstan Walk S	Unclassified Unclassified	1
183 184 185 186	Car Car LGV Car	Parked Parked Parked Parked	4100 4100 4100 3951	Welwyn Garden City Welwyn Garden City Welwyn Garden City	Athelstan Walk S Athelstan Walk S Athelstan Walk S	Unclassified Unclassified Unclassified Nose-In	1 1 1
183 184 185 186 187	Car Car LGV Car Car	Parked Parked Parked Parked Parked	4100 4100 4100 3951 3951	Welwyn Garden City Welwyn Garden City Welwyn Garden City Welwyn Garden City	Athelstan Walk S Athelstan Walk S Athelstan Walk S Athelstan Walk S	Unclassified Unclassified Unclassified Nose-In Unclassified Nose-In	1 1 1 1
183 184 185 186 187 188	Car Car LGV Car Car Car	Parked Parked Parked Parked Parked Parked	4100 4100 3951 3951 3951	Welwyn Garden City Welwyn Garden City Welwyn Garden City Welwyn Garden City Welwyn Garden City	Athelstan Walk S Athelstan Walk S Athelstan Walk S Athelstan Walk S Athelstan Walk S	Unclassified Unclassified Unclassified Nose-In Unclassified Nose-In Unclassified Nose-In	1 1 1 1 1
183 184 185 186 187	Car Car LGV Car Car Car	Parked Parked Parked Parked Parked	4100 4100 3951 3951 3951	Welwyn Garden City Welwyn Garden City Welwyn Garden City Welwyn Garden City	Athelstan Walk S Athelstan Walk S Athelstan Walk S Athelstan Walk S	Unclassified Unclassified Unclassified Nose-In Unclassified Nose-In	1 1 1 1 1
183 184 185 186 187 188	Car Car LGV Car Car Car Car	Parked Parked Parked Parked Parked Parked	4100 4100 3951 3951 3951 3951 3951	Welwyn Garden City Welwyn Garden City Welwyn Garden City Welwyn Garden City Welwyn Garden City	Athelstan Walk S Athelstan Walk S Athelstan Walk S Athelstan Walk S Athelstan Walk S	Unclassified Unclassified Unclassified Nose-In Unclassified Nose-In Unclassified Nose-In	1
183 184 185 186 187 188 189	Car Car LGV Car Car Car Car Car Car	Parked Parked Parked Parked Parked Parked Parked	4100 4100 3951 3951 3951 3951 3951 3952	Welwyn Garden City Welwyn Garden City Welwyn Garden City Welwyn Garden City Welwyn Garden City Welwyn Garden City	Athelstan Walk S Athelstan Walk S Athelstan Walk S Athelstan Walk S Athelstan Walk S Athelstan Walk S	Unclassified Unclassified Unclassified Nose-In Unclassified Nose-In Unclassified Nose-In Unclassified Nose-In	
183 184 185 186 187 188 189 190 191	Car Car LGV Car Car Car Car Car Car	Parked Parked Parked Parked Parked Parked Parked Parked Parked	4100 4100 3951 3951 3951 3951 3952 3952	Welwyn Garden City Welwyn Garden City	Athelstan Walk S Athelstan Walk S	Unclassified Unclassified Nose-In Unclassified Nose-In Unclassified Nose-In Unclassified Nose-In Unclassified Nose-In Unclassified Nose-In	1 1 1 1 1 1 1 1 1
183 184 185 186 187 188 189 190 191 191	Car Car LGV Car Car Car Car Car Car Car Car	Parked Parked Parked Parked Parked Parked Parked Parked Parked Parked	4100 4100 3951 3951 3951 3951 3952 3952 3952	Welwyn Garden City Welwyn Garden City	Athelstan Walk S Athelstan Walk S	Unclassified Unclassified Nose-In Unclassified Nose-In Unclassified Nose-In Unclassified Nose-In Unclassified Nose-In Unclassified Nose-In Unclassified Nose-In	
183 184 185 186 187 188 189 190 191 191 192 193	Car Car LGV Car Car Car Car Car Car Car Car Car Car	Parked Parked Parked Parked Parked Parked Parked Parked Parked Parked Parked	4100 4100 3951 3951 3951 3951 3952 3952 3952 3952	Welwyn Garden City Welwyn Garden City	Athelstan Walk S Athelstan Walk S	Unclassified Unclassified Nose-In Unclassified Nose-In Unclassified Nose-In Unclassified Nose-In Unclassified Nose-In Unclassified Nose-In Unclassified Nose-In Unclassified Nose-In	
183 184 185 186 187 188 189 190 191 192 193 194	Car Car LGV Car Car Car Car Car Car Car Car Car Car	Parked Parked Parked Parked Parked Parked Parked Parked Parked Parked Parked Parked	4100 4100 3951 3951 3951 3952 3952 3952 3952 3952 4109	Welwyn Garden City Welwyn Garden City	Athelstan Walk S Athelstan Walk S	Unclassified Unclassified Nose-In Unclassified Nose-In Unclassified Nose-In Unclassified Nose-In Unclassified Nose-In Unclassified Nose-In Unclassified Nose-In Unclassified Nose-In Unclassified Nose-In	
183 184 185 186 187 188 189 190 191 192 193 194	Car Car LGV Car Car Car Car Car Car Car Car Car Car	Parked Parked Parked Parked Parked Parked Parked Parked Parked Parked Parked	4100 4100 3951 3951 3951 3952 3952 3952 3952 3952 4109	Welwyn Garden City Welwyn Garden City	Athelstan Walk S Athelstan Walk S	Unclassified Unclassified Nose-In Unclassified Nose-In Unclassified Nose-In Unclassified Nose-In Unclassified Nose-In Unclassified Nose-In Unclassified Nose-In Unclassified Nose-In	
183 184 185 186 187 188 189 190 191 192 193 194	Car Car Car Car Car Car Car Car Car Car	Parked Parked Parked Parked Parked Parked Parked Parked Parked Parked Parked Parked	4100 4100 3951 3951 3951 3952 3952 3952 3952 3952 4109 4109	Welwyn Garden City Welwyn Garden City	Athelstan Walk S Athelstan Walk S	Unclassified Unclassified Nose-In Unclassified Nose-In Unclassified Nose-In Unclassified Nose-In Unclassified Nose-In Unclassified Nose-In Unclassified Nose-In Unclassified Nose-In Unclassified Nose-In	
183 184 185 186 187 188 189 190 191 192 193 194 195	Car Car Car Car Car Car Car Car Car Car	Parked Parked Parked Parked Parked Parked Parked Parked Parked Parked Parked Parked Parked	4100 4100 3951 3951 3951 3952 3952 3952 3952 3952 4109 4109	Welwyn Garden City Welwyn Garden City	Athelstan Walk S Athelstan Walk S	Unclassified Unclassified Nose-In Unclassified Nose-In Unclassified Nose-In Unclassified Nose-In Unclassified Nose-In Unclassified Nose-In Unclassified Nose-In Unclassified Nose-In Unclassified Nose-In Unclassified	1 1 1 1 1 1 1 1 1 1 1 1 1 1 1 1 1 1 1
183 184 185 186 187 188 189 190 191 192 193 194 195 196 197	Car Car Car Car Car Car Car Car Car Car	Parked Parked Parked Parked Parked Parked Parked Parked Parked Parked Parked Parked Parked Parked Parked	4100 4100 3951 3951 3951 3952 3952 3952 3952 3952 4109 4109 4109	Welwyn Garden City Welwyn Garden City	Athelstan Walk S Athelstan Walk S	Unclassified Unclassified Nose-In Unclassified Nose-In Unclassified Nose-In Unclassified Nose-In Unclassified Nose-In Unclassified Nose-In Unclassified Nose-In Unclassified Nose-In Unclassified Unclassified Unclassified Unclassified Unclassified	1 1 1 1 1 1 1 1 1 1 1 1 1 1 1 1 1 1 1
183 184 185 186 187 188 189 190 191 192 193 194 195 196 197 198	Car Car Car Car Car Car Car Car Car Car	Parked Parked Parked Parked Parked Parked Parked Parked Parked Parked Parked Parked Parked Parked Parked	4100 4100 3951 3951 3951 3952 3952 3952 3952 3952 4109 4109 4109 3949	Welwyn Garden City Welwyn Garden City	Athelstan Walk S Athelstan Walk S	Unclassified Unclassified Nose-In Unclassified Nose-In Unclassified Nose-In Unclassified Nose-In Unclassified Nose-In Unclassified Nose-In Unclassified Nose-In Unclassified Nose-In Unclassified Nose-In Unclassified Unclassified	



Length of Classifications by Link (Metres)

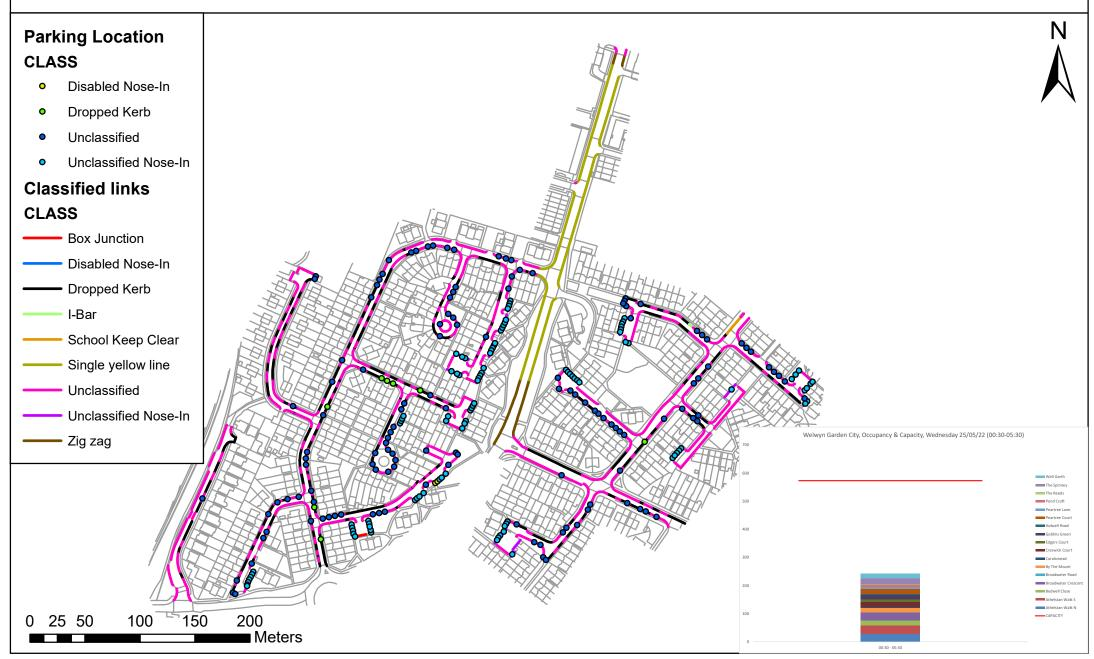
Link	Box Junction	Disabled Nose-In	Dropped Kerb	I-Bar	School Keep Clear	Single yellow line	Unclassified	Unclassified Nose-In	Zig zag	Grand Total
Athelstan Walk N	0.00	0.00	31.83	0.00	0.00	0.00	146.86	86.94	0.00	265.63
Athelstan Walk S	7.03	4.43	68.95	0.00	0.00	0.00	216.86	49.59	0.00	346.86
Bedwell Close	0.00	0.00	47.71	0.00	0.00	0.00	122.65	29.85	0.00	200.21
Broadwater Crescent	0.00	0.00	366.73	0.00	0.00	21.60	442.35	0.00	0.00	830.67
Broadwater Road	0.00	0.00	0.00	0.00	0.00	547.81	12.44	0.00	137.75	697.99
By The Mount	0.00	0.00	75.90	0.00	0.00	0.00	128.54	14.96	0.00	219.41
Coralsmead	0.00	0.00	137.42	0.00	0.00	0.00	201.02	0.00	0.00	338.43
Creswick Court	0.00	0.00	46.86	0.00	0.00	0.00	117.26	11.03	0.00	175.15
Edgars Court	0.00	0.00	51.35	0.00	0.00	0.00	151.48	0.00	0.00	202.83
Goblins Green	0.00	0.00	123.72	0.00	0.00	0.00	114.59	26.82	0.00	265.13
Holwell Road	0.00	0.00	114.41	0.00	0.00	0.00	201.65	0.00	0.00	316.06
Peartree Court	0.00	0.00	69.87	0.00	0.00	0.00	160.09	41.01	0.00	270.97
Peartree Lane	0.00	0.00	109.45	0.00	19.68	0.00	234.68	0.00	0.00	363.80
Pond Croft	0.00	0.00	32.98	0.00	0.00	0.00	188.26	30.32	0.00	251.56
The Reeds	0.00	0.00	94.97	0.00	0.00	0.00	224.87	0.00	0.00	319.84
The Spinney	0.00	0.00	20.31	0.00	0.00	0.00	136.77	19.57	0.00	176.65
Well Garth	0.00	0.00	73.58	4.63	0.00	0.00	142.12	22.92	0.00	243.25
Grand Total	7.03	4.43	1466.04	4.63	19.68	569.40	2942.49	333.01	137.75	5484.46

lated Capacity by Link (Official - No. of Sp

Link	Box Junction	Disabled Nose-In	Dropped Kerb	I-Bar	School Keep Clear	Single yellow line	Unclassified	Unclassified Nose-In	Zig zag	Grand Total
Athelstan Walk N	0	0	0	0	0	0	16	31	0	47
Athelstan Walk S	0	1	0	0	0	0	30	19	0	50
Bedwell Close	0	0	0	0	0	0	18	10	0	28
Broadwater Crescent	0	0	0	0	0	4	35	0	0	39
Broadwater Road	0	0	0	0	0	106	1	0	0	107
By The Mount	0	0	0	0	0	0	12	5	0	17
Coralsmead	0	0	0	0	0	0	16	0	0	16
Creswick Court	0	0	0	0	0	0	15	4	0	19
Edgars Court	0	0	0	0	0	0	20	0	0	20
Goblins Green	0	0	0	0	0	0	12	8	0	20
Holwell Road	0	0	0	0	0	0	27	0	0	27
Peartree Court	0	0	0	0	0	0	20	14	0	34
Peartree Lane	0	0	0	0	0	0	36	0	0	36
Pond Croft	0	0	0	0	0	0	22	12	0	34
The Reeds	0	0	0	0	0	0	35	0	0	35
The Spinney	0	0	0	0	0	0	12	7	0	19
Well Garth	0	0	0	0	0	0	16	9	0	25
Grand Total	0	1	0	0	0	110	343	119	0	573

NUMBER OF VEHICL	ES PARKED	(AT)	
		00:30 - 05:3	0
STREET NAME	САР	тот	%OCC
Athelstan Walk N	47	25	53.2%
Athelstan Walk S	50	33	66.0%
Bedwell Close	28	18	64.3%
Broadwater Crescent	39	26	66.7%
Broadwater Road	107	0	0.0%
By The Mount	17	16	94.1%
Coralsmead	16	4	25.0%
Creswick Court	19	16	84.2%
Edgars Court	20	9	45.0%
Goblins Green	20	15	75.0%
Holwell Road	27	4	14.8%
Peartree Court	34	19	55.9%
Peartree Lane	36	7	19.4%
Pond Croft	34	10	29.4%
The Reeds	35	3	8.6%
The Spinney	19	17	89.5%
Well Garth	25	16	64.0%
TOTAL	573	238	41.5%

Welwyn Garden City - Wednesday 25th May 2022 (00:30 - 05:30) Occupation & Capacity

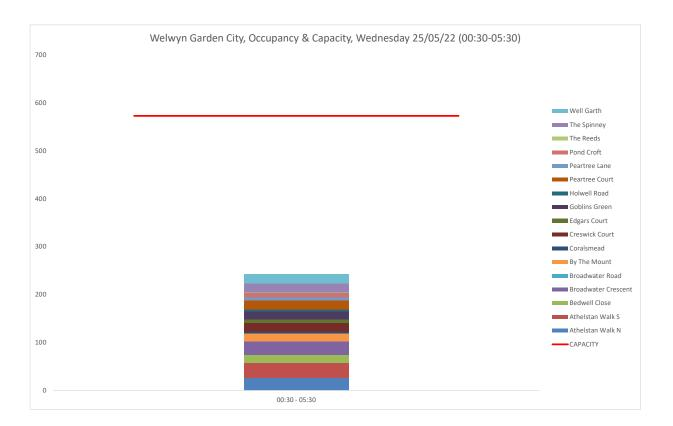




Streetwise Services Ltd <u>www.streetwiseservices.com</u> Tel: 01133 222 602 Email: <u>england@streetwiseservices.com</u>



Vehicle Occupancy by Link							
TIME PERIOD							
LINK							
	00:30 - 05:30						
Athelstan Walk N	28						
Athelstan Walk S	31						
Bedwell Close	17						
Broadwater Crescent	28						
Broadwater Road	0						
By The Mount	17						
Coralsmead	3						
Creswick Court	18						
Edgars Court	8						
Goblins Green	16						
Holwell Road	5						
Peartree Court	18						
Peartree Lane	6						
Pond Croft	10						
The Reeds	1						
The Spinney	19						
Well Garth	17						
OCCUPANCY	242						
CAPACITY	573						





OBJECTID	TOWN	LINK	CLASS	CAPACITY (Spaces)	NOTES	RESTRICTIONS	LENGTH (M)
3793	Welwyn Garden City	Broadwater Road	Zig zag	0			10.230204
	Welwyn Garden City	Broadwater Road	Single yellow line	24	CALCULATED		122.234986
	Welwyn Garden City	Broadwater Road		0			53.658003
-			Zig zag				
3797	Welwyn Garden City	Broadwater Road	Single yellow line	15	CALCULATED		78.443792
3798	Welwyn Garden City	Broadwater Road	Zig zag	0			63.982185
	Welwyn Garden City	Holwell Road	Dropped Kerb	0			16.170148
-							
	Welwyn Garden City	Holwell Road	Dropped Kerb	0			6.911916
3801	Welwyn Garden City	Holwell Road	Dropped Kerb	0			6.987792
3802	Welwyn Garden City	Holwell Road	Dropped Kerb	0			6.859312
	Welwyn Garden City	Holwell Road	Dropped Kerb	0			11.418308
3804	Welwyn Garden City	Holwell Road	Dropped Kerb	0			7.140567
3805	Welwyn Garden City	Holwell Road	Dropped Kerb	0			5.678232
3806	Welwyn Garden City	Holwell Road	Dropped Kerb	0			8.664515
	Welwyn Garden City	Holwell Road	Dropped Kerb	0			4.834238
3808	Welwyn Garden City	Holwell Road	Dropped Kerb	0			9.392665
3809	Welwyn Garden City	Holwell Road	Dropped Kerb	0			5.08548
3810	Welwyn Garden City	Holwell Road	Dropped Kerb	0			8.989409
				0			
	Welwyn Garden City	Peartree Court	Dropped Kerb				8.510189
3812	Welwyn Garden City	Peartree Court	Dropped Kerb	0			8.95054
3813	Welwyn Garden City	Peartree Court	Dropped Kerb	0			8.138992
	Welwyn Garden City	Peartree Court	Dropped Kerb	0			7.435209
3815	Welwyn Garden City	Peartree Court	Unclassified Nose-In	2			7.316078
	Welwyn Garden City	Peartree Court	Dropped Kerb	0			7.335265
3817	Welwyn Garden City	Peartree Court	Dropped Kerb	0			9.991922
	Welwyn Garden City	Peartree Court	Dropped Kerb	0			6.394813
	Welwyn Garden City	Peartree Court	Dropped Kerb	0			5.182024
	Welwyn Garden City	Peartree Court	Dropped Kerb	0			7.928653
	Welwyn Garden City	Peartree Lane	Dropped Kerb	0			9.871486
	Welwyn Garden City		Dropped Kerb	0			6.959352
		Peartree Lane					
	Welwyn Garden City	Peartree Lane	Dropped Kerb	0			5.373481
3824	Welwyn Garden City	The Spinney	Dropped Kerb	0			4.018085
-	Welwyn Garden City	The Spinney	Dropped Kerb	0			8.236419
				0			8.054606
	Welwyn Garden City	The Spinney	Dropped Kerb				
	Welwyn Garden City	The Spinney	Unclassified Nose-In	7			19.568655
3828	Welwyn Garden City	Peartree Court	Unclassified Nose-In	6	i li		16.757461
	Welwyn Garden City	Peartree Court	Unclassified Nose-In	4			11.412625
	Welwyn Garden City	Peartree Lane	Dropped Kerb	0			7.416321
3831	Welwyn Garden City	Peartree Lane	Dropped Kerb	0			8.78658
3832	Welwyn Garden City	Peartree Lane	Dropped Kerb	0			3.707029
3833		Peartree Lane	Dropped Kerb	0			4.776273
	, ,						
3834	Welwyn Garden City	Peartree Lane	School Keep Clear	0			19.67813
3835	Welwyn Garden City	Well Garth	Dropped Kerb	0			4.126897
3836	Welwyn Garden City	Well Garth	Dropped Kerb	0			9.090331
				0			
	Welwyn Garden City	Well Garth	Dropped Kerb				10.145155
3838	Welwyn Garden City	Well Garth	Dropped Kerb	0			8.243359
3839	Welwyn Garden City	Well Garth	Unclassified Nose-In	7	,		17.509713
3840		Well Garth	Unclassified Nose-In	2			5.407864
	, ,						
3841	, ,	Well Garth	Dropped Kerb	0			8.108957
3842	Welwyn Garden City	Well Garth	Dropped Kerb	0			8.632424
3843	Welwyn Garden City	Well Garth	Dropped Kerb	0			7.662436
	Welwyn Garden City	Well Garth	Dropped Kerb	0			8.006444
	Welwyn Garden City	Well Garth	Dropped Kerb	0			9.564966
3846	Welwyn Garden City	Well Garth	I-Bar	0			4.627034
3847	Welwyn Garden City	Bedwell Close	Unclassified Nose-In	4			12.1918
		Bedwell Close					
	Welwyn Garden City		Unclassified Nose-In	4			11.985407
	Welwyn Garden City	Bedwell Close	Dropped Kerb	0			9.111549
3850	Welwyn Garden City	Bedwell Close	Dropped Kerb	0			5.132009
3851	Welwyn Garden City	Bedwell Close	Unclassified Nose-In	2			5.667892
	Welwyn Garden City	Bedwell Close	Dropped Kerb	0			9.137136
	Welwyn Garden City	Bedwell Close	Dropped Kerb	0			8.538752
3854	Welwyn Garden City	Bedwell Close	Dropped Kerb	0			15.792075
	Welwyn Garden City	Peartree Lane	Dropped Kerb	0			14.151225
	Welwyn Garden City	Peartree Lane	Dropped Kerb	0			7.443914
	, ,						
	Welwyn Garden City	Pond Croft	Dropped Kerb	0			7.399758
3858	Welwyn Garden City	Pond Croft	Dropped Kerb	0			9.258012
3859	Welwyn Garden City	Pond Croft	Unclassified Nose-In	6			15.294566
	Welwyn Garden City	Pond Croft	Unclassified Nose-In	6			15.020566
	Welwyn Garden City	Pond Croft	Dropped Kerb	0			9.839775
3863	Welwyn Garden City	Pond Croft	Dropped Kerb	0			6.486547
	Welwyn Garden City	Peartree Lane	Dropped Kerb	0			9.310145
	Welwyn Garden City	Peartree Lane	Dropped Kerb	0			5.530089
	Welwyn Garden City	Peartree Lane	Dropped Kerb	0			13.842084
3867	Welwyn Garden City	Peartree Lane	Dropped Kerb	0			6.156248
	Welwyn Garden City	Peartree Lane	Dropped Kerb	0			6.121021
	Welwyn Garden City	Broadwater Road	Single yellow line		CALCULATED		92.948626
3870	Welwyn Garden City	Broadwater Crescent	Single yellow line	2	CALCULATED		10.389685
	Welwyn Garden City	Broadwater Crescent	Dropped Kerb	0			4.65451
		Athelstan Walk N		4			
	Welwyn Garden City		Unclassified Nose-In				10.144469
3873	Welwyn Garden City	Athelstan Walk N	Unclassified Nose-In	6			17.38655
3874	Welwyn Garden City	Athelstan Walk N	Unclassified Nose-In	5			14.876575
	Welwyn Garden City	Athelstan Walk N	Unclassified Nose-In	6			16.55295
3875		Athelstan Walk N	Unclassified Nose-In	5			14.048932
3875 3876	Welwyn Garden City						13.93422
3875 3876	Welwyn Garden City Welwyn Garden City	Athelstan Walk N	Unclassified Nose-In	5			
3875 3876 3877			Unclassified Nose-In Dropped Kerb	5			4.377202
3875 3876 3877 3878	Welwyn Garden City Welwyn Garden City	Athelstan Walk N Athelstan Walk N	Dropped Kerb	0			4.377202
3875 3876 3877 3878 3878 3879	Welwyn Garden City Welwyn Garden City Welwyn Garden City	Athelstan Walk N Athelstan Walk N Athelstan Walk N	Dropped Kerb Dropped Kerb	0			4.377202 4.060607
3875 3876 3877 3878 3879 3880	Welwyn Garden City Welwyn Garden City	Athelstan Walk N Athelstan Walk N	Dropped Kerb	0			4.377202

	-				-		
	2 Welwyn Garden City	Athelstan Walk N	Dropped Kerb	0			4.978111
	3 Welwyn Garden City	Athelstan Walk N	Dropped Kerb	0			10.773579
-	4 Welwyn Garden City	Broadwater Crescent	Dropped Kerb	0			22.712657
	5 Welwyn Garden City	Edgars Court	Dropped Kerb	0			7.40543
	6 Welwyn Garden City	Edgars Court	Dropped Kerb	0			2.331805
	7 Welwyn Garden City	Edgars Court	Dropped Kerb	0			8.569271
	8 Welwyn Garden City 9 Welwyn Garden City	Edgars Court	Dropped Kerb	0			12.824082
		Edgars Court Edgars Court	Dropped Kerb	0			4.406566
	0 Welwyn Garden City		Dropped Kerb	0			4.406566
-	1 Welwyn Garden City	Edgars Court	Dropped Kerb	0			
-	2 Welwyn Garden City 3 Welwyn Garden City	Edgars Court Broadwater Crescent	Dropped Kerb	0			4.037476
-	4 Welwyn Garden City	Broadwater Crescent	Dropped Kerb Dropped Kerb	0			7.932499
	5 Welwyn Garden City	Broadwater Crescent	Dropped Kerb	0			8.871464
	6 Welwyn Garden City	Broadwater Crescent	Dropped Kerb	0			7.317037
	7 Welwyn Garden City	Broadwater Crescent	Dropped Kerb	0			9.424248
	8 Welwyn Garden City	Broadwater Crescent	Dropped Kerb	0			6.56989
	9 Welwyn Garden City	Broadwater Crescent	Dropped Kerb	0			2.836147
-	0 Welwyn Garden City	Goblins Green	Dropped Kerb	0			2.377579
	1 Welwyn Garden City	Goblins Green	Dropped Kerb	0			7.273179
	2 Welwyn Garden City	Goblins Green	Dropped Kerb	0			9.235469
	3 Welwyn Garden City	Goblins Green	Dropped Kerb	0			9.36449
	4 Welwyn Garden City	Goblins Green	Dropped Kerb	0			8.35833
	5 Welwyn Garden City	Goblins Green	Dropped Kerb	0			4.97634
	6 Welwyn Garden City	Goblins Green	Dropped Kerb	0			8.73771
	7 Welwyn Garden City	Goblins Green	Dropped Kerb	0	1		8.403449
390	8 Welwyn Garden City	Goblins Green	Dropped Kerb	0			7.703402
	9 Welwyn Garden City	Goblins Green	Unclassified Nose-In	3			9.753589
391	0 Welwyn Garden City	Goblins Green	Unclassified Nose-In	3			9.935416
391	1 Welwyn Garden City	Goblins Green	Unclassified Nose-In	2			7.13477
391	2 Welwyn Garden City	Goblins Green	Dropped Kerb	0			7.91679
391	3 Welwyn Garden City	Goblins Green	Dropped Kerb	0			5.29420
	4 Welwyn Garden City	Goblins Green	Dropped Kerb	0			9.18674
	5 Welwyn Garden City	Creswick Court	Dropped Kerb	0			3.684497
391	6 Welwyn Garden City	Creswick Court	Unclassified Nose-In	4			11.028259
-	7 Welwyn Garden City	Creswick Court	Dropped Kerb	0			7.340561
-	8 Welwyn Garden City	Creswick Court	Dropped Kerb	0			7.962213
	9 Welwyn Garden City	Creswick Court	Dropped Kerb	0			9.311942
	0 Welwyn Garden City	Creswick Court	Dropped Kerb	0			6.600761
	1 Welwyn Garden City	Creswick Court	Dropped Kerb	0			4.19293
	2 Welwyn Garden City	Creswick Court	Dropped Kerb	0			4.454193
	3 Welwyn Garden City	Creswick Court	Dropped Kerb	0			3.310589
-	4 Welwyn Garden City	Goblins Green	Dropped Kerb	0			1.785714
	5 Welwyn Garden City	Goblins Green	Dropped Kerb	0			23.923899
	6 Welwyn Garden City	Goblins Green	Dropped Kerb	0			6.619365
	7 Welwyn Garden City	Goblins Green	Dropped Kerb	0			2.565706
	8 Welwyn Garden City	Broadwater Crescent	Dropped Kerb	0			4.484096
	9 Welwyn Garden City	Broadwater Crescent	Dropped Kerb	0			7.80858
	0 Welwyn Garden City	Broadwater Crescent	Dropped Kerb	0			9.359664
393	1 Welwyn Garden City 2 Welwyn Garden City	Broadwater Crescent Broadwater Crescent	Dropped Kerb Dropped Kerb	0			5.43389
		Broadwater Crescent Broadwater Crescent		0			
	3 Welwyn Garden City 4 Welwyn Garden City	Broadwater Crescent Broadwater Crescent	Dropped Kerb Dropped Kerb	0			8.093288
	5 Welwyn Garden City	Broadwater Crescent	Dropped Kerb	0			4.719734
	6 Welwyn Garden City	Broadwater Crescent	Dropped Kerb	0			8.360258
	7 Welwyn Garden City	Broadwater Crescent	Dropped Kerb	0			6.87136
	8 Welwyn Garden City	Broadwater Crescent	Dropped Kerb	0			7.180226
	9 Welwyn Garden City	Athelstan Walk S	Dropped Kerb	0			15.964906
	0 Welwyn Garden City	Athelstan Walk S	Dropped Kerb	0			12.27200
	1 Welwyn Garden City	Athelstan Walk S	Dropped Kerb	0			9.98111
-	2 Welwyn Garden City	Athelstan Walk S	Dropped Kerb	0			2.522056
	3 Welwyn Garden City	Athelstan Walk S	Dropped Kerb	0			3.67410
	4 Welwyn Garden City	Athelstan Walk S	Dropped Kerb	0			4.107753
	5 Welwyn Garden City	Athelstan Walk S	Dropped Kerb	0			4.092289
	6 Welwyn Garden City	Athelstan Walk S	Dropped Kerb	0			6.477522
	7 Welwyn Garden City	Athelstan Walk S	Disabled Nose-In		CALCULATED		4.43187
394	8 Welwyn Garden City	Athelstan Walk S	Unclassified Nose-In	4			10.759732
394	9 Welwyn Garden City	Athelstan Walk S	Unclassified Nose-In	5			13.559984
	0 Welwyn Garden City	Athelstan Walk S	Dropped Kerb	0			4.26383
395	1 Welwyn Garden City	Athelstan Walk S	Unclassified Nose-In	5			12.62071
	2 Welwyn Garden City	Athelstan Walk S	Unclassified Nose-In	5			12.64950
	3 Welwyn Garden City	Athelstan Walk S	Box Junction	0			7.02899
	4 Welwyn Garden City	Athelstan Walk S	Dropped Kerb	0			5.59676
	5 Welwyn Garden City	Broadwater Crescent	Dropped Kerb	0			6.39733
	6 Welwyn Garden City	Broadwater Crescent	Dropped Kerb	0			11.12101
	7 Welwyn Garden City	Broadwater Crescent	Dropped Kerb	0			5.93744
	8 Welwyn Garden City	Broadwater Crescent	Dropped Kerb	0			7.31111
	9 Welwyn Garden City	Broadwater Crescent	Dropped Kerb	0			4.18718
	0 Welwyn Garden City	Broadwater Crescent	Dropped Kerb	0			3.50833
	1 Welwyn Garden City	Broadwater Crescent	Dropped Kerb	0			7.80033
	2 Welwyn Garden City	Broadwater Crescent	Dropped Kerb	0			8.11668
	3 Welwyn Garden City	Broadwater Crescent	Dropped Kerb	0			3.82939
	4 Welwyn Garden City	Broadwater Crescent	Dropped Kerb	0			4.10571
	5 Welwyn Garden City	By The Mount	Dropped Kerb	0			12.3960
	6 Welwyn Garden City	By The Mount	Dropped Kerb	0			2.61629
396		By The Mount	Unclassified Nose-In	5			14.96412
396 396	7 Welwyn Garden City			0			5.52244
396 396 396	8 Welwyn Garden City	By The Mount	Dropped Kerb	-			a = a = 1 -
396 396 396 396	8 Welwyn Garden City 9 Welwyn Garden City	By The Mount By The Mount	Dropped Kerb	0			3.58510
396 396 396 396 396 397	8 Welwyn Garden City 9 Welwyn Garden City 0 Welwyn Garden City	By The Mount By The Mount By The Mount	Dropped Kerb Dropped Kerb	0			5.09705
396 396 396 396 396 397 397	8 Welwyn Garden City 9 Welwyn Garden City 0 Welwyn Garden City 1 Welwyn Garden City	By The Mount By The Mount By The Mount By The Mount	Dropped Kerb Dropped Kerb Dropped Kerb	0			5.09705 9.46892
396 396 396 396 396 397 397 397	8 Welwyn Garden City 9 Welwyn Garden City 0 Welwyn Garden City	By The Mount By The Mount By The Mount	Dropped Kerb Dropped Kerb	0			5.09705

 3975 Welwy	yn Garden City	By The Mount	Dropped Kerb	0		7.771468
		By The Mount		0		4.898217
		Broadwater Crescent		0		6.233288
		Broadwater Crescent		0		-
	, ,					5.151494
 		Broadwater Crescent		0		18.034
3980 Welwy	yn Garden City	Broadwater Crescent	Dropped Kerb	0		5.582187
3981 Welwy	yn Garden City	Broadwater Crescent	Dropped Kerb	0		9.545893
3982 Welwy	yn Garden City	Coralsmead	Dropped Kerb	0		14.647194
	yn Garden City	Coralsmead		0		9.379848
	yn Garden City	Coralsmead		0		9.185409
 3985 Welwy	yn Garden City	Coralsmead	Dropped Kerb	0		9.076045
3986 Welwy	yn Garden City	Coralsmead	Dropped Kerb	0		9.546928
		Coralsmead		0		10.021985
	yn Garden City	Coralsmead		0		7.020709
 						-
		Coralsmead		0		8.330785
 3990 Welwy	yn Garden City	Coralsmead	Dropped Kerb	0		8.562527
3991 Welwy	yn Garden City	Coralsmead	Dropped Kerb	0		9.049193
	yn Garden City	Coralsmead		0		10.059589
		Coralsmead		0		4.664667
		Coralsmead		0		16.274943
3995 Welwy	yn Garden City	Coralsmead	Dropped Kerb	0		6.192819
3996 Welwy	yn Garden City	Coralsmead	Dropped Kerb	0		2.758332
3997 Welwy	yn Garden City	Coralsmead	Dropped Kerb	0		2.645633
 - /		Broadwater Crescent		0		8.606327
 		Broadwater Crescent		0		5.041459
 		Broadwater Crescent		0		11.159959
4001 Welwy	yn Garden City	Broadwater Crescent	Dropped Kerb	0		5.883559
		Broadwater Crescent		0		8.057503
		Broadwater Crescent		0		7.824096
		Broadwater Crescent		0		5.313169
		Broadwater Crescent		0		10.103173
4006 Welwy	yn Garden City	Broadwater Crescent	Dropped Kerb	0		8.420509
		Broadwater Crescent		0		7.764906
		Broadwater Crescent		0		8.970131
 		Broadwater Crescent		0		4.275764
		Broadwater Crescent	Single yellow line	2 CALCULATED	M-SAT 8AM-6PM NO LOADING M-F 8-9AM 5-6PM	11.209424
4011 Welwy	yn Garden City	Broadwater Road	Single yellow line 2	2 CALCULATED	M-SAT 8AM-6PM NO LOADING M-F 8-9AM 5-6PM	112.247802
		Broadwater Road		0		9.878711
		The Reeds	0.0	3 CALCULATED		18.581151
 						-
	, ,	The Reeds		8 CALCULATED		40.077157
 4015 Welwy	yn Garden City	The Reeds	Dropped Kerb	0		4.740451
4016 Welwy	yn Garden City	The Reeds	Dropped Kerb	0		7.042181
		The Reeds		0		7.188501
 		The Reeds		0		7.112439
				0		
		The Reeds				6.271419
		The Reeds		0		7.926841
4021 Welwy	yn Garden City	The Reeds	Dropped Kerb	0		5.893779
4022 Welwy	yn Garden City	The Reeds	Dropped Kerb	0		10.249981
		The Reeds		0		6.002298
 				0		
 		The Reeds				6.030034
 4025 Welwy						
		The Reeds		0		5.419266
4026 Welwy	yn Garden City	The Reeds		0		5.419266 5.166975
			Dropped Kerb			-
4027 Welwy	yn Garden City	The Reeds The Reeds	Dropped Kerb Dropped Kerb	0		5.166975 6.968246
4027 Welwyr 4028 Welwyr	yn Garden City yn Garden City	The Reeds The Reeds Peartree Lane	Dropped Kerb Dropped Kerb Unclassified	0 0 0		5.166975 6.968246 3.935557
 4027 Welwyr 4028 Welwyr 4029 Welwyr	yn Garden City yn Garden City yn Garden City	The Reeds The Reeds Peartree Lane Broadwater Crescent	Dropped Kerb Dropped Kerb Unclassified Unclassified	0 0 0 0 UNSUITABLE FOR PARKING		5.166975 6.968246 3.935557 14.741568
4027 Welwyr 4028 Welwyr 4029 Welwyr 4030 Welwyr	yn Garden City yn Garden City yn Garden City yn Garden City	The Reeds The Reeds Peartree Lane Broadwater Crescent Coralsmead	Dropped Kerb Dropped Kerb Unclassified Unclassified Unclassified	0 0 0 0 UNSUITABLE FOR PARKING 0 UNSUITABLE FOR PARKING		5.166975 6.968246 3.935557 14.741568 8.386107
 4027 Welwyr 4028 Welwyr 4029 Welwyr 4030 Welwyr	yn Garden City yn Garden City yn Garden City yn Garden City	The Reeds The Reeds Peartree Lane Broadwater Crescent	Dropped Kerb Dropped Kerb Unclassified Unclassified Unclassified	0 0 0 0 UNSUITABLE FOR PARKING		5.166975 6.968246 3.935557 14.741568
 4027 Welwyr 4028 Welwyr 4029 Welwyr 4030 Welwyr 4031 Welwyr	yn Garden City yn Garden City yn Garden City yn Garden City yn Garden City	The Reeds The Reeds Peartree Lane Broadwater Crescent Coralsmead	Dropped Kerb Dropped Kerb Unclassified Unclassified Unclassified Unclassified 1	0 0 0 0 UNSUITABLE FOR PARKING 0 UNSUITABLE FOR PARKING		5.166975 6.968246 3.935557 14.741568 8.386107
 4027 Welwyr 4028 Welwyr 4029 Welwyr 4030 Welwyr 4031 Welwyr 4032 Welwyr	yn Garden City yn Garden City yn Garden City yn Garden City yn Garden City yn Garden City	The Reeds The Reeds Peartree Lane Broadwater Crescent Coralsmead Holwell Road	Dropped Kerb Dropped Kerb Unclassified Unclassified Unclassified Unclassified Unclassified Unclassified 1	0 0 0 0 UNSUITABLE FOR PARKING 0 UNSUITABLE FOR PARKING 5 CALCULATED		5.166975 6.968246 3.935557 14.741568 8.386107 75.644184
4027 Welwyr 4028 Welwyr 4029 Welwyr 4030 Welwyr 4031 Welwyr 4032 Welwyr 4033 Welwyr	yn Garden City yn Garden City yn Garden City yn Garden City yn Garden City yn Garden City yn Garden City	The Reeds The Reeds Peartree Lane Broadwater Crescent Coralsmead Holwell Road Broadwater Crescent Holwell Road	Dropped Kerb Dropped Kerb Unclassified Unclassified Unclassified Unclassified Unclassified Dropped Kerb Unclassified Dropped Kerb	0 0 0 0 0 UNSUITABLE FOR PARKING 0 UNSUITABLE FOR PARKING 0 UNSUITABLE FOR PARKING 0		5.166975 6.968246 3.935557 14.741568 8.386107 75.644184 28.498789 10.989074
4027 Welwyr 4028 Welwyr 4029 Welwyr 4030 Welwyr 4031 Welwyr 4032 Welwyr 4033 Welwyr 4034 Welwyr	yn Garden City yn Garden City	The Reeds The Reeds Peartree Lane Broadwater Crescent Coralsmead Holwell Road Broadwater Crescent Holwell Road Bedwell Close	Dropped Kerb Dropped Kerb Unclassified Unclassified Unclassified Unclassified Dropped Kerb Unclassified	0 0 0 0 0 UNSUITABLE FOR PARKING 0 UNSUITABLE FOR PARKING 5 CALCULATED 0 5 CALCULATED		5.166975 6.968246 3.935557 14.741568 8.386107 75.644184 28.498789 10.989074 28.408341
4027 Welwyr 4028 Welwyr 4029 Welwyr 4030 Welwyr 4031 Welwyr 4032 Welwyr 4033 Welwyr 4034 Welwyr 4035 Welwyr	yn Garden City yn Garden City	The Reeds The Reeds Peartree Lane Broadwater Crescent Coralsmead Holwell Road Broadwater Crescent Holwell Road Bedwell Close Broadwater Road	Dropped Kerb Dropped Kerb Unclassified Unclassified Unclassified Unclassified Dropped Kerb Unclassified Unclassified Unclassified Unclassified	0 0 0 0 0 0 0 0 0 0 0 0 0 0 0 0 0 0 0		5.166975 6.968246 3.935557 14.741568 8.386107 75.644184 28.498789 10.989074 28.408341 4.642512
4027 Welwyr 4028 Welwyr 4029 Welwyr 4030 Welwyr 4031 Welwyr 4032 Welwyr 4033 Welwyr 4034 Welwyr 4035 Welwyr 4037 Welwyr	yn Garden City yn Garden City	The Reeds The Reeds Peartree Lane Broadwater Crescent Coraismead Holwell Road Broadwater Crescent Holwell Road Bedwell Close Bedwell Close Edgars Court	Dropped Kerb Dropped Kerb Unclassified Unclassified Unclassified Unclassified Unclassified Dropped Kerb Unclassified Unclassified Unclassified Unclassified Unclassified Unclassified Unclassified Unclassified Unclassified	0 0 0 0 0 UNSUITABLE FOR PARKING 0 UNSUITABLE FOR PARKING 5 CALCULATED 0 5 CALCULATED 0 6 CALCULATED		5.166975 6.968246 3.935557 14.741568 8.386107 75.644184 28.498789 10.989074 28.408341 4.642512 31.332245
4027 Welwyr 4028 Welwyr 4029 Welwyr 4030 Welwyr 4031 Welwyr 4032 Welwyr 4033 Welwyr 4034 Welwyr 4035 Welwyr 4037 Welwyr	yn Garden City yn Garden City	The Reeds The Reeds Peartree Lane Broadwater Crescent Coralsmead Holwell Road Broadwater Crescent Holwell Road Bedwell Close Broadwater Road	Dropped Kerb Dropped Kerb Unclassified Unclassified Unclassified Unclassified Unclassified Dropped Kerb Unclassified Unclassified Unclassified Unclassified Unclassified Unclassified	0 0 0 0 0 0 0 0 0 0 0 0 0 0 0 0 0 0 0		5.166975 6.968246 3.935557 14.741568 8.386107 75.644184 28.498789 10.989074 28.408341 4.642512
4027 Welwyr 4028 Welwyr 4029 Welwyr 4030 Welwyr 4031 Welwyr 4032 Welwyr 4033 Welwyr 4034 Welwyr 4035 Welwyr 4037 Welwyr	yn Garden City yn Garden City	The Reeds The Reeds Peartree Lane Broadwater Crescent Coraismead Holwell Road Broadwater Crescent Holwell Road Bedwell Close Bedwell Close Edgars Court	Dropped Kerb Dropped Kerb Unclassified	0 0 0 0 0 UNSUITABLE FOR PARKING 0 UNSUITABLE FOR PARKING 5 CALCULATED 0 5 CALCULATED 0 6 CALCULATED		5.166975 6.968246 3.935557 14.741568 8.386107 75.644184 28.498789 10.989074 28.408341 4.642512 31.332245
4027 Welwyr 4028 Welwyr 4029 Welwyr 4030 Welwyr 4031 Welwyr 4032 Welwyr 4033 Welwyr 4034 Welwyr 4035 Welwyr 4037 Welwyr 4038 Welwyr	yn Garden City yn Garden City	The Reeds The Reeds Peartree Lane Broadwater Crescent Coralsmead Holwell Road Broadwater Crescent Holwell Road Bedwell Close Broadwater Road Edgars Court Broadwater Crescent Broadwater Crescent	Dropped Kerb Dropped Kerb Unclassified	0 0 0 0 0 0 0 0 0 0 0 0 5 CALCULATED 0 0 6 CALCULATED 0 6 CALCULATED 4 CALCULATED 0 0 0 0 0 0 0 0 0 0 0 0 0		5.166975 6.968246 3.935557 14.741568 8.386107 75.644184 28.498789 10.989074 28.408341 4.642512 31.332245 21.760346
4027 Welwyr 4028 Welwyr 4029 Welwyr 4030 Welwyr 4031 Welwyr 4032 Welwyr 4033 Welwyr 4034 Welwyr 4035 Welwyr 4035 Welwyr 4038 Welwyr 4038 Welwyr	yn Garden City yn Garden City	The Reeds The Reeds Peartree Lane Broadwater Crescent Coralsmead Holwell Road Broadwater Crescent Holwell Road Bedwell Close Broadwater Road Edgars Court Broadwater Crescent Broadwater Crescent Broadwater Crescent	Dropped Kerb Dropped Kerb Unclassified Unclassified Unclassified Unclassified Unclassified Dropped Kerb Unclassified	0 0 0 0 0 0 0 0 0 0 0 0 5 CALCULATED 0 5 CALCULATED 0 6 CALCULATED 0 0 0 0 0 0 0 0 0 0 0 0 0		5.166975 6.968246 3.935557 14.741568 8.386107 75.644184 28.498789 10.989074 28.408341 4.642512 31.332245 21.760346 17.328294 16.088443
4027 Welwyr 4028 Welwyr 4029 Welwyr 4030 Welwyr 4031 Welwyr 4032 Welwyr 4033 Welwyr 4034 Welwyr 4035 Welwyr 4037 Welwyr 4038 Welwyr 4039 Welwyr 4039 Welwyr	yn Garden City yn Garden City	The Reeds The Reeds Peartree Lane Broadwater Crescent Coralsmead Holwell Road Broadwater Crescent Holwell Road Bedwell Close Broadwater Crescent Broadwater Crescent Broadwater Crescent Broadwater Rosad Eroadwater Rosad	Dropped Kerb Dropped Kerb Unclassified Single yellow line 1	0 0 0 0 0 0 0 0 0 0 0 0 5 CALCULATED 0 5 CALCULATED 0 6 6 CALCULATED 0 6 6 CALCULATED 0 0 0 0 0 0 0 0 0 0 0 0 0		5.166975 6.968246 3.935557 14.741568 8.386107 75.644184 28.498789 10.989074 28.408341 4.642512 31.332245 21.760346 17.328294 4.6088443 65.529718
4027 Welwyr 4028 Welwyr 4029 Welwyr 4030 Welwyr 4031 Welwyr 4032 Welwyr 4032 Welwyr 4033 Welwyr 4035 Welwyr 4037 Welwyr 4038 Welwyr 4039 Welwyr 4040 Welwyr 4041 Welwyr	yn Garden City yn Garden City	The Reeds The Reeds Peartree Lane Broadwater Crescent Coralsmead Holwell Road Broadwater Crescent Holwell Road Bedwell Close Broadwater Road Edgars Court Broadwater Crescent Droadwater Crescent The Crescent Droadwater Crescent	Dropped Kerb Dropped Kerb Unclassified Uncla	0 0 0 0 0 0 0 0 0 0 0 0 0 0 0 0 0 0 0		5.166975 6.968246 3.935557 14.741568 8.386107 75.644184 28.498789 10.989074 28.408341 4.642512 31.332245 21.760346 17.328294 16.088443 5.270542 5.270472
4027 Welwyr 4028 Welwyr 4029 Welwyr 4030 Welwyr 4031 Welwyr 4031 Welwyr 4032 Welwyr 4033 Welwyr 4035 Welwyr 4035 Welwyr 4037 Welwyr 4039 Welwyr 4039 Welwyr 4039 Welwyr 4040 Welwyr 4041 Welwyr	yn Garden City yn Garden City	The Reeds The Reeds Peartree Lane Proadwater Crescent Coralsmead Holwell Road Broadwater Crescent Holwell Road Bedwell Close Broadwater Road Edgars Court Broadwater Crescent Broadwater C	Dropped Kerb Dropped Kerb Unclassified	0 0 0 0 0 0 0 0 0 0 0 0 5 CALCULATED 0 0 5 CALCULATED 0 0 0 0 0 0 0 0 0 0 0 0 0		5.166975 6.968246 3.935557 14.741568 8.386107 75.644184 28.498789 10.989074 28.408341 4.642512 31.332245 21.760346 17.328294 16.088443 65.529718 5.270472 7.88862
4027 Welwyr 4028 Welwyr 4029 Welwyr 4030 Welwyr 4031 Welwyr 4031 Welwyr 4032 Welwyr 4033 Welwyr 4035 Welwyr 4035 Welwyr 4037 Welwyr 4039 Welwyr 4039 Welwyr 4039 Welwyr 4040 Welwyr 4041 Welwyr	yn Garden City yn Garden City	The Reeds The Reeds Peartree Lane Broadwater Crescent Coralsmead Holwell Road Broadwater Crescent Holwell Road Bedwell Close Broadwater Road Edgars Court Broadwater Crescent Droadwater Crescent The Crescent Droadwater Crescent	Dropped Kerb Dropped Kerb Unclassified	0 0 0 0 0 0 0 0 0 0 0 0 0 0 0 0 0 0 0		5.166975 6.968246 3.935557 14.741568 8.386107 75.644184 28.498789 10.989074 28.408341 4.642512 31.332245 21.760346 17.328294 16.088443 5.270542 5.270472
4027 Weiwyn 4028 Weiwyn 4029 Weiwyn 4030 Weiwyn 4031 Weiwyn 4031 Weiwyn 4033 Weiwyn 4033 Weiwyn 4033 Weiwyn 4034 Weiwyn 4035 Weiwyn 4036 Weiwyn 4037 Weiwyn 4038 Weiwyn 4039 Weiwyn 4040 Weiwyn 4041 Weiwyn 4042 Weiwyn 4043 Weiwyn 4044 Weiwyn	yn Garden City yn Garden City	The Reeds The Reeds Peartree Lane Proadwater Crescent Coralsmead Holwell Road Broadwater Crescent Holwell Road Bedwell Close Broadwater Road Edgars Court Broadwater Crescent Broadwater C	Dropped Kerb Dropped Kerb Unclassified	0 0 0 0 0 0 0 0 0 0 0 0 5 CALCULATED 0 0 5 CALCULATED 0 0 0 0 0 0 0 0 0 0 0 0 0		5.166975 6.968246 3.935557 14.741568 8.386107 75.644184 28.498789 10.989074 28.408341 4.642512 31.332245 21.760346 17.328294 16.088443 65.529718 5.270472 7.88862
4027 Welwyn 4028 Welwyn 4029 Welwyn 4030 Welwyn 4031 Welwyn 4033 Welwyn 4034 Welwyn 4033 Welwyn 4034 Welwyn 4035 Welwyn 4037 Welwyn 4038 Welwyn 4039 Welwyn 4039 Welwyn 4030 Welwyn 4031 Welwyn 4032 Welwyn 4040 Welwyn 4041 Welwyn 4042 Welwyn 4043 Welwyn 4044 Welwyn	yn Garden City yn Garden City	The Reeds The Reeds Peartree Lane Broadwater Crescent Coraismead Holwell Road Broadwater Crescent Holwell Road Bedwell Close Broadwater Crescent Broadwater Crescent Broadwater Crescent Broadwater Crescent Broadwater Road The Reeds The Reeds The Reeds The Reeds	Dropped Kerb Dropped Kerb Unclassified	0 0 0 0 0 0 0 0 0 0 0 0 0 0		5.166975 6.968246 3.935557 14.741568 8.386107 75.644184 28.498789 10.989074 28.408341 4.642512 21.760346 17.328294 16.088443 16.088443 16.529718 5.270472 7.88862 6.24561 7.659326
4027 Welwyn 4028 Welwyn 4029 Welwyn 4030 Welwyn 4031 Welwyn 4031 Welwyn 4031 Welwyn 4033 Welwyn 4034 Welwyn 4035 Welwyn 4036 Welwyn 4037 Welwyn 4038 Welwyn 4039 Welwyn 4030 Welwyn 4031 Welwyn 4032 Welwyn 4041 Welwyn 4042 Welwyn 4043 Welwyn 4044 Welwyn 4045 Welwyn 4046 Welwyn	yn Garden City yn Garden City	The Reeds The Reeds Peartree Lane Broadwater Crescent Coralsmead Holwell Road Broadwater Crescent Holwell Road Bedwell Close Broadwater Road Edgars Court Broadwater Crescent Broadwater Crescent Broadwater Crescent Broadwater Crescent Broadwater Crescent The Reeds The Reeds The Reeds The Reeds The Reeds The Reeds	Dropped Kerb Dropped Kerb Unclassified	0 0 0 0 0 0 0 0 0 0 0 0 0 5 0 0 0 0 0 0 0 0 0 0 0 0 0		5.166975 6.968246 3.935557 14.741568 8.386107 75.644184 28.498789 10.989074 28.408341 4.642512 31.332245 21.760346 17.328294 16.088443 5.270472 7.88862 6.259718 5.270472 7.88862 6.24561 7.659326 6.034385
4027 Welwyn 4028 Welwyn 4029 Welwyn 4030 Welwyn 4031 Welwyn 4031 Welwyn 4033 Welwyn 4033 Welwyn 4033 Welwyn 4034 Welwyn 4035 Welwyn 4036 Welwyn 4037 Welwyn 4038 Welwyn 4040 Welwyn 4041 Welwyn 4042 Welwyn 4043 Welwyn 4044 Welwyn 4045 Welwyn 4044 Welwyn 4045 Welwyn 4046 Welwyn 4047 Welwyn	yn Garden City yn Garden City	The Reeds The Reeds Peartree Lane Broadwater Crescent Coraismead Holwell Road Broadwater Crescent Holwell Road Bedwell Close Broadwater Road Edgars Court Broadwater Crescent The Reeds The Reeds The Reeds The Reeds The Reeds	Dropped Kerb Dropped Kerb Unclassified Unclassified Unclassified Unclassified Unclassified Dropped Kerb Unclassified	0 0 0 0 0 0 0 0 0 0 0 0 0 0		5.166975 6.968246 3.93557 14.741568 8.366107 75.644184 28.498789 10.989074 28.408341 4.642512 31.332245 21.760346 17.328294 16.088443 65.529718 5.270472 7.88862 6.24561 7.659326 6.034385 4.660395
4027 Welwyn 4028 Welwyn 4029 Welwyn 4020 Welwyn 4031 Welwyn 4032 Welwyn 4031 Welwyn 4032 Welwyn 4033 Welwyn 4034 Welwyn 4035 Welwyn 4037 Welwyn 4038 Welwyn 4039 Welwyn 4038 Welwyn 4039 Welwyn 4031 Welwyn 4032 Welwyn 4040 Welwyn 4041 Welwyn 4042 Welwyn 4043 Welwyn 4044 Welwyn 4045 Welwyn 4046 Welwyn	yn Garden City yn Garden City	The Reeds The Reeds Peartree Lane Broadwater Crescent Coralsmead Holwell Road Broadwater Crescent Holwell Road Broadwater Crescent Broadwater Crescent Broadwater Crescent Broadwater Crescent Broadwater Road The Reeds	Dropped Kerb Dropped Kerb Unclassified	0 0 0 0 0 0 0 0 0 0 0 0 0 0		5.166975 6.968246 3.935557 14.741568 8.386107 75.644184 28.498789 10.989074 28.408341 4.642512 31.332245 21.760346 17.328294 4.6088443 65.529718 5.270472 7.88862 6.24561 7.659326 6.034385 17.142722
4027 Welwyn 4028 Welwyn 4029 Welwyn 4020 Welwyn 4031 Welwyn 4032 Welwyn 4031 Welwyn 4032 Welwyn 4033 Welwyn 4034 Welwyn 4035 Welwyn 4037 Welwyn 4038 Welwyn 4039 Welwyn 4038 Welwyn 4039 Welwyn 4031 Welwyn 4032 Welwyn 4040 Welwyn 4041 Welwyn 4042 Welwyn 4043 Welwyn 4044 Welwyn 4045 Welwyn 4046 Welwyn	yn Garden City yn Garden City	The Reeds The Reeds Peartree Lane Broadwater Crescent Coraismead Holwell Road Broadwater Crescent Holwell Road Bedwell Close Broadwater Road Edgars Court Broadwater Crescent The Reeds The Reeds The Reeds The Reeds The Reeds	Dropped Kerb Dropped Kerb Unclassified	0 0 0 0 0 0 0 0 0 0 0 0 0 0		5.166975 6.968246 3.93557 14.741568 8.366107 75.644184 28.498789 10.989074 28.408341 4.642512 31.332245 21.760346 17.328294 16.088443 65.529718 5.270472 7.88862 6.24561 7.659326 6.034385 4.660395
4027 Welwyn 4028 Welwyn 4029 Welwyn 4020 Welwyn 4031 Welwyn 4031 Welwyn 4031 Welwyn 4032 Welwyn 4033 Welwyn 4034 Welwyn 4035 Welwyn 4037 Welwyn 4038 Welwyn 4039 Welwyn 4039 Welwyn 4040 Welwyn 4041 Welwyn 4042 Welwyn 4043 Welwyn 4044 Welwyn 4045 Welwyn 4046 Welwyn 4047 Welwyn 4048 Welwyn	yn Garden City yn Garden City	The Reeds The Reeds Peartree Lane Broadwater Crescent Coralsmead Holwell Road Broadwater Crescent Holwell Road Broadwater Crescent Broadwater Crescent Broadwater Crescent Broadwater Crescent Broadwater Road The Reeds	Dropped Kerb Dropped Kerb Unclassified	0 0 0 0 0 0 0 0 0 0 0 0 0 0		5.166975 6.968246 3.935557 14.741568 8.386107 75.644184 28.498789 10.989074 28.408341 4.642512 31.332245 21.760346 17.328294 4.6088443 65.529718 5.270472 7.88862 6.24561 7.659326 6.034385 17.142722
4027 Welwyn 4028 Welwyn 4029 Welwyn 4030 Welwyn 4031 Welwyn 4031 Welwyn 4033 Welwyn 4033 Welwyn 4033 Welwyn 4034 Welwyn 4035 Welwyn 4036 Welwyn 4037 Welwyn 4038 Welwyn 4039 Welwyn 4041 Welwyn 4042 Welwyn 4043 Welwyn 4044 Welwyn 4045 Welwyn 4046 Welwyn 4047 Welwyn 4048 Welwyn 4047 Welwyn 4048 Welwyn 4047 Welwyn 4048 Welwyn 4049 Welwyn 4041 Welwyn 4042 Welwyn 4043 Welwyn 4044 <td>yn Garden City yn Garden City</td> <td>The Reeds The Reeds Peartree Lane Broadwater Crescent Coralsmead Holwell Road Broadwater Crescent Holwell Road Bedwell Close Broadwater Road Edgars Court Broadwater Road Edgars Court Broadwater Crescent Broadwater Crescent Broadwater Crescent Broadwater Crescent Broadwater Crescent The Reeds The</td> <td>Dropped Kerb Dropped Kerb Unclassified Unclassified Unclassified Unclassified Dropped Kerb Unclassified Dropped Kerb Unclassified Unclassified</td> <td>0 0 0 0 0 0 0 0 0 0 0 0 0 0 0 0 0 0 0</td> <td></td> <td>5.166975 6.968246 3.933557 14.741568 8.386107 75.644184 28.498789 10.989074 28.408341 4.642512 31.332245 21.760346 17.328294 16.088443 65.529718 5.270472 7.88862 6.24561 7.659326 6.034385 4.680395 17.142722 3.296946 2.778776</td>	yn Garden City yn Garden City	The Reeds The Reeds Peartree Lane Broadwater Crescent Coralsmead Holwell Road Broadwater Crescent Holwell Road Bedwell Close Broadwater Road Edgars Court Broadwater Road Edgars Court Broadwater Crescent Broadwater Crescent Broadwater Crescent Broadwater Crescent Broadwater Crescent The Reeds The	Dropped Kerb Dropped Kerb Unclassified Unclassified Unclassified Unclassified Dropped Kerb Unclassified Dropped Kerb Unclassified	0 0 0 0 0 0 0 0 0 0 0 0 0 0 0 0 0 0 0		5.166975 6.968246 3.933557 14.741568 8.386107 75.644184 28.498789 10.989074 28.408341 4.642512 31.332245 21.760346 17.328294 16.088443 65.529718 5.270472 7.88862 6.24561 7.659326 6.034385 4.680395 17.142722 3.296946 2.778776
4027 Welwyn 4028 Welwyn 4029 Welwy 4030 Welwyn 4031 Welwyn 4032 Welwy 4033 Welwyn 4034 Welwyn 4035 Welwyn 4034 Welwyn 4035 Welwyn 4036 Welwyn 4037 Welwyn 4038 Welwyn 4039 Welwyn 4041 Welwyn 4042 Welwyn 4043 Welwyn 4044 Welwyn 4045 Welwyn 4046 Welwyn 4047 Welwyn 4048 Welwyn 4049 Welwyn 4041 Welwyn 4042 Welwyn 4043 Welwyn 4044 Welwyn 4045 Welwyn 4045 Welwyn 4045 Welwyn 4045	yn Garden City yn Garden City	The Reeds The Reeds Peartree Lane Broadwater Crescent Coraismead Holwell Road Broadwater Crescent Holwell Road Bedwell Close Broadwater Crescent The Reeds T	Dropped Kerb Dropped Kerb Dropped Kerb Unclassified	0 0 0 0 0 0 0 0 0 0 0 0 0 0		5.166975 6.968246 3.93557 14.741568 8.386107 75.644184 28.498789 10.989074 28.408341 4.642512 31.332245 21.760346 17.328294 16.088443 65.529718 5.270472 7.88862 6.24561 7.659326 6.034385 17.142722 3.296946 2.778776 4.205916
4027 Welwyn 4028 Welwyn 4029 Welwyn 4030 Welwyn 4031 Welwyn 4033 Welwyn 4031 Welwyn 4032 Welwyn 4033 Welwyn 4034 Welwyn 4035 Welwyn 4037 Welwyn 4038 Welwyn 4039 Welwyn 4030 Welwyn 4031 Welwyn 4032 Welwyn 4043 Welwyn 4044 Welwyn 4045 Welwyn 4046 Welwyn 4047 Welwyn 4048 Welwyn 4049 Welwyn 4050 Welwyn 4051 Welwyn 4052 Welwyn	yn Garden City yn Garden City	The Reeds The Reeds Peartree Lane Broadwater Crescent Coraismead Holwell Road Broadwater Crescent Holwell Road Broadwater Crescent Broadwater Crescent Broadwater Road Ereds The Reeds The Reeds The Reeds The Reeds The Reeds Broadwater Crescent	Dropped Kerb Dropped Kerb Unclassified	0 0 0 0 0 0 0 0 0 0 0 0 0 0		5.166975 6.968246 3.935557 14.741568 8.386107 75.644184 28.498789 10.989074 28.408341 4.642512 21.760346 17.328294 16.088443 65.529718 5.270472 7.88862 6.24561 7.659326 6.034385 4.680395 17.142722 3.296946 2.778776 4.205916 3.365767
4027 Welwyn 4028 Welwyn 4029 Welwyn 4021 Welwyn 4030 Welwyn 4031 Welwyn 4031 Welwyn 4031 Welwyn 4033 Welwyn 4034 Welwyn 4035 Welwyn 4037 Welwyn 4038 Welwyn 4039 Welwyn 4030 Welwyn 4031 Welwyn 4032 Welwyn 4041 Welwyn 4042 Welwyn 4043 Welwyn 4044 Welwyn 4045 Welwyn 4046 Welwyn 4047 Welwyn 4048 Welwyn 4049 Welwyn 4041 Welwyn 4042 Welwyn 4043 Welwyn 4044 Welwyn 4045 Welwyn 4051 <td>yn Garden City yn Garden City</td> <td>The Reeds The Reeds Peartree Lane Proadwater Crescent Coralsmead Holwell Road Broadwater Crescent Holwell Road Bedwell Close Broadwater Road Edgars Court Broadwater Crescent Broadwater Crescent Broadwater Road The Reeds The Reeds The Reeds The Reeds The Reeds Broadwater Crescent Broadwater Crescent</td> <td>Dropped Kerb Dropped Kerb Unclassified Unclassified</td> <td>0 0 0 0 0 0 0 0 0 0 0 0 0 0</td> <td></td> <td>5.166975 6.968246 3.935557 14.741568 8.386107 75.644184 28.498789 10.989074 28.408341 4.642512 31.332245 21.760346 17.328294 16.088443 5.270472 7.88862 6.24561 7.659326 6.034385 4.680395 17.142722 3.296946 2.778776 4.205916 3.365767 3.013738</td>	yn Garden City yn Garden City	The Reeds The Reeds Peartree Lane Proadwater Crescent Coralsmead Holwell Road Broadwater Crescent Holwell Road Bedwell Close Broadwater Road Edgars Court Broadwater Crescent Broadwater Crescent Broadwater Road The Reeds The Reeds The Reeds The Reeds The Reeds Broadwater Crescent	Dropped Kerb Dropped Kerb Unclassified	0 0 0 0 0 0 0 0 0 0 0 0 0 0		5.166975 6.968246 3.935557 14.741568 8.386107 75.644184 28.498789 10.989074 28.408341 4.642512 31.332245 21.760346 17.328294 16.088443 5.270472 7.88862 6.24561 7.659326 6.034385 4.680395 17.142722 3.296946 2.778776 4.205916 3.365767 3.013738
4027 Welwyn 4028 Welwy 4029 Welwy 4020 Welwy 4031 Welwy 4032 Welwy 4033 Welwy 4034 Welwy 4035 Welwy 4034 Welwy 4035 Welwy 4036 Welwy 4037 Welwy 4038 Welwy 4039 Welwy 4031 Welwy 4032 Welwy 4043 Welwy 4044 Welwy 4045 Welwy 4046 Welwy 4047 Welwy 4048 Welwy 4049 Welwy 4040 Welwy 4041 Welwy 4042 Welwy 4043 Welwy 4044 Welwy 4045 Welwy 4045 Welwy 4045 Welwy <	yn Garden City yn Garden City	The Reeds The Reeds Peartree Lane Broadwater Crescent Coraismead Holwell Road Broadwater Crescent Holwell Road Broadwater Crescent Broadwater Crescent Broadwater Road Ereds The Reeds The Reeds The Reeds The Reeds The Reeds Broadwater Crescent	Dropped Kerb Dropped Kerb Dropped Kerb Unclassified	0 0 0 0 0 0 0 0 0 0 0 0 0 0 0 0 0 0 0		5.166975 6.968246 3.935557 14.741568 8.386107 75.644184 28.498789 10.989074 28.408341 4.642512 21.760346 17.328294 16.088443 65.529718 5.270472 7.88862 6.24561 7.659326 6.034385 4.680395 17.142722 3.296946 2.778776 4.205916 3.365767
4027 Welwyn 4028 Welwy 4029 Welwy 4020 Welwy 4031 Welwy 4032 Welwy 4033 Welwy 4034 Welwy 4035 Welwy 4034 Welwy 4035 Welwy 4036 Welwy 4037 Welwy 4038 Welwy 4039 Welwy 4031 Welwy 4032 Welwy 4043 Welwy 4044 Welwy 4045 Welwy 4046 Welwy 4047 Welwy 4048 Welwy 4049 Welwy 4040 Welwy 4041 Welwy 4042 Welwy 4043 Welwy 4044 Welwy 4045 Welwy 4045 Welwy 4045 Welwy <	yn Garden City yn Garden City	The Reeds The Reeds Peartree Lane Proadwater Crescent Coralsmead Holwell Road Broadwater Crescent Holwell Road Bedwell Close Broadwater Road Edgars Court Broadwater Crescent Broadwater Crescent Broadwater Road The Reeds The Reeds The Reeds The Reeds The Reeds Broadwater Crescent	Dropped Kerb Dropped Kerb Dropped Kerb Unclassified	0 0 0 0 0 0 0 0 0 0 0 0 0 0		5.166975 6.968246 3.935557 14.741568 8.386107 75.644184 28.498789 10.989074 28.408341 4.642512 31.332245 21.760346 17.328294 16.088443 5.270472 7.88862 6.24561 7.659326 6.034385 4.680395 17.142722 3.296946 2.778776 4.205916 3.365767 3.013738
4027 Welwyn 4028 Welwyn 4029 Welwyn 4020 Welwyn 4021 Welwyn 4031 Welwyn 4031 Welwyn 4032 Welwyn 4033 Welwyn 4034 Welwyn 4035 Welwyn 4038 Welwyn 4039 Welwyn 4031 Welwyn 4032 Welwyn 4033 Welwyn 4033 Welwyn 4034 Welwyn 4040 Welwyn 4041 Welwyn 4042 Welwyn 4043 Welwyn 4044 Welwyn 4045 Welwyn 4046 Welwyn 4050 Welwyn 4051 Welwyn 4052 Welwyn 4053 Welwyn 4054 Welwyn 4055 Welwyn 4054 <td>yn Garden City yn Garden City</td> <td>The Reeds The Reeds Peartree Lane Proadwater Crescent Graismead Holwell Road Broadwater Crescent Holwell Road Broadwater Crescent Broadwater Crescent Gradwater Crescent Broadwater Crescent Broadwater Road The Reeds T</td> <td>Dropped Kerb Dropped Kerb Dropped Kerb Unclassified Uncla</td> <td>0 0 0 0 0 0 0 0 0 0 0 0 0 0 0 0 0 0 0</td> <td></td> <td>5.166975 6.968246 3.93557 14.741568 8.386107 75.644184 28.498789 10.989074 28.408341 4.642512 31.332245 21.760346 17.328294 16.088443 65.529718 5.270472 7.88862 6.24561 7.659326 6.034385 17.142722 3.296946 2.778776 4.205916 3.365767 3.013738 10.946948 31.433013</td>	yn Garden City yn Garden City	The Reeds The Reeds Peartree Lane Proadwater Crescent Graismead Holwell Road Broadwater Crescent Holwell Road Broadwater Crescent Broadwater Crescent Gradwater Crescent Broadwater Crescent Broadwater Road The Reeds T	Dropped Kerb Dropped Kerb Dropped Kerb Unclassified Uncla	0 0 0 0 0 0 0 0 0 0 0 0 0 0 0 0 0 0 0		5.166975 6.968246 3.93557 14.741568 8.386107 75.644184 28.498789 10.989074 28.408341 4.642512 31.332245 21.760346 17.328294 16.088443 65.529718 5.270472 7.88862 6.24561 7.659326 6.034385 17.142722 3.296946 2.778776 4.205916 3.365767 3.013738 10.946948 31.433013
4027 Welwyn 4028 Welwyn 4029 Welwyn 4020 Welwyn 4021 Welwyn 4031 Welwyn 4031 Welwyn 4031 Welwyn 4032 Welwyn 4033 Welwyn 4034 Welwyn 4035 Welwyn 4038 Welwyn 4039 Welwyn 4030 Welwyn 4031 Welwyn 4032 Welwyn 4041 Welwyn 4042 Welwyn 4043 Welwyn 4044 Welwyn 4045 Welwyn 4046 Welwyn 4051 Welwyn 4052 Welwyn 4053 Welwyn 4054 Welwyn 4055 Welwyn 4054 Welwyn 4055 Welwyn	yn Garden City yn Garden City	The Reeds The Reeds Peartree Lane Broadwater Crescent Coraismead Holwell Road Broadwater Crescent Holwell Road Broadwater Crescent Broadwater Crescent Broadwater Crescent Broadwater Road The Reeds The Reeds The Reeds The Reeds The Reeds Broadwater Crescent Broadwate	Dropped Kerb Dropped Kerb Unclassified Uncla	0 0 0 0 0 0 0 0 0 0 0 0 0 0		5.166975 6.968246 3.93557 14.741568 8.386107 75.644184 28.498789 10.989074 28.408341 4.642512 21.760346 17.328294 16.088443 21.760346 17.328294 16.088443 5.529718 5.270472 7.88862 6.24561 7.659326 6.034385 4.680395 4.680395 4.2659326 6.3365567 3.013738 10.946948 3.1433013 22.20929
4027 Welwyn 4028 Welwyn 4029 Welwyn 4021 Welwyn 4030 Welwyn 4031 Welwyn 4031 Welwyn 4033 Welwyn 4034 Welwyn 4035 Welwyn 4034 Welwyn 4035 Welwyn 4036 Welwyn 4037 Welwyn 4038 Welwyn 4039 Welwyn 4041 Welwyn 4042 Welwyn 4043 Welwyn 4044 Welwyn 4045 Welwyn 4046 Welwyn 4047 Welwyn 4048 Welwyn 4049 Welwyn 4041 Welwyn 4042 Welwyn 4043 Welwyn 4044 Welwyn 4045 Welwyn 4051 Welwyn 4052 <td>yn Garden City yn Garden City</td> <td>The Reeds The Reeds Peartree Lane Broadwater Crescent Coraismead Holwell Road Broadwater Crescent Holwell Road Bedwell Close Broadwater Road Edgars Court Broadwater Road Edgars Court Broadwater Crescent Broadwater Crescent Broadwater Crescent Che Reeds The Reeds The</td> <td>Dropped Kerb Dropped Kerb Dropped Kerb Unclassified Unclassified</td> <td>0 0 0 0 0 0 0 0 0 0 0 0 0 0</td> <td></td> <td>5.166975 6.968246 3.935557 14.741568 8.386107 75.644184 28.498789 10.989074 28.408341 4.642512 31.332245 21.760346 17.328294 16.088443 65.529718 5.270472 7.88862 6.24561 7.659326 6.034385 4.680395 17.142722 3.296946 3.365767 3.013738 10.946948 31.433013 22.20929 5.727128</td>	yn Garden City yn Garden City	The Reeds The Reeds Peartree Lane Broadwater Crescent Coraismead Holwell Road Broadwater Crescent Holwell Road Bedwell Close Broadwater Road Edgars Court Broadwater Road Edgars Court Broadwater Crescent Broadwater Crescent Broadwater Crescent Che Reeds The	Dropped Kerb Dropped Kerb Dropped Kerb Unclassified	0 0 0 0 0 0 0 0 0 0 0 0 0 0		5.166975 6.968246 3.935557 14.741568 8.386107 75.644184 28.498789 10.989074 28.408341 4.642512 31.332245 21.760346 17.328294 16.088443 65.529718 5.270472 7.88862 6.24561 7.659326 6.034385 4.680395 17.142722 3.296946 3.365767 3.013738 10.946948 31.433013 22.20929 5.727128
4027 Welwyn 4028 Welwyn 4029 Welwyn 4020 Welwyn 4020 Welwyn 4031 Welwyn 4031 Welwyn 4032 Welwyn 4033 Welwyn 4034 Welwyn 4035 Welwyn 4038 Welwyn 4039 Welwyn 4030 Welwyn 4031 Welwyn 4032 Welwyn 4033 Welwyn 4040 Welwyn 4041 Welwyn 4042 Welwyn 4043 Welwyn 4044 Welwyn 4045 Welwyn 4046 Welwyn 4047 Welwyn 4048 Welwyn 4051 Welwyn 4052 Welwyn 4053 Welwyn 4054 Welwyn 4055 Welwyn 4056 <td>yn Garden City yn Garden City</td> <td>The Reeds The Reeds Peartree Lane Proadwater Crescent Proadwater Crescent Holwell Road Broadwater Crescent Holwell Road Bedwell Close Broadwater Crescent Broadwater B</td> <td>Dropped Kerb Dropped Kerb Dropped Kerb Unclassified Unclassified</td> <td>0 0 0 0 0 0 0 0 0 0 0 0 0 0</td> <td></td> <td>5.166975 6.968246 3.93557 14.741568 8.386107 75.644184 28.498789 10.989074 28.408341 4.642512 31.332245 21.760346 17.328294 16.088443 65.529718 5.270472 7.88862 6.24561 7.659326 6.034385 17.142722 3.296946 2.778776 4.205916 3.365767 3.013738 31.034598 31.433013 22.20929 5.727128</td>	yn Garden City yn Garden City	The Reeds The Reeds Peartree Lane Proadwater Crescent Proadwater Crescent Holwell Road Broadwater Crescent Holwell Road Bedwell Close Broadwater Crescent Broadwater B	Dropped Kerb Dropped Kerb Dropped Kerb Unclassified	0 0 0 0 0 0 0 0 0 0 0 0 0 0		5.166975 6.968246 3.93557 14.741568 8.386107 75.644184 28.498789 10.989074 28.408341 4.642512 31.332245 21.760346 17.328294 16.088443 65.529718 5.270472 7.88862 6.24561 7.659326 6.034385 17.142722 3.296946 2.778776 4.205916 3.365767 3.013738 31.034598 31.433013 22.20929 5.727128
4027 Welwyn 4028 Welwyn 4029 Welwyn 4020 Welwyn 4030 Welwyn 4031 Welwyn 4031 Welwyn 4031 Welwyn 4031 Welwyn 4032 Welwyn 4033 Welwyn 4034 Welwyn 4035 Welwyn 4036 Welwyn 4037 Welwyn 4040 Welwyn 4041 Welwyn 4042 Welwyn 4043 Welwyn 4044 Welwyn 4045 Welwyn 4046 Welwyn 4051 Welwyn 4052 Welwyn 4053 Welwyn 4054 Welwyn 4055 Welwyn 4054 Welwyn 4055 Welwyn 4055 Welwyn 4055 Welwyn 4056 <td>yn Garden City yn Garden City</td> <td>The Reeds The Reeds Peartree Lane Broadwater Crescent Coraismead Holwell Road Broadwater Crescent Holwell Road Bedwell Close Broadwater Road Edgars Court Broadwater Road Edgars Court Broadwater Crescent Broadwater Crescent Broadwater Crescent Che Reeds The Reeds The</td> <td>Dropped Kerb Dropped Kerb Dropped Kerb Unclassified Uncla</td> <td>0 0 0 0 0 0 0 0 0 0 0 0 0 0</td> <td></td> <td>5.166975 6.968246 3.935557 14.741568 8.386107 75.644184 28.498789 10.989074 28.408341 4.642512 21.760346 17.328294 16.088443 65.529718 5.270472 7.88862 6.24561 7.659326 6.034385 17.142722 3.296946 2.778776 4.205916 3.365767 3.013738 10.946948 31.433013 22.20929 5.727128</td>	yn Garden City yn Garden City	The Reeds The Reeds Peartree Lane Broadwater Crescent Coraismead Holwell Road Broadwater Crescent Holwell Road Bedwell Close Broadwater Road Edgars Court Broadwater Road Edgars Court Broadwater Crescent Broadwater Crescent Broadwater Crescent Che Reeds The	Dropped Kerb Dropped Kerb Dropped Kerb Unclassified Uncla	0 0 0 0 0 0 0 0 0 0 0 0 0 0		5.166975 6.968246 3.935557 14.741568 8.386107 75.644184 28.498789 10.989074 28.408341 4.642512 21.760346 17.328294 16.088443 65.529718 5.270472 7.88862 6.24561 7.659326 6.034385 17.142722 3.296946 2.778776 4.205916 3.365767 3.013738 10.946948 31.433013 22.20929 5.727128
4027 Welwyn 4028 Welwyn 4029 Welwyn 4020 Welwyn 4030 Welwyn 4031 Welwyn 4031 Welwyn 4031 Welwyn 4031 Welwyn 4032 Welwyn 4033 Welwyn 4034 Welwyn 4035 Welwyn 4036 Welwyn 4037 Welwyn 4040 Welwyn 4041 Welwyn 4042 Welwyn 4043 Welwyn 4044 Welwyn 4045 Welwyn 4046 Welwyn 4051 Welwyn 4052 Welwyn 4053 Welwyn 4054 Welwyn 4055 Welwyn 4054 Welwyn 4055 Welwyn 4055 Welwyn 4055 Welwyn 4056 <td>yn Garden City yn Garden City</td> <td>The Reeds The Reeds Peartree Lane Proadwater Crescent Froadwater Crescent Holwell Road Broadwater Crescent Holwell Road Bedwell Close Broadwater Crescent Broadwater B</td> <td>Dropped Kerb Dropped Kerb Dropped Kerb Unclassified Uncla</td> <td>0 0 0 0 0 0 0 0 0 0 0 0 0 0</td> <td></td> <td>5.166975 6.968246 3.93557 14.741568 8.386107 75.644184 28.498789 10.989074 28.408341 4.642512 31.332245 21.760346 17.328294 16.088443 65.529718 5.270472 7.88862 6.24561 7.659326 6.034385 17.142722 3.296946 2.778776 4.205916 3.365767 3.013738 31.034598 31.433013 22.20929 5.727128</td>	yn Garden City yn Garden City	The Reeds The Reeds Peartree Lane Proadwater Crescent Froadwater Crescent Holwell Road Broadwater Crescent Holwell Road Bedwell Close Broadwater Crescent Broadwater B	Dropped Kerb Dropped Kerb Dropped Kerb Unclassified Uncla	0 0 0 0 0 0 0 0 0 0 0 0 0 0		5.166975 6.968246 3.93557 14.741568 8.386107 75.644184 28.498789 10.989074 28.408341 4.642512 31.332245 21.760346 17.328294 16.088443 65.529718 5.270472 7.88862 6.24561 7.659326 6.034385 17.142722 3.296946 2.778776 4.205916 3.365767 3.013738 31.034598 31.433013 22.20929 5.727128
4027 Welwyn 4028 Welwyn 4029 Welwyn 4021 Welwyn 4030 Welwyn 4031 Welwyn 4031 Welwyn 4031 Welwyn 4033 Welwyn 4034 Welwyn 4035 Welwyn 4037 Welwyn 4038 Welwyn 4039 Welwyn 4040 Welwyn 4041 Welwyn 4042 Welwyn 4043 Welwyn 4044 Welwyn 4045 Welwyn 4046 Welwyn 4047 Welwyn 4048 Welwyn 4049 Welwyn 4051 Welwyn 4052 Welwyn 4053 Welwyn 4054 Welwyn 4055 Welwyn 4056 Welwyn 4057 Welwyn 4058 <td>yn Garden City yn Garden City</td> <td>The Reeds The Reeds Peartree Lane Broadwater Crescent Groalsmead Holwell Road Broadwater Crescent Holwell Road Bedwell Close Broadwater Crescent Broadwater Road Edgars Court Broadwater Crescent Broadwater Crescent Broadwater Crescent Che Reeds The Reeds Th</td> <td>Dropped Kerb Dropped Kerb Dropped Kerb Unclassified Unclassified Unclassified Unclassified Dropped Kerb Unclassified Unclassified</td> <td>0 0 0 0 0 0 0 0 0 0 0 0 0 0</td> <td></td> <td>5.166975 6.968246 3.935557 14.741568 8.386107 75.644184 28.498789 10.989074 28.408341 4.642512 31.332245 21.760346 17.328294 16.088443 65.529718 5.270472 7.88862 6.24561 7.659326 6.034385 4.680395 17.142722 3.295946 2.778776 4.205916 3.365767 3.013738 10.946948 31.433013 22.20929 5.727128 16.776941 5.59699 3.178751</td>	yn Garden City yn Garden City	The Reeds The Reeds Peartree Lane Broadwater Crescent Groalsmead Holwell Road Broadwater Crescent Holwell Road Bedwell Close Broadwater Crescent Broadwater Road Edgars Court Broadwater Crescent Broadwater Crescent Broadwater Crescent Che Reeds The Reeds Th	Dropped Kerb Dropped Kerb Dropped Kerb Unclassified Unclassified Unclassified Unclassified Dropped Kerb Unclassified	0 0 0 0 0 0 0 0 0 0 0 0 0 0		5.166975 6.968246 3.935557 14.741568 8.386107 75.644184 28.498789 10.989074 28.408341 4.642512 31.332245 21.760346 17.328294 16.088443 65.529718 5.270472 7.88862 6.24561 7.659326 6.034385 4.680395 17.142722 3.295946 2.778776 4.205916 3.365767 3.013738 10.946948 31.433013 22.20929 5.727128 16.776941 5.59699 3.178751
4027 Welwyn 4028 Welwyn 4029 Welwyn 4020 Welwyn 4031 Welwyn 4032 Welwyn 4033 Welwyn 4034 Welwyn 4035 Welwyn 4034 Welwyn 4035 Welwyn 4036 Welwyn 4037 Welwyn 4038 Welwyn 4039 Welwyn 4041 Welwyn 4042 Welwyn 4043 Welwyn 4044 Welwyn 4045 Welwyn 4046 Welwyn 4047 Welwyn 4048 Welwyn 4049 Welwyn 4050 Welwyn 4051 Welwyn 4052 Welwyn 4053 Welwyn 4054 Welwyn 4055 Welwyn 4055 Welwyn 4056 <td>yn Garden City yn Garden City</td> <td>The Reeds The Reeds Peartree Lane Proadwater Crescent Proadwater Crescent Holwell Road Bedwell Close Broadwater Crescent By The Mount Coralsmead By The Mount B</td> <td>Dropped Kerb Dropped Kerb Dropped Kerb Unclassified Uncla</td> <td>0 0 0 0 0 0 0 0 0 0 0 0 0 0</td> <td></td> <td>5.166975 6.968246 3.935557 14.741568 8.386107 75.644184 28.498789 10.989074 28.408341 4.642512 31.332245 21.760346 17.328294 16.088443 65.529718 5.270472 7.88862 6.24561 7.659326 6.034385 4.680395 17.142722 3.296946 2.778776 4.205916 3.365767 3.013738 10.946948 31.433013 22.20929 5.727128 16.776941 5.69699 3.178751 6.690921</td>	yn Garden City yn Garden City	The Reeds The Reeds Peartree Lane Proadwater Crescent Proadwater Crescent Holwell Road Bedwell Close Broadwater Crescent By The Mount Coralsmead By The Mount B	Dropped Kerb Dropped Kerb Dropped Kerb Unclassified Uncla	0 0 0 0 0 0 0 0 0 0 0 0 0 0		5.166975 6.968246 3.935557 14.741568 8.386107 75.644184 28.498789 10.989074 28.408341 4.642512 31.332245 21.760346 17.328294 16.088443 65.529718 5.270472 7.88862 6.24561 7.659326 6.034385 4.680395 17.142722 3.296946 2.778776 4.205916 3.365767 3.013738 10.946948 31.433013 22.20929 5.727128 16.776941 5.69699 3.178751 6.690921
4027 Welwyn 4028 Welwyn 4029 Welwyn 4020 Welwyn 4021 Welwyn 4023 Welwyn 4031 Welwyn 4032 Welwyn 4033 Welwyn 4034 Welwyn 4035 Welwyn 4037 Welwyn 4038 Welwyn 4039 Welwyn 4031 Welwyn 4032 Welwyn 4033 Welwyn 4033 Welwyn 4031 Welwyn 4032 Welwyn 4041 Welwyn 4042 Welwyn 4043 Welwyn 4044 Welwyn 4045 Welwyn 4046 Welwyn 4051 Welwyn 4052 Welwyn 4053 Welwyn 4054 Welwyn 4055 Welwyn 4056 <td>yn Garden City yn Garden City</td> <td>The Reeds The Reeds Peartree Lane Proadwater Crescent Graismead Holwell Road Broadwater Crescent Holwell Road Broadwater Crescent Broadwater Crescent Crescent Broadwater Crescent Broadwater Crescent Broadwater Road The Reeds T</td> <td>Dropped Kerb Dropped Kerb Dropped Kerb Unclassified Uncla</td> <td>0 0 0 0 0 0 0 0 0 0 0 0 0 0</td> <td></td> <td>5.166975 6.968246 3.93557 14.741568 8.386107 75.644184 28.498789 10.989074 28.408341 4.642512 31.332245 21.760346 17.328294 16.088443 65.529718 5.270472 7.88862 6.24561 7.659326 6.034385 17.142722 3.296946 2.778776 4.205916 3.365767 3.013738 10.946948 31.433013 22.20929 3.178751 10.946948 31.433013 22.20929 3.178751 10.946948 31.433013 22.20929 3.178751 10.946948 31.433013 22.20929 3.178751 3.669921 3.669921 3.669921 3.669921</td>	yn Garden City yn Garden City	The Reeds The Reeds Peartree Lane Proadwater Crescent Graismead Holwell Road Broadwater Crescent Holwell Road Broadwater Crescent Broadwater Crescent Crescent Broadwater Crescent Broadwater Crescent Broadwater Road The Reeds T	Dropped Kerb Dropped Kerb Dropped Kerb Unclassified Uncla	0 0 0 0 0 0 0 0 0 0 0 0 0 0		5.166975 6.968246 3.93557 14.741568 8.386107 75.644184 28.498789 10.989074 28.408341 4.642512 31.332245 21.760346 17.328294 16.088443 65.529718 5.270472 7.88862 6.24561 7.659326 6.034385 17.142722 3.296946 2.778776 4.205916 3.365767 3.013738 10.946948 31.433013 22.20929 3.178751 10.946948 31.433013 22.20929 3.178751 10.946948 31.433013 22.20929 3.178751 10.946948 31.433013 22.20929 3.178751 3.669921 3.669921 3.669921 3.669921
4027 Welwyn 4028 Welwyn 4029 Welwyn 4021 Welwyn 4023 Welwyn 4031 Welwyn 4031 Welwyn 4032 Welwyn 4033 Welwyn 4034 Welwyn 4035 Welwyn 4036 Welwyn 4037 Welwyn 4038 Welwyn 4039 Welwyn 4040 Welwyn 4041 Welwyn 4042 Welwyn 4043 Welwyn 4044 Welwyn 4045 Welwyn 4046 Welwyn 4051 Welwyn 4052 Welwyn 4053 Welwyn 4054 Welwyn 4055 Welwyn 4056 Welwyn 4057 Welwyn 4058 Welwyn 4059 Welwyn 4050 <td>yn Garden City yn Garden City</td> <td>The Reeds The Reeds Peartree Lane Proadwater Crescent Coralsmead Holwell Road Broadwater Crescent Holwell Road Broadwater Crescent Broadwater Crescent Broadwater Crescent Broadwater Road The Reeds Broadwater Crescent Broadwater Broadwater Crescen</td> <td>Dropped Kerb Dropped Kerb Unclassified Uncla</td> <td>0 0 0 0 0 0 0 0 0 0 0 0 0 0</td> <td></td> <td>5.166975 6.968246 3.935557 14.741568 8.386107 75.644184 28.498789 10.989074 28.408341 4.642512 31.332245 21.760346 17.328294 16.088443 65.529718 5.270472 7.88862 6.24561 7.659326 6.034385 4.680395 17.142722 3.296946 2.778776 4.205916 3.365767 3.013738 10.946948 31.43013 32.20929 5.727128 16.776941 15.569699 3.178751 6.639626</td>	yn Garden City yn Garden City	The Reeds The Reeds Peartree Lane Proadwater Crescent Coralsmead Holwell Road Broadwater Crescent Holwell Road Broadwater Crescent Broadwater Crescent Broadwater Crescent Broadwater Road The Reeds Broadwater Crescent Broadwater Broadwater Crescen	Dropped Kerb Dropped Kerb Unclassified Uncla	0 0 0 0 0 0 0 0 0 0 0 0 0 0		5.166975 6.968246 3.935557 14.741568 8.386107 75.644184 28.498789 10.989074 28.408341 4.642512 31.332245 21.760346 17.328294 16.088443 65.529718 5.270472 7.88862 6.24561 7.659326 6.034385 4.680395 17.142722 3.296946 2.778776 4.205916 3.365767 3.013738 10.946948 31.43013 32.20929 5.727128 16.776941 15.569699 3.178751 6.639626
4027 Welwyn 4028 Welwyn 4029 Welwyn 4021 Welwyn 4023 Welwyn 4031 Welwyn 4031 Welwyn 4032 Welwyn 4033 Welwyn 4034 Welwyn 4035 Welwyn 4036 Welwyn 4037 Welwyn 4038 Welwyn 4039 Welwyn 4040 Welwyn 4041 Welwyn 4042 Welwyn 4043 Welwyn 4044 Welwyn 4045 Welwyn 4046 Welwyn 4051 Welwyn 4052 Welwyn 4053 Welwyn 4054 Welwyn 4055 Welwyn 4056 Welwyn 4057 Welwyn 4058 Welwyn 4059 Welwyn 4050 <td>yn Garden City yn Garden City</td> <td>The Reeds The Reeds Peartree Lane Proadwater Crescent Graismead Holwell Road Broadwater Crescent Holwell Road Broadwater Crescent Broadwater Crescent Crescent Broadwater Crescent Broadwater Crescent Broadwater Road The Reeds T</td> <td>Dropped Kerb Dropped Kerb Unclassified Uncla</td> <td>0 0 0 0 0 0 0 0 0 0 0 0 0 0</td> <td></td> <td>5.166975 6.968246 3.935557 14.741568 8.386107 75.644184 28.498789 10.989074 28.408341 4.642512 31.332245 21.760346 17.328294 16.088443 65.529718 5.270472 7.88862 6.24561 7.659326 6.034385 4.680395 17.142722 3.296946 2.778776 4.205916 3.365767 3.013738 10.946948 31.43013 32.20929 5.727128 16.776941 15.569699 3.178751 6.639626</td>	yn Garden City yn Garden City	The Reeds The Reeds Peartree Lane Proadwater Crescent Graismead Holwell Road Broadwater Crescent Holwell Road Broadwater Crescent Broadwater Crescent Crescent Broadwater Crescent Broadwater Crescent Broadwater Road The Reeds T	Dropped Kerb Dropped Kerb Unclassified Uncla	0 0 0 0 0 0 0 0 0 0 0 0 0 0		5.166975 6.968246 3.935557 14.741568 8.386107 75.644184 28.498789 10.989074 28.408341 4.642512 31.332245 21.760346 17.328294 16.088443 65.529718 5.270472 7.88862 6.24561 7.659326 6.034385 4.680395 17.142722 3.296946 2.778776 4.205916 3.365767 3.013738 10.946948 31.43013 32.20929 5.727128 16.776941 15.569699 3.178751 6.639626
4027 Welwyn 4028 Welwy 4028 Welwy 4029 Welwy 4030 Welwy 4031 Welwy 4032 Welwy 4033 Welwy 4034 Welwy 4035 Welwy 4036 Welwy 4037 Welwy 4038 Welwy 4039 Welwy 4031 Welwy 4032 Welwy 4033 Welwy 4043 Welwy 4044 Welwy 4045 Welwy 4046 Welwy 4051 Welwy 4052 Welwy 4053 Welwy 4054 Welwy 4055 Welwy 4054 Welwy 4055 Welwy 4056 Welwy 4057 Welwy 4058 Welwy 4059 Welwy <	yn Garden City yn Garden City	The Reeds The Reeds Peartree Lane Proadwater Crescent Coraismead Holwell Road Broadwater Crescent Holwell Road Bedwell Close Broadwater Crescent By The Mount By	Dropped Kerb Dropped Kerb Dropped Kerb Unclassified	0 0 0 0 0 0 0 0 0 0 0 0 0 0		5.166975 6.968246 3.935557 14.741568 8.386107 75.644184 28.498789 10.989074 28.408341 4.642512 31.332245 21.760346 17.328294 16.088443 65.529718 5.270472 7.88862 6.24561 7.659326 6.034385 4.680395 17.142722 3.296946 3.365767 3.013738 10.946948 31.433013 22.20929 5.727128 16.776941 5.69699 3.178751 6.69921 4.496283 6.609536 6.06256
4027 Welwyn 4027 Welwyn 4028 Welwyn 4029 Welwyn 4020 Welwyn 4031 Welwyn 4031 Welwyn 4032 Welwyn 4033 Welwyn 4034 Welwyn 4035 Welwyn 4038 Welwyn 4039 Welwyn 4038 Welwyn 4039 Welwyn 4031 Welwyn 4032 Welwyn 4033 Welwyn 4040 Welwyn 4041 Welwyn 4042 Welwyn 4043 Welwyn 4044 Welwyn 4045 Welwyn 4046 Welwyn 4047 Welwyn 4048 Welwyn 4050 Welwyn 4051 Welwyn 4052 Welwyn 4053 Welwyn 4054 <td>yn Garden City yn Garden City</td> <td>The Reeds The Reeds Peartree Lane Proadwater Crescent Froadwater Crescent Holwell Road Broadwater Crescent Holwell Road Broadwater Crescent By The Mount By The Mount</td> <td>Dropped Kerb Dropped Kerb Dropped Kerb Unclassified Uncla</td> <td>0 0 0 0 0 0 0 0 0 0 0 0 0 0</td> <td></td> <td>5.166975 6.968246 3.93557 14.741568 8.386107 75.64184 28.498789 10.989074 28.408341 4.642512 31.332245 21.760346 17.328294 16.088443 65.529718 5.270472 6.24561 7.659326 6.034385 17.142722 3.296946 2.778776 4.205916 3.365767 3.013738 10.946948 31.433013 22.20929 5.727128 16.776941 5.69699 3.178751 16.60921 4.496289 4.693636 6.06256 7.340049</td>	yn Garden City yn Garden City	The Reeds The Reeds Peartree Lane Proadwater Crescent Froadwater Crescent Holwell Road Broadwater Crescent Holwell Road Broadwater Crescent By The Mount	Dropped Kerb Dropped Kerb Dropped Kerb Unclassified Uncla	0 0 0 0 0 0 0 0 0 0 0 0 0 0		5.166975 6.968246 3.93557 14.741568 8.386107 75.64184 28.498789 10.989074 28.408341 4.642512 31.332245 21.760346 17.328294 16.088443 65.529718 5.270472 6.24561 7.659326 6.034385 17.142722 3.296946 2.778776 4.205916 3.365767 3.013738 10.946948 31.433013 22.20929 5.727128 16.776941 5.69699 3.178751 16.60921 4.496289 4.693636 6.06256 7.340049
4027 Welwyn 4028 Welwyn 4029 Welwyn 4020 Welwyn 4030 Welwyn 4031 Welwyn 4031 Welwyn 4031 Welwyn 4033 Welwyn 4034 Welwyn 4035 Welwyn 4037 Welwyn 4038 Welwyn 4039 Welwyn 4040 Welwyn 4041 Welwyn 4042 Welwyn 4043 Welwyn 4044 Welwyn 4045 Welwyn 4046 Welwyn 4051 Welwyn 4052 Welwyn 4053 Welwyn 4054 Welwyn 4055 Welwyn 4054 Welwyn 4055 Welwyn 4055 Welwyn 4055 Welwyn 4056 Welwyn 4051 <td>yn Garden City yn Garden City</td> <td>The Reeds The Reeds Peartree Lane Proadwater Crescent Coraismead Holwell Road Broadwater Crescent Holwell Road Bedwell Close Broadwater Crescent By The Mount By</td> <td>Dropped Kerb Dropped Kerb Dropped Kerb Unclassified Uncla</td> <td>0 0 0 0 0 0 0 0 0 0 0 0 0 0</td> <td></td> <td>5.166975 6.968246 3.935557 14.741568 8.386107 75.644184 28.498789 10.989074 28.408341 4.642512 31.332245 21.760346 17.328294 16.088443 65.529718 5.270472 7.88862 6.24561 7.659326 6.034385 4.680395 17.142722 3.296946 2.778776 4.205916 3.365767 3.013738 10.946948 31.433013 22.20929 5.727128 16.776941 5.69699 3.178751 6.690921</td>	yn Garden City yn Garden City	The Reeds The Reeds Peartree Lane Proadwater Crescent Coraismead Holwell Road Broadwater Crescent Holwell Road Bedwell Close Broadwater Crescent By The Mount By	Dropped Kerb Dropped Kerb Dropped Kerb Unclassified Uncla	0 0 0 0 0 0 0 0 0 0 0 0 0 0		5.166975 6.968246 3.935557 14.741568 8.386107 75.644184 28.498789 10.989074 28.408341 4.642512 31.332245 21.760346 17.328294 16.088443 65.529718 5.270472 7.88862 6.24561 7.659326 6.034385 4.680395 17.142722 3.296946 2.778776 4.205916 3.365767 3.013738 10.946948 31.433013 22.20929 5.727128 16.776941 5.69699 3.178751 6.690921

4071					
4071	Welwyn Garden City	Broadwater Crescent	Unclassified	1 CALCULATED	6.192255
	Welwyn Garden City	Broadwater Crescent	Unclassified (0	3.915791
	Welwyn Garden City	Coralsmead		2 CALCULATED	14.695629
	, ,				
	Welwyn Garden City	Coralsmead		1 CALCULATED	8.161038
4074	Welwyn Garden City	Coralsmead		1 CALCULATED	7.663841
4075	Welwyn Garden City	Coralsmead	Unclassified	1 CALCULATED	6.088689
4076	Welwyn Garden City	Coralsmead	Unclassified	1 CALCULATED	7.041455
	Welwyn Garden City	Coralsmead		1 CALCULATED	5.840763
				1 CALCULATED	
	Welwyn Garden City	Coralsmead			6.60722
4079	Welwyn Garden City	Coralsmead	Unclassified	1 CALCULATED	8.851939
4080	Welwyn Garden City	Coralsmead	Unclassified	2 CALCULATED	11.833274
	Welwyn Garden City	Coralsmead	Unclassified (0 UNSUITABLE FOR PARKING	7.378327
-					
	Welwyn Garden City	Coralsmead		0 UNSUITABLE FOR PARKING	7.491962
	Welwyn Garden City	Coralsmead		D UNSUITABLE FOR PARKING	7.300033
4084	Welwyn Garden City	Coralsmead	Unclassified (0 UNSUITABLE FOR PARKING	6.629275
	Welwyn Garden City	Coralsmead	Unclassified (0 UNSUITABLE FOR PARKING	8.469951
	Welwyn Garden City	Coralsmead	i	0 UNSUITABLE FOR PARKING	22.421261
	Welwyn Garden City	Coralsmead		1 CALCULATED	5.970856
	Welwyn Garden City	Broadwater Crescent	Unclassified	1 CALCULATED	5.285419
4089	Welwyn Garden City	Broadwater Crescent	Unclassified (D	3.849224
4090	Welwyn Garden City	Broadwater Crescent	Unclassified (0	3.639181
	Welwyn Garden City	Broadwater Crescent		3 CALCULATED	16.08704
	Welwyn Garden City	Broadwater Crescent		0	3.238903
4093	Welwyn Garden City	Broadwater Crescent	Unclassified (0	4.337543
4094	Welwyn Garden City	Broadwater Crescent	Unclassified (0	3.978448
	Welwyn Garden City	Broadwater Crescent		0	3.3838
	Welwyn Garden City			8 CALCULATED	41.134404
		Broadwater Crescent			
-	Welwyn Garden City	Broadwater Crescent		1 CALCULATED	5.768569
	Welwyn Garden City	Athelstan Walk S		D UNSUITABLE FOR PARKING	20.637724
4099	Welwyn Garden City	Broadwater Crescent	Unclassified (0 UNSUITABLE FOR PARKING	8.474249
-	Welwyn Garden City	Athelstan Walk S		4 CALCULATED	22.77178
	Welwyn Garden City	Athelstan Walk S		5 CALCULATED	27.45465
	Welwyn Garden City	Athelstan Walk S		0	3.449839
4103	Welwyn Garden City	Athelstan Walk S	Unclassified (0 UNSUITABLE FOR PARKING	3.114164
4104	Welwyn Garden City	Athelstan Walk S	Unclassified (0 UNSUITABLE FOR PARKING	3.347864
-	Welwyn Garden City	Athelstan Walk S			4.202332
-	Welwyn Garden City	Athelstan Walk S		4 CALCULATED	21.169306
4107	Welwyn Garden City	Athelstan Walk S	Unclassified	2 CALCULATED	10.992615
4108	Welwyn Garden City	Athelstan Walk S	Unclassified (0 UNSUITABLE FOR PARKING	13.601514
4109	Welwyn Garden City	Athelstan Walk S	Unclassified 6	6 CALCULATED	33.696189
	Welwyn Garden City	Athelstan Walk S		1 CALCULATED	7.052205
	Welwyn Garden City	Broadwater Crescent		D UNSUITABLE FOR PARKING	8.864655
4114	Welwyn Garden City	Goblins Green	Unclassified (0	4.155263
4115	Welwyn Garden City	Broadwater Crescent	Unclassified (0 UNSUITABLE FOR PARKING	16.481183
4116	Welwyn Garden City	Broadwater Crescent	Unclassified (0 UNSUITABLE FOR PARKING	3.478414
	Welwyn Garden City	Broadwater Crescent	i	0 UNSUITABLE FOR PARKING	3.736978
	Welwyn Garden City	Broadwater Crescent		0	4.392359
	Welwyn Garden City	Broadwater Crescent	Unclassified (0 UNSUITABLE FOR PARKING	4.203572
4120	Welwyn Garden City	Broadwater Crescent	Unclassified (0 UNSUITABLE FOR PARKING	3.858793
4121	Welwyn Garden City	Broadwater Crescent	Unclassified	3 CALCULATED	19.34572
	Welwyn Garden City	Broadwater Crescent	Unclassified (n	3.80681
-	Welwyn Garden City			1 CALCULATED	
		Broadwater Crescent			5.98842
-	Welwyn Garden City	Broadwater Crescent		0	3.99433
	Welwyn Garden City	Goblins Green		0 UNSUITABLE FOR PARKING	3.89454
4126	Welwyn Garden City	Goblins Green	Unclassified (0 UNSUITABLE FOR PARKING	
	Welwyn Garden City				9.074824
			Unclassified (
	Wolwyn Cardon City	Goblins Green		0 UNSUITABLE FOR PARKING	3.449718
	Welwyn Garden City	Goblins Green Goblins Green	Unclassified (0 UNSUITABLE FOR PARKING 0 UNSUITABLE FOR PARKING	9.074824 3.449718 4.669259
	Welwyn Garden City	Goblins Green Goblins Green Goblins Green	Unclassified (Unclassified (UNSUITABLE FOR PARKING UNSUITABLE FOR PARKING UNSUITABLE FOR PARKING	3.449718 4.669259 3.945461
4130	Welwyn Garden City Welwyn Garden City	Goblins Green Goblins Green Goblins Green Goblins Green	Unclassified (Unclassified (Unclassified (0 UNSUITABLE FOR PARKING DUNSUITABLE FOR PARKING DUNSUITABLE FOR PARKING 1 CALCULATED	3.449718 4.669259 3.945461 6.259373
4130	Welwyn Garden City	Goblins Green Goblins Green Goblins Green	Unclassified (Unclassified (Un	UNSUITABLE FOR PARKING UNSUITABLE FOR PARKING UNSUITABLE FOR PARKING	3.449718 4.669259 3.945461
4130 4131	Welwyn Garden City Welwyn Garden City Welwyn Garden City	Goblins Green Goblins Green Goblins Green Goblins Green Goblins Green	Unclassified (Unclassified (Unclassified) Unclassified (0 UNSUITABLE FOR PARKING DUNSUITABLE FOR PARKING DUNSUITABLE FOR PARKING 1 CALCULATED	3.449718 4.669259 3.945461 6.259373 3.887673
4130 4131 4132	Welwyn Garden City Welwyn Garden City Welwyn Garden City Welwyn Garden City	Goblins Green Goblins Green Goblins Green Goblins Green Goblins Green Goblins Green	Unclassified (Unclassified (Unclassified 2 Unclassified (Unclassified 4	UNSUITABLE FOR PARKING UNSUITABLE FOR PARKING UNSUITABLE FOR PARKING 1 CALCULATED 0 4 CALCULATED	3.449718 4.669259 3.945461 6.259373 3.887673 21.565699
4130 4131 4132 4133	Welwyn Garden City Welwyn Garden City Welwyn Garden City Welwyn Garden City Welwyn Garden City	Goblins Green Goblins Green Goblins Green Goblins Green Goblins Green Goblins Green Goblins Green	Unclassified (Unclassified (Unclas	UNSUITABLE FOR PARKING UNSUITABLE FOR PARKING UNSUITABLE FOR PARKING CALCULATED C CALCULATED CALCULATED 1 CALCULATED 1 CALCULATED	3.449718 4.669259 3.945463 6.259373 3.887673 21.565699 7.376149
4130 4131 4132 4133 4134	Welwyn Garden City Welwyn Garden City Welwyn Garden City Welwyn Garden City Welwyn Garden City Welwyn Garden City	Goblins Green Goblins Green Goblins Green Goblins Green Goblins Green Goblins Green Goblins Green Goblins Green	Unclassified (Unclassified Unclassified Unclassified Unclassified Unclassified Unclassified Unclassified Unclassified Unclassified 2	UNSUITABLE FOR PARKING UNSUITABLE FOR PARKING UNSUITABLE FOR PARKING ICALCULATED ICALCULATED ICALCULATED ICALCULATED ICALCULATED ICALCULATED ICALCULATED	3.449718 4.669259 3.945463 6.259373 3.887673 21.565699 7.376149 12.044018
4130 4131 4132 4133 4134 4134	Welwyn Garden City Welwyn Garden City Welwyn Garden City Welwyn Garden City Welwyn Garden City Welwyn Garden City Welwyn Garden City	Goblins Green Goblins Green Goblins Green Goblins Green Goblins Green Goblins Green Goblins Green Goblins Green	Unclassified (Unclassified (Un	0 UNSUITABLE FOR PARKING 0 UNSUITABLE FOR PARKING 0 UNSUITABLE FOR PARKING 1 CALCULATED 4 CALCULATED 5 CALCULATED 2 CALCULATED 3 CALCULATED 3 CALCULATED	3.449718 4.669259 3.945462 6.259373 3.887673 21.565699 7.376149 12.044018 16.550244
4130 4131 4132 4133 4134 4135 4136	Welwyn Garden City Welwyn Garden City Welwyn Garden City Welwyn Garden City Welwyn Garden City Welwyn Garden City Welwyn Garden City	Goblins Green Goblins Green Goblins Green Goblins Green Goblins Green Goblins Green Goblins Green Goblins Green Goblins Green Goblins Green	Unclassified (Unclassified (Un	0 UNSUITABLE FOR PARKING 0 UNSUITABLE FOR PARKING 1 UNSUITABLE FOR PARKING 1 CALCULATED 4 CALCULATED 1 CALCULATED 2 CALCULATED 2 CALCULATED 3 CALCULATED 3 CALCULATED 0 UNSUITABLE FOR PARKING	3.44971: 4.66925: 3.94546: 6.25937: 3.88767: 21.56569: 7.37614: 12.04401: 16.55024: 3.3566:
4130 4131 4132 4133 4134 4135 4136	Welwyn Garden City Welwyn Garden City Welwyn Garden City Welwyn Garden City Welwyn Garden City Welwyn Garden City Welwyn Garden City	Goblins Green Goblins Green Goblins Green Goblins Green Goblins Green Goblins Green Goblins Green Goblins Green	Unclassified (Unclassified (Un	0 UNSUITABLE FOR PARKING 0 UNSUITABLE FOR PARKING 0 UNSUITABLE FOR PARKING 1 CALCULATED 4 CALCULATED 5 CALCULATED 2 CALCULATED 3 CALCULATED 3 CALCULATED	3.449711 4.669259 3.945463 6.259373 3.887673 21.565699 7.376149 12.044018 16.550244 3.35663
4130 4131 4132 4133 4134 4135 4136 4137	Welwyn Garden City Welwyn Garden City	Goblins Green Goblins Green	Unclassified () Unclassified ()	UNSUITABLE FOR PARKING UNSUITABLE FOR PARKING UNSUITABLE FOR PARKING 1 CALCULATED 1 CALCULATED 2 CALCULATED 2 CALCULATED 3 CALCULATED 2 CALCULATED 0 UNSUITABLE FOR PARKING	3.449711 4.669259 3.94546 6.25937 3.88767 21.56569 7.376149 12.044011 16.550244 3.35666 3.57684
4130 4131 4132 4133 4134 4135 4136 4137 4138	Welwyn Garden City Welwyn Garden City	Goblins Green Goblins Green Creswick Court	Unclassified 0	UNSUITABLE FOR PARKING UNSUITABLE FOR PARKING UNSUITABLE FOR PARKING ICALCULATED IUNSUITABLE FOR PARKING INSUITABLE FOR PARKING	3.449711 4.669259 3.94546 6.25937 21.565699 7.376149 12.044018 16.55024 3.35669 3.57684 7.555014
4130 4131 4132 4133 4134 4135 4136 4137 4138 4139	Welwyn Garden City Welwyn Garden City	Goblins Green Goblins Green Goblins Green Goblins Green Goblins Green Goblins Green Goblins Green Goblins Green Goblins Green Goblins Green Creswick Court	Unclassified (Unclassified (Un	UNSUITABLE FOR PARKING UNSUITABLE FOR PARKING UNSUITABLE FOR PARKING 1 CALCULATED 4 CALCULATED 2 CALCULATED 2 CALCULATED 3 CALCULATED 0 UNSUITABLE FOR PARKING 0 UNSUITABLE FOR PARKING 0 UNSUITABLE FOR PARKING 0 UNSUITABLE FOR PARKING 1 CALCULATED	3.449711 4.66925 3.94546 6.25937 21.56569 7.37614 12.044011 16.55024 3.3566 3.57684 7.325501
4130 4131 4132 4133 4134 4135 4136 4137 4138 4139 4140	Welwyn Garden City Welwyn Garden City	Goblins Green Goblins Green Goblins Green Goblins Green Goblins Green Goblins Green Goblins Green Goblins Green Goblins Green Goblins Green Creswick Court Creswick Court Creswick Court	Unclassified () Unclassified (UNSUITABLE FOR PARKING UNSUITABLE FOR PARKING 0 1 CALCULATED 1 CALCULATED 2 CALCULATED 2 CALCULATED 3 CALCULATED 0 UNSUITABLE FOR PARKING 0 UNSUITABLE FOR PARKING 0 UNSUITABLE FOR PARKING 0 UNSUITABLE FOR PARKING 1 CALCULATED 1 CALCULATED 2 CALCULATED	3.449711 4.66925 3.94546 6.25937 21.56569 7.37614 12.044011 16.55024 3.35664 3.357684 7.355014 7.32759 9.50192
4130 4131 4132 4133 4134 4135 4136 4137 4138 4139 4140 4141	Welwyn Garden City Welwyn Garden City	Goblins Green Goblins Green Goblins Green Goblins Green Goblins Green Goblins Green Goblins Green Goblins Green Goblins Green Goblins Green Creswick Court Creswick Court Creswick Court	Unclassified 0 Unclassified 1 Unclassified 1	UNSUITABLE FOR PARKING UNSUITABLE FOR PARKING UNSUITABLE FOR PARKING ICALCULATED INSUITABLE FOR PARKING INSUITABLE FOR PARKING ICALCULATED	3.449711 4.669255 3.945465 6.25937 21.565699 7.376145 16.55024 3.35665 3.576845 7.3255014 7.3550
4130 4131 4132 4133 4134 4135 4136 4137 4138 4139 4140 4141	Welwyn Garden City Welwyn Garden City	Goblins Green Goblins Green Goblins Green Goblins Green Goblins Green Goblins Green Goblins Green Goblins Green Goblins Green Goblins Green Creswick Court Creswick Court Creswick Court	Unclassified 0 Unclassified 1 Unclassified 1	UNSUITABLE FOR PARKING UNSUITABLE FOR PARKING 0 1 CALCULATED 1 CALCULATED 2 CALCULATED 2 CALCULATED 3 CALCULATED 0 UNSUITABLE FOR PARKING 0 UNSUITABLE FOR PARKING 0 UNSUITABLE FOR PARKING 0 UNSUITABLE FOR PARKING 1 CALCULATED 1 CALCULATED 2 CALCULATED	3.449711 4.66925 3.94546 6.25937 21.56569 7.37614 12.044011 16.55024 3.3566 3.57684 7.35501 7.32759 9.50192
4130 4131 4132 4133 4134 4135 4136 4137 4138 4139 4140 4141 4142	Welwyn Garden City Welwyn Garden City	Goblins Green Goblins Green Goblins Green Goblins Green Goblins Green Goblins Green Goblins Green Goblins Green Goblins Green Goblins Green Creswick Court Creswick Court Creswick Court	Unclassified (1) Unclassified (1) Unclassified (2)	UNSUITABLE FOR PARKING UNSUITABLE FOR PARKING UNSUITABLE FOR PARKING ICALCULATED INSUITABLE FOR PARKING INSUITABLE FOR PARKING ICALCULATED	3.449711 4.66925 3.94546 6.25937 3.88767 21.56569 7.37614 12.04401 16.55024 3.3566 3.57684 7.55501 7.32759 9.50192 69.75552
4130 4131 4132 4133 4134 4135 4136 4137 4138 4139 4149 4141 4142 4143	Welwyn Garden City Welwyn Garden City	Goblins Green Goblins Green Goblins Green Goblins Green Goblins Green Goblins Green Goblins Green Goblins Green Goblins Green Goblins Green Creswick Court Creswick Court Creswick Court Creswick Court Creswick Court Creswick Court Creswick Court	Unclassified (1) Unclassified (1) Unclassified (2)	UNSUITABLE FOR PARKING UNSUITABLE FOR PARKING UNSUITABLE FOR PARKING 1 CALCULATED 4 CALCULATED 2 CALCULATED 2 CALCULATED 3 CALCULATED 0 UNSUITABLE FOR PARKING 0 UNSUITABLE FOR PARKING 0 UNSUITABLE FOR PARKING 1 CALCULATED 2 UNSUITABLE FOR PARKING 1 CALCULATED 2 UNSUITABLE FOR PARKING 0 UNSUITABLE FOR PARKING 1 CALCULATED 3 CALCULATED 0 UNSUITABLE FOR PARKING 0 UNSUITABLE FOR PARKING 0 UNSUITABLE FOR PARKING	3.44971 4.66925 3.94546 6.29337 3.88767 21.56569 7.37614 12.04401 16.55024 3.3566 3.57684 7.55501 7.32759 9.50192 69.75552 69.75552 4.1894 4.1894 5.21115
4130 4131 4132 4133 4134 4135 4136 4137 4138 4139 4140 4141 4142 4143 4144	Welwyn Garden City Welwyn Garden City	Goblins Green Goblins Green Creswick Court Creswick Court Creswick Court Creswick Court Creswick Court Creswick Court Creswick Court Creswick Court Creswick Court	Unclassified ()	UNSUITABLE FOR PARKING UNSUITABLE FOR PARKING 0 1 CALCULATED 1 CALCULATED 2 CALCULATED 2 CALCULATED 3 CALCULATED 0 UNSUITABLE FOR PARKING	3.449711 4.66925 3.94546 6.25937 3.88767 21.56569 7.376144 12.04401 16.55024 3.35664 7.355501 7.355501 7.355501 9.50122 69.75552 4.1894 5.21115
4130 4131 4132 4133 4134 4135 4136 4137 4138 4139 4140 4141 4142 4143 4144	Welwyn Garden City Welwyn Garden City	Goblins Green Goblins Green Goblins Green Goblins Green Goblins Green Goblins Green Goblins Green Goblins Green Goblins Green Creswick Court Creswick Court	Unclassified (1) Unclassified (1) Unclassified (2)	UNSUITABLE FOR PARKING UNSUITABLE FOR PARKING UNSUITABLE FOR PARKING ICALCULATED ICAL	3.44971 4.66925 3.94546 6.2933 3.88767 21.56569 7.37614 12.04401 16.55024 7.37544 7.35501 7.32759 9.50192 6.975552 4.1894 5.21115 3.72348 3.53185
4130 4131 4132 4133 4134 4135 4136 4137 4138 4139 4140 4141 4142 4143 4144 4145 4146	Welwyn Garden City Welwyn Garden City	Goblins Green Goblins Green Goblins Green Goblins Green Goblins Green Goblins Green Goblins Green Goblins Green Goblins Green Goblins Green Creswick Court Creswick Court Goblins Green Goblins Green	Unclassified (1) Unclassified (1) Unclassified (2)	UNSUITABLE FOR PARKING UNSUITABLE FOR PARKING UNSUITABLE FOR PARKING ICALCULATED ICALCULATED CALCULATED ICALCULATED	3.44971 4.66925 3.94546 6.25937 3.88767 21.56569 7.37614 16.55024 3.3566 3.57684 7.32759 9.50192 9.50192 9.50192 9.50192 5.21115 3.72318 3.53185 7.24837
4130 4131 4132 4133 4134 4135 4136 4137 4138 4139 4140 4141 4142 4143 4144 4145 4146	Welwyn Garden City Welwyn Garden City	Goblins Green Goblins Green Goblins Green Goblins Green Goblins Green Goblins Green Goblins Green Goblins Green Goblins Green Creswick Court Creswick Court	Unclassified (1) Unclassified (1) Unclassified (2)	UNSUITABLE FOR PARKING UNSUITABLE FOR PARKING UNSUITABLE FOR PARKING ICALCULATED ICAL	3.449711 4.66925 3.94546 6.29337 3.88767 21.56569 7.37614 16.55024 3.3566 3.57684 7.5501 7.32759 9.50192 69.75552 4.1894 4.1894
4130 4132 4132 4133 4134 4136 4136 4137 4137 4138 4139 4140 4141 4141 4142 4143 4146 4146 4147	Welwyn Garden City Welwyn Garden City	Goblins Green Goblins Green Goblins Green Goblins Green Goblins Green Goblins Green Goblins Green Goblins Green Goblins Green Goblins Green Creswick Court Creswick Court Goblins Green Goblins Green	Unclassified (1) Unclassified (1) Unclassified (2)	UNSUITABLE FOR PARKING UNSUITABLE FOR PARKING UNSUITABLE FOR PARKING ICALCULATED ICALCULATED CALCULATED ICALCULATED	3.44971 4.66925 3.94546 6.25937 3.88767 21.56569 7.37614 16.55024 3.3566 3.57684 7.32759 9.50192 9.50192 9.50192 9.50192 5.21115 3.72318 3.53185 7.24837
4130 4131 4132 4133 4134 4135 4136 4136 4137 4138 4139 4140 4141 4142 4143 4144 4145 4146 4147 4148	Welwyn Garden City Welwyn Garden City	Goblins Green Goblins Green Goblins Green Goblins Green Goblins Green Goblins Green Goblins Green Goblins Green Goblins Green Creswick Court Creswick Court Creswick Court Creswick Court Creswick Court Creswick Court Creswick Court Creswick Court Goblins Green Goblins Green Goblins Green Edgars Court Broadwater Crescent	Unclassified (1) Unclassified (1) Unclassified (2)	UNSUITABLE FOR PARKING UNSUITABLE FOR PARKING INSUITABLE FOR PARKING ICALCULATED ICAL	3.44971 4.66925 3.94546 6.25937 3.88767 21.56569 7.37614 12.04401 16.55024 7.37544 7.355501 7.3755501 7.32759 9.50192 9.50192 9.50192 9.51192 5.21115 3.73188 3.53185 7.24837 20.2833 48.0758
4130 4131 4132 4133 4134 4135 4136 4137 4138 4139 4140 4141 4142 4143 4144 4145 4146 4147 4148 4149	Welwyn Garden City Welwyn Garden City	Goblins Green Goblins Green Goblins Green Goblins Green Goblins Green Goblins Green Goblins Green Goblins Green Goblins Green Creswick Court Creswick Court Goblins Green Edgars Court Broadwater Crescent	Unclassified ()	UNSUITABLE FOR PARKING UNSUITABLE FOR PARKING INSUITABLE FOR PARKING ICALCULATED IUNSUITABLE FOR PARKING IUNSUITABLE FOR PARKING IUNSUITABLE FOR PARKING ICALCULATED ICALCULATED ICALCULATED IUNSUITABLE FOR PARKING IUNSUITABLE FOR PARKING ICALCULATED IUNSUITABLE FOR PARKING ICALCULATED IUNSUITABLE FOR PARKING IUNSUITABLE FOR PARKING	3.44971 4.66925 3.94546 6.2937 3.88767 21.56569 7.37614 16.55024 3.3566 7.37614 7.375501 7.32759 9.50192 69.75552 4.1894 5.21115 13.72318 3.53185 7.24837 20.2833 48.0758 18.16148
4130 4132 4133 4134 4135 4136 4136 4136 4137 4137 4138 4139 4140 4141 4141 4142 4143 4146 4147 4146 4147 4148 4149 4149 4150	Welwyn Garden City Welwyn Garden City	Goblins Green Goblins Green Creswick Court Creswick Court Broadwater Crescent Broadwater Crescent	Unclassified (1) Unclassified (1) Unclassified (2)	UNSUITABLE FOR PARKING UNSUITABLE FOR PARKING INSUITABLE FOR PARKING ICALCULATED INSUITABLE FOR PARKING INSUITABLE FOR PARKING <td>3.44971 4.66925 3.94546 6.25937 3.88767 21.56569 7.37614 12.04401 16.55024 3.357684 7.35758 3.357684 7.55501 7.37759 9.50122 69.75552 4.1894 5.21115 13.72318 3.53185 7.24837 20.2833 48.0758 48.16148 5.35766</td>	3.44971 4.66925 3.94546 6.25937 3.88767 21.56569 7.37614 12.04401 16.55024 3.357684 7.35758 3.357684 7.55501 7.37759 9.50122 69.75552 4.1894 5.21115 13.72318 3.53185 7.24837 20.2833 48.0758 48.16148 5.35766
4130 4131 4132 4133 4133 4134 4135 4136 4137 4138 4139 4140 4141 4141 4142 4143 4144 4145 4146 4147 4148 4149 4151	Welwyn Garden City Welwyn Garden City	Goblins Green Goblins Green Goblins Green Goblins Green Goblins Green Goblins Green Goblins Green Goblins Green Goblins Green Creswick Court Creswick Court Goblins Green Edgars Court Broadwater Crescent	Unclassified 0	UNSUITABLE FOR PARKING UNSUITABLE FOR PARKING 0 1 CALCULATED 2 4 CALCULATED 2 2 CALCULATED 3 CALCULATED 3 CALCULATED 0 0 UNSUITABLE FOR PARKING 0 UNSUTABLE FOR PARKING 0 UNSUTABLE FOR PARKING 0 UNSUTABLE FOR PARKING <td>3.44971 4.66925 3.94546 6.25937 3.88767 21.56569 7.37614 12.04401 16.55024 3.35764 7.375501 7.32759 9.50122 69.75552 4.1894 5.21115 3.72318 3.53185 7.24837 7.25959 7.25159 7.5559 7.2559 7.25159 7.25</td>	3.44971 4.66925 3.94546 6.25937 3.88767 21.56569 7.37614 12.04401 16.55024 3.35764 7.375501 7.32759 9.50122 69.75552 4.1894 5.21115 3.72318 3.53185 7.24837 7.25959 7.25159 7.5559 7.2559 7.25159 7.25
4130 4131 4132 4133 4133 4134 4135 4136 4137 4138 4139 4140 4141 4141 4142 4143 4144 4145 4146 4147 4148 4149 4151	Welwyn Garden City Welwyn Garden City	Goblins Green Goblins Green Creswick Court Creswick Court Broadwater Crescent Broadwater Crescent	Unclassified 0	UNSUITABLE FOR PARKING UNSUITABLE FOR PARKING INSUITABLE FOR PARKING ICALCULATED INSUITABLE FOR PARKING INSUITABLE FOR PARKING <td>3.44971 4.66925 3.94546 6.25937 3.88767 21.56569 7.37614 12.04401 16.55024 3.3566 3.357684 7.35758 9.5012 9.5012 9.5012 9.5012 9.5552 4.1894 5.21115 13.72318 3.53185 7.24837 20.2833 48.0758 18.16148 5.35766</td>	3.44971 4.66925 3.94546 6.25937 3.88767 21.56569 7.37614 12.04401 16.55024 3.3566 3.357684 7.35758 9.5012 9.5012 9.5012 9.5012 9.5552 4.1894 5.21115 13.72318 3.53185 7.24837 20.2833 48.0758 18.16148 5.35766
4130 4131 4132 4133 4134 4135 4136 4136 4137 4138 4139 4140 4141 4142 4143 4144 4145 4144 4145 4149 4150	Welwyn Garden City Welwyn Garden City	Goblins Green Goblins Green Goblins Green Goblins Green Goblins Green Goblins Green Goblins Green Goblins Green Goblins Green Goblins Green Creswick Court Creswick Court Creswick Court Creswick Court Creswick Court Creswick Court Creswick Court Creswick Court Creswick Court Goblins Green Edgars Court Broadwater Crescent Broadwater Crescent Broadwater Crescent	Unclassified (1) Unclassified (1) Unclassified (2)	UNSUITABLE FOR PARKING UNSUITABLE FOR PARKING INSUITABLE FOR PARKING ICALCULATED ICAL	3.44971 4.66925 3.94546 6.25937 3.88767 21.56569 7.37614 12.04401 16.55024 7.37514 12.04401 16.55024 7.375501 7.375501 7.32759 9.75552 4.1894 5.21115 3.73188 3.53185 7.24837 20.2833 48.0758 18.16148 5.35796 9.15017 3.86693
4130 4132 4133 4134 4135 4136 4136 4137 4138 4139 4140 4141 4142 4143 4144 4145 4146 4147 4147 4148 4149 4150 4151	Welwyn Garden City Welwyn Garden City	Goblins Green Goblins Green Goblins Green Goblins Green Goblins Green Goblins Green Goblins Green Goblins Green Goblins Green Creswick Court Creswick Court Broadwater Crescent Broadwater Crescent Broadwater Crescent Broadwater Crescent Broadwater Crescent	Unclassified () Unclassified	UNSUITABLE FOR PARKING UNSUITABLE FOR PARKING O OUNSUITABLE FOR PARKING CALCULATED CALCULATED CALCULATED CALCULATED CALCULATED CALCULATED CALCULATED CALCULATED CALCULATED O UNSUITABLE FOR PARKING 0 UINSUITABLE FOR PARKING 1 CALCULATED 1 CALCULATED 1 CALCULATED 1 CALCULATED 0 UNSUITABLE FOR PARKING 0	3.44971 4.66925 3.94546 6.25937 3.88767 21.56569 7.37614 12.04401 16.55024 3.357684 7.357684 7.35759 9.50192 69.75552 4.1894 5.21115 13.72318 3.53185 5.21115 13.72318 3.53185 5.2115 13.72318 3.53786 9.15017 3.86693 6.49509
4130 4132 4132 4133 4134 4135 4136 4137 4137 4138 4139 4140 4141 4141 4142 4143 4144 4145 4146 4147 4148 4149 4151 4151 4152	Welwyn Garden City Welwyn Garden City	Goblins Green Goblins Green Creswick Court Creswick Court Broadwater Crescent Broadwater Crescent Broadwater Crescent Broadwater Crescent Broadwater Crescent	Unclassified 0	UNSUITABLE FOR PARKING UNSUITABLE FOR PARKING O UNSUITABLE FOR PARKING 1 CALCULATED 1 CALCULATED 2 CALCULATED 2 CALCULATED 3 CALCULATED 0 UNSUITABLE FOR PARKING	3.44971 4.66925 3.94546 6.25937 3.88767 21.56569 7.37614 12.04401 16.55024 7.37614 12.04401 16.55024 7.37568 3.357684 7.32759 9.50122 69.75552 69.75552 69.75552 69.75552 69.75552 69.75552 69.75552 69.75552 69.75552 69.75552 69.75552 69.75552 69.75552 69.75552 69.75552 69.75552 7.24837 7.2599 7.2599 7.2599 7.2599 7.2599 7.2599 7.35599 7.24837 7.24827 7.24877 7.24877 7.248777 7.248777 7.24
4130 4131 4132 4133 4133 4134 4135 4136 4136 4137 4138 4139 4140 4141 4141 4142 4143 4144 4145 4146 4147 4148 4149 4155	Welwyn Garden City Welwyn Garden City	Goblins Green Goblins Green Goblins Green Goblins Green Goblins Green Goblins Green Goblins Green Goblins Green Goblins Green Goblins Green Creswick Court Creswick Court Creswick Court Creswick Court Creswick Court Creswick Court Creswick Court Creswick Court Goblins Green Goblins Green Edgars Court Broadwater Crescent Broadwater Crescent Broadwater Crescent Broadwater Crescent Broadwater Crescent Broadwater Crescent Broadwater Crescent Broadwater Crescent	Unclassified (1) Unclassified (1) Unclassified (2)	UNSUITABLE FOR PARKING UNSUITABLE FOR PARKING INSUITABLE FOR PARKING ICALCULATED INSUITABLE FOR PARKING ICALCULATED IUNSUITABLE FOR PARKING IUNSUITABLE FOR PARKI	3.44971 4.66925 3.94546 6.25937 3.88767 21.56569 7.37614 12.04401 16.55024 3.35666 3.57684 7.35550 4.1894 5.21115 5.21115 5.21115 5.21115 3.53188 3.53188 3.53188 3.53188 3.53188 3.53188 3.53796 9.15017 3.86693 6.49509 4.20202 3.74582
4130 4131 4132 4133 4133 4134 4135 4136 4136 4137 4138 4139 4140 4141 4141 4142 4143 4144 4145 4146 4147 4148 4149 4155	Welwyn Garden City Welwyn Garden City	Goblins Green Goblins Green Creswick Court Creswick Court Broadwater Crescent Broadwater Crescent Broadwater Crescent Broadwater Crescent Broadwater Crescent	Unclassified (1) Unclassified (1) Unclassified (2)	UNSUITABLE FOR PARKING UNSUITABLE FOR PARKING INSUITABLE FOR PARKING ICALCULATED ICAL	3.44971 4.66925 3.94546 6.25937 3.88767 21.56569 7.37614 3.85764 7.35014 7.35014 7.35014 7.350192 6.975552 4.1894 5.21115 13.72318 3.53185 7.24837 20.2833 48.0758 18.16148 5.35796 9.15017 3.86693 6.49509 4.2026 3.74582 4.63047
4130 4131 4132 4133 4133 4134 4135 4136 4137 4138 4139 4140 4141 4142 4143 4144 4145 4146 4147 4147 4148 4149 4150 4150 4155 4155 4155	Welwyn Garden City Welwyn Garden City	Goblins Green Goblins Green Goblins Green Goblins Green Goblins Green Goblins Green Goblins Green Goblins Green Goblins Green Goblins Green Creswick Court Creswick Court Creswick Court Creswick Court Creswick Court Creswick Court Creswick Court Creswick Court Goblins Green Goblins Green Edgars Court Broadwater Crescent Broadwater Crescent Broadwater Crescent Broadwater Crescent Broadwater Crescent Broadwater Crescent Broadwater Crescent Broadwater Crescent	Unclassified (1) Unclassified (1) Unclassified (2)	UNSUITABLE FOR PARKING UNSUITABLE FOR PARKING INSUITABLE FOR PARKING ICALCULATED INSUITABLE FOR PARKING ICALCULATED IUNSUITABLE FOR PARKING IUNSUITABLE FOR PARKI	3.44971 4.66925 3.94546 6.25937 3.88767 21.56569 7.37614 12.04401 16.55024 3.35668 7.375501 7.32759 9.50122 69.75552 69.75552 69.75552 69.75552 69.75552 69.75552 69.75552 69.75552 69.75552 69.75552 69.75552 69.75552 69.75552 69.75552 69.75552 69.75552 69.75552 69.75552 69.75552 7.24837 7.24837 7.24837 7.20833 8.816148 5.35796 9.15017
4130 4132 4133 4134 4135 4136 4136 4137 4138 4139 4140 4141 4141 4142 4143 4144 4144 4144 4145 4146 4147 4148 4149 4150 4155 4156 4157	Welwyn Garden City Welwyn Garden City	Goblins Green Goblins Green Creswick Court Creswick Court Broadwater Crescent Broadwater Crescent	Unclassified (1) Unclassified (1) Unclassified (2)	UNSUITABLE FOR PARKING UNSUITABLE FOR PARKING INSUITABLE FOR PARKING ICALCULATED INSUITABLE FOR PARKING INSUITABLE FOR PARKING <tr< td=""><td>3.44971 4.66925 3.94546 6.25937 3.88767 21.56569 7.37614 12.04401 16.55024 3.3566 3.357684 7.35758 4.1894 5.21115 13.72318 3.53185 7.24837 20.2833 48.0758 18.16148 5.35796 9.15017 3.86693 6.45509 4.22026 3.74582 3.74582</td></tr<>	3.44971 4.66925 3.94546 6.25937 3.88767 21.56569 7.37614 12.04401 16.55024 3.3566 3.357684 7.35758 4.1894 5.21115 13.72318 3.53185 7.24837 20.2833 48.0758 18.16148 5.35796 9.15017 3.86693 6.45509 4.22026 3.74582 3.74582
4130 4132 4133 4133 4134 4135 4136 4137 4136 4137 4138 4139 4140 4141 4141 4142 4143 4144 4145 4146 4147 4148 4149 4155 4155 4155 4155 4155	Welwyn Garden City Welwyn Garden City	Goblins Green Goblins Green Goblins Green Goblins Green Goblins Green Goblins Green Goblins Green Goblins Green Goblins Green Goblins Green Creswick Court Creswick Court Broadwater Crescent Broadwater Crescent	Unclassified () Unclassified	UNSUITABLE FOR PARKING UNSUITABLE FOR PARKING 1 CALCULATED 1 CALCULATED 2 CALCULATED 2 CALCULATED 3 CALCULATED 2 CALCULATED 0 UNSUITABLE FOR PARKING 0 UNSUITABLE FOR PARKING </td <td>3.44971 4.66925 3.94546 6.25937 3.88767 21.56569 7.37614 12.04401 16.55024 3.35664 7.357684 7.35550 69.75552 7.24837 7.248</td>	3.44971 4.66925 3.94546 6.25937 3.88767 21.56569 7.37614 12.04401 16.55024 3.35664 7.357684 7.35550 69.75552 7.24837 7.248
4130 4131 4132 4133 4133 4134 4135 4136 4137 4138 4139 4140 4141 4142 4143 4144 4145 4144 4145 4146 4147 4147 4148 4149 4150 4155 4155 4156 4157 4158	Welwyn Garden City Welwyn Garden City	Goblins Green Goblins Green Goblins Green Goblins Green Goblins Green Goblins Green Goblins Green Goblins Green Goblins Green Goblins Green Creswick Court Creswick Court Creswick Court Creswick Court Creswick Court Creswick Court Creswick Court Creswick Court Creswick Court Goblins Green Edgars Court Broadwater Crescent Broadwater Crescent	Unclassified (1) Unclassified (1) Unclassified (2)	UNSUITABLE FOR PARKING UNSUITABLE FOR PARKING INSUITABLE FOR PARKING ICALCULATED ICAL	3.44971 4.66925 3.94546 6.25937 3.88767 21.56569 7.37614 12.04401 16.55024 3.35664 7.357580 4.1894 5.21115 3.57684 5.21115 3.73188 3.53185 7.24837 20.2833 48.0758 18.16148 5.35796 9.15017 3.86693 6.49509 4.22026 3.74582 4.63047 13.97802 3.75552 4.63047 3.75552 4.63047 3.75552 4.63047 3.75552 3.66094
$\begin{array}{c} 4130\\ 4130\\ 4131\\ 4132\\ 4133\\ 4134\\ 4135\\ 4136\\ 4137\\ 4138\\ 4139\\ 4140\\ 4141\\ 4142\\ 4142\\ 4143\\ 4144\\ 4144\\ 4144\\ 4144\\ 4145\\ 4149\\ 4150\\ 4151\\ 4155\\ 4156\\ 4155\\ 4155\\ 4156\\ 4157\\ 4158\\ 4159\\ 4160\\ 4159\\ 4160\\ 4159\\ 4160\\ 4159\\ 4160\\ 4150\\$	Welwyn Garden City Welwyn Garden City	Goblins Green Goblins Green Creswick Court Creswick Court Creswick Court Creswick Court Creswick Court Creswick Court Creswick Court Creswick Court Creswick Court Creswick Court Broadwater Crescent Broadwater Crescent Br	Unclassified (1) Unclassified (1) Unclassified (2)	UNSUITABLE FOR PARKING UNSUITABLE FOR PARKING INSUITABLE FOR PARKING ICALCULATED INSUITABLE FOR PARKING INSUITABLE FOR PARKING IUNSUITABLE FOR PARKING<	3.44971 4.66925 3.94546 6.25937 3.88767 21.56569 7.37614 12.04401 16.55024 3.357684 7.357684 7.55501 7.37518 3.357684 7.55501 9.75552 4.1894 5.21115 13.72318 3.53185 7.24837 20.2833 48.16144 5.35796 9.15017 3.86693 6.49509 4.22026 3.74582 4.63047 13.97802 3.75553 3.66994 4.63047 13.97802 3.75553
$\begin{array}{c} 4130\\ 4130\\ 4131\\ 4132\\ 4133\\ 4134\\ 4135\\ 4136\\ 4137\\ 4138\\ 4139\\ 4140\\ 4141\\ 4142\\ 4142\\ 4143\\ 4144\\ 4144\\ 4144\\ 4144\\ 4145\\ 4149\\ 4150\\ 4151\\ 4155\\ 4156\\ 4155\\ 4155\\ 4156\\ 4157\\ 4158\\ 4159\\ 4160\\ 4159\\ 4160\\ 4159\\ 4160\\ 4159\\ 4160\\ 4150\\$	Welwyn Garden City Welwyn Garden City	Goblins Green Goblins Green Goblins Green Goblins Green Goblins Green Goblins Green Goblins Green Goblins Green Goblins Green Goblins Green Creswick Court Creswick Court Creswick Court Creswick Court Creswick Court Creswick Court Creswick Court Creswick Court Creswick Court Goblins Green Edgars Court Broadwater Crescent Broadwater Crescent	Unclassified (1) Unclassified (1) Unclassified (2)	UNSUITABLE FOR PARKING UNSUITABLE FOR PARKING INSUITABLE FOR PARKING ICALCULATED ICAL	3.44971 4.66925 3.94546 6.25937 3.88767 21.56569 7.37614 12.04401 16.55024 3.35664 7.357580 4.1894 5.21115 3.57684 5.21115 3.73188 3.53185 7.24837 20.2833 48.0758 18.16148 5.35796 9.15017 3.86693 6.49509 4.22026 3.74582 4.63047 13.97802 3.75552 4.63047 3.75552 4.63047 3.75552 4.63047 3.75552 3.66094
4130 4132 4133 4134 4135 4136 4136 4137 4137 4138 4139 4140 4141 4141 4142 4143 4144 4145 4146 4147 4148 4149 4150 4155 4155 4155 4155 4156 4157 4158 4159 4150 4159 4150 4159 4150 4159 4159 4159 4159 4159 4159 4159 4159	Welwyn Garden City Welwyn Garden City	Goblins Green Goblins Green Creswick Court Creswick Court Broadwater Crescent Broadwater C	Unclassified () Unclassified	UNSUITABLE FOR PARKING UNSUITABLE FOR PARKING INSUITABLE FOR PARKING ICALCULATED INSUITABLE FOR PARKING INSUITABLE FOR PARKING IUNSUITABLE FOR PARKING<	3.44971 4.66925 3.94546 6.25937 3.88767 21.56569 7.37614 12.0400 16.55024 3.357684 7.357684 7.35758 3.357684 7.35759 9.50192 69.75552 4.1894 5.21115 13.72318 3.53185 7.24837 20.2833 48.16148 5.35796 9.15017 3.86693 6.45509 4.22026 3.74582 3.75553 3.75553 3.66994 4.63047 13.97802 3.75553
4130 4131 4132 4133 4133 4134 4135 4136 4136 4137 4138 4139 4140 4141 4141 4142 4143 4144 4145 4146 4155 4155 4155 4155 4155	Welwyn Garden City Welwyn Garden City	Goblins Green Goblins Green Creswick Court Creswick Court Creswick Court Creswick Court Creswick Court Creswick Court Creswick Court Creswick Court Creswick Court Creswick Court Broadwater Crescent Broadwater Crescent Br	Unclassified (1) Unclassified (1) Unclassified (2)	UNSUITABLE FOR PARKING UNSUITABLE FOR PARKING 1 CALCULATED 1 CALCULATED 2 CALCULATED 2 CALCULATED 3 CALCULATED 2 CALCULATED 0 UNSUITABLE FOR PARKING 1 CALCULATED 0 UNSUITABLE FOR PARKING	3.44971 4.66925 3.94546 6.25937 3.88767 21.56569 7.37614 12.04401 16.55024 7.37514 7.37559 9.50122 69.75552 4.1894 7.35318 7.24837 3.5559 3.75553 3.75553 3.66094 4.55559 3.75553 3.66094 4.55559 3.75553 3.66094 4.55559 3.75553 3.66094 3.75553 3.66094 3.75553 3.66094 3.732555 3.742557 3.75553 3.66094 4.55559 3.75553 3.66094 4.55559 3.75553 3.66094 3.75553 3.66094 3.732555 3.75559 3.7559

	Welwyn Garden City	Broadwater Crescent		0 UNSUITABLE FOR PARKING	5.560737
	Welwyn Garden City	Athelstan Walk N		5 CALCULATED	26.774815
	Welwyn Garden City	Athelstan Walk N		0 UNSUITABLE FOR PARKING	21.846208
	Welwyn Garden City	Athelstan Walk N		3 CALCULATED	18.241297
	Welwyn Garden City	Athelstan Walk N		0 UNSUITABLE FOR PARKING	4.660084
	Welwyn Garden City Welwyn Garden City	Athelstan Walk N Athelstan Walk N		0	3.129931 3.877924
	Welwyn Garden City	Athelstan Walk N		0 UNSUITABLE FOR PARKING	4.499499
	Welwyn Garden City	Atheistan Walk N		2 CALCULATED	13.829714
	Welwyn Garden City	Atheistan Walk N		2 CALCULATED	10.111564
	Welwyn Garden City	Athelstan Walk N		1 CALCULATED	9.998284
	Welwyn Garden City	Atheistan Walk N		1 CALCULATED	9.520152
	Welwyn Garden City	Athelstan Walk N		1 CALCULATED	9.580685
	Welwyn Garden City	Athelstan Walk N		0 UNSUITABLE FOR PARKING	4.439192
	Welwyn Garden City	Broadwater Crescent		1 CALCULATED	8.072655
	Welwyn Garden City	Broadwater Crescent		1 CALCULATED	6.586321
	Welwyn Garden City	Broadwater Road		4 CALCULATED	72.138468
	Welwyn Garden City	Broadwater Road		1 CALCULATED	5.112776
	Welwyn Garden City	Holwell Road		3 CALCULATED	16.527261
	Welwyn Garden City	Peartree Court		0 UNSUITABLE FOR PARKING	30.666073
	Welwyn Garden City	Holwell Road	Unclassified	2 CALCULATED	12.748309
	Welwyn Garden City	Peartree Lane	Unclassified	3 CALCULATED	18.110782
	Welwyn Garden City	Peartree Lane	Unclassified	1 CALCULATED	8.500202
4189	Welwyn Garden City	The Spinney	Unclassified	5 CALCULATED	25.356195
4190	Welwyn Garden City	The Spinney	Unclassified	3 CALCULATED	15.617674
4191	Welwyn Garden City	The Spinney	Unclassified	0	3.832048
4192	Welwyn Garden City	The Spinney		1 CALCULATED	9.565769
	Welwyn Garden City	The Spinney	Unclassified	0 UNSUITABLE FOR PARKING	36.033388
	Welwyn Garden City	Peartree Lane		2 CALCULATED	61.794605
	Welwyn Garden City	Peartree Lane		0	3.976565
	Welwyn Garden City	Peartree Lane		0	4.737668
	Welwyn Garden City	Peartree Lane		1 CALCULATED	9.051911
	Welwyn Garden City	Well Garth		0 UNSUITABLE FOR PARKING	25.53288
	Welwyn Garden City	Well Garth		0 UNSUITABLE FOR PARKING	15.36276
	Welwyn Garden City	Well Garth		6 CALCULATED	30.32885
	Welwyn Garden City	Well Garth		3 CALCULATED	15.418292
-	Welwyn Garden City	Well Garth		1 CALCULATED	5.728353
	Welwyn Garden City	Well Garth		0	4.691726
	Welwyn Garden City	Well Garth		0	3.835057
	Welwyn Garden City	Well Garth		0	4.589269
	Welwyn Garden City	Well Garth		5 CALCULATED	25.372288
	Welwyn Garden City	Peartree Lane		1 CALCULATED	9.313341
	Welwyn Garden City	Peartree Lane		3 CALCULATED	19.521659
	Welwyn Garden City	Bedwell Close		2 CALCULATED	11.193202
	Welwyn Garden City	Bedwell Close		6 CALCULATED	32.099801
	Welwyn Garden City	Bedwell Close		1 CALCULATED	9.09626
	Welwyn Garden City	Bedwell Close		0	3.924125
	Welwyn Garden City	Bedwell Close		0	3.7604
	Welwyn Garden City Welwyn Garden City	Bedwell Close Bedwell Close		4 CALCULATED	4.596781
	Welwyn Garden City	Peartree Lane		1 CALCULATED	9.439144
	Welwyn Garden City	Peartree Lane		1 CALCULATED	6.535322
	Welwyn Garden City	Peartree Lane		5 CALCULATED	28.420312
	Welwyn Garden City	Pond Croft		0 UNSUITABLE FOR PARKING	11.492283
	Welwyn Garden City	Pond Croft		0 UNSUITABLE FOR PARKING	4.198729
	Welwyn Garden City	Pond Croft		0 UNSUITABLE FOR PARKING	28.545773
	Welwyn Garden City	Pond Croft		0 CALCULATED	50.408074
	Welwyn Garden City	Pond Croft		9 CALCULATED	49.196644
	Welwyn Garden City	Pond Croft		0 UNSUITABLE FOR PARKING	27.322106
	Welwyn Garden City	Pond Croft		1 CALCULATED	5.582467
	Welwyn Garden City	Pond Croft		2 CALCULATED	11.514722
	Welwyn Garden City	Peartree Lane		5 CALCULATED	26.392082
	Welwyn Garden City	Peartree Lane		0	3.488618
	Welwyn Garden City	Peartree Lane		0	3.717872
	Welwyn Garden City	Peartree Lane		3 CALCULATED	17.744841
	Welwyn Garden City	Holwell Road		0 UNSUITABLE FOR PARKING	31.171201
	Welwyn Garden City	Holwell Road		0 UNSUITABLE FOR PARKING	7.409366
	Welwyn Garden City	The Reeds		2 CALCULATED	11.487119
	Welwyn Garden City	The Reeds		4 CALCULATED	21.161537
	Welwyn Garden City	Coralsmead		3 CALCULATED	16.178464
	Welwyn Garden City	Holwell Road		4 CALCULATED	20.049705
	Welwyn Garden City	Holwell Road		1 CALCULATED	7.452359
	Welwyn Garden City	Holwell Road		0	4.293686
	Welwyn Garden City	Holwell Road		0	4.135316
	Welwyn Garden City	Holwell Road		1 CALCULATED	8.01123
	Welwyn Garden City	Peartree Court		4 CALCULATED	21.983303
	Welwyn Garden City	Peartree Court		2 CALCULATED	12.176179
	Welwyn Garden City	Peartree Court		0	4.3553
	Welwyn Garden City	Peartree Court			4.527154
	Welwyn Garden City	Peartree Court		6 CALCULATED	33.09308
	Welwyn Garden City	Peartree Court		2 CALCULATED	13.34129
	Welwyn Garden City	Peartree Court		1 CALCULATED	8.36010
	Welwyn Garden City	Peartree Court		0 UNSUITABLE FOR PARKING	5.30605
	Welwyn Garden City	Peartree Court		4 CALCULATED	20.90981
	Welwyn Garden City	The Reeds		2 CALCULATED	12.63206
	Welwyn Garden City	The Reeds		4 CALCULATED	22.5412
4257	Welwyn Garden City	Holwell Road		0 UNSUITABLE FOR PARKING	8.54151
	Welwyn Garden City Welwyn Garden City	Holwell Road			5.29038
4258		The Reeds		7 CALCULATED	37.53077
4258 4263		The Read-			
4258 4263 4264	Welwyn Garden City	The Reeds		0 UNSUITABLE FOR PARKING	5.93566
4258 4263 4264 4269	Welwyn Garden City Welwyn Garden City	The Reeds	Dropped Kerb	0	4.0865
4258 4263 4264 4269 4271	Welwyn Garden City		Dropped Kerb Dropped Kerb		

4274	Welwyn Garden City	By The Mount	Unclassified	0	4.94695
4281	Welwyn Garden City	Athelstan Walk S	Unclassified	3 CALCULATED	15.773651
4283	Welwyn Garden City	Athelstan Walk S	Unclassified	1 CALCULATED	5.285505
4285	Welwyn Garden City	Athelstan Walk S	Unclassified	3 CALCULATED	18.223239
4287	Welwyn Garden City	Athelstan Walk S	Unclassified	1 CALCULATED	6.086214
4301	Welwyn Garden City	Coralsmead	Unclassified	1 CALCULATED	7.69677
4304	Welwyn Garden City	Coralsmead	Unclassified	0	4.837364
4307	Welwyn Garden City	Coralsmead	Unclassified	0	4.696729
4322	Welwyn Garden City	Athelstan Walk N	Unclassified	1 CALCULATED	6.346271
4329	Welwyn Garden City	Broadwater Road	Unclassified	0	2.684223
4330	Welwyn Garden City	Broadwater Road	Single yellow line	0	4.26235
4333	Welwyn Garden City	Holwell Road	Unclassified	1 CALCULATED	5.668743
4336	Welwyn Garden City	Peartree Court	Unclassified Nose-In	2	5.523085
4341	Welwyn Garden City	Peartree Court	Unclassified	1 CALCULATED	5.373566
4343	Welwyn Garden City	The Spinney	Unclassified	2 CALCULATED	12.955267
4345	Welwyn Garden City	The Spinney	Unclassified	1 CALCULATED	5.192783
4347	Welwyn Garden City	The Spinney	Unclassified	0	4.182907
4350	Welwyn Garden City	The Spinney	Unclassified	0 UNSUITABLE FOR PARKING	24.034615
4357	Welwyn Garden City	Bedwell Close	Unclassified	0	3.639084
4358	Welwyn Garden City	Bedwell Close	Unclassified	0	2.948976
4362	Welwyn Garden City	Well Garth	Unclassified	0	4.10588
4365	Welwyn Garden City	Well Garth	Unclassified	1 CALCULATED	7.158421
4368	Welwyn Garden City	By The Mount	Unclassified	0	2.974038



	_						Space' Occupied by Beat
OBJECTID	TYPE	ACTIVITY	LINK ID	TOWN	LINK	CLASS	00:30 - 05:30
239	LGV	Parked	4031	Welwyn Garden City	Holwell Road	Unclassified	1
240	LGV	Parked	4245	Welwyn Garden City	Peartree Court	Unclassified	1
241	Car	Parked	4246	Welwyn Garden City	Peartree Court	Unclassified	1
242	Car	Parked		Welwyn Garden City	Peartree Court	Unclassified	1
	Car	Parked		Welwyn Garden City	Peartree Court	Unclassified	1
244		Parked		Welwyn Garden City	Peartree Court	Unclassified	1 1
	Car	Parked		Welwyn Garden City	Peartree Court	Unclassified	1 1
	Car	Parked		Welwyn Garden City	Peartree Court	Unclassified	
240		Parked		Welwyn Garden City	Peartree Court	Unclassified	1
248		Parked		Welwyn Garden City	Peartree Court	Unclassified Nose-In	
240		Parked		Welwyn Garden City	Peartree Court	Unclassified Nose-In	
249		Parked		Welwyn Garden City	Peartree Court	Unclassified Nose-In	
250		Parked		, ,		Unclassified Nose-In	
				Welwyn Garden City	Peartree Court	Unclassified Nose-In	
	Car	Parked		Welwyn Garden City	Peartree Court		
253		Parked		Welwyn Garden City	Peartree Court	Unclassified Nose-In	
254		Parked		Welwyn Garden City	Peartree Court	Unclassified Nose-In	1
255		Parked		Welwyn Garden City	Peartree Court	Unclassified Nose-In	1
256		Parked		Welwyn Garden City	The Spinney	Unclassified	1
257		Parked		Welwyn Garden City	The Spinney	Unclassified	1
258		Parked		Welwyn Garden City	The Spinney	Unclassified	1
259	Car	Parked	4190	Welwyn Garden City	The Spinney	Unclassified	1
260	Car	Parked	4190	Welwyn Garden City	The Spinney	Unclassified	1
261	Car	Parked	4343	Welwyn Garden City	The Spinney	Unclassified	1
262	Car	Parked	4343	Welwyn Garden City	The Spinney	Unclassified	1
263	Car	Parked	3827	Welwyn Garden City	The Spinney	Unclassified Nose-In	1
264	Car	Parked	3827	Welwyn Garden City	The Spinney	Unclassified Nose-In	1
265	LGV	Parked	3827	Welwyn Garden City	The Spinney	Unclassified Nose-In	1
266	Car	Parked	3827	Welwyn Garden City	The Spinney	Unclassified Nose-In	1
267	Car	Parked	3827	Welwyn Garden City	The Spinney	Unclassified Nose-In	1
268	Car	Parked		Welwyn Garden City	The Spinney	Unclassified Nose-In	1
269		Parked		Welwyn Garden City	The Spinney	Unclassified Nose-In	1
270		Parked		Welwyn Garden City	The Spinney	Unclassified	1
	Car	Parked		Welwyn Garden City	Peartree Lane	Dropped Kerb	1
	Car	Parked		Welwyn Garden City	Peartree Lane	Unclassified	1
	Car	Parked		Welwyn Garden City	Pond Croft	Unclassified	
273		Parked		Welwyn Garden City	Pond Croft	Unclassified	
	LGV	Parked		Welwyn Garden City	Pond Croft	Unclassified	
		Parked		, ,			
276				Welwyn Garden City	Pond Croft Pond Croft	Unclassified Nose-In	
	Car	Parked		Welwyn Garden City		Unclassified Nose-In	
278		Parked		Welwyn Garden City	Pond Croft	Unclassified Nose-In	
279		Parked		Welwyn Garden City	Pond Croft	Unclassified Nose-In	1
280		Parked		Welwyn Garden City	Pond Croft	Unclassified Nose-In	1
281	-	Parked		Welwyn Garden City	Peartree Lane	Unclassified	1
282		Parked		Welwyn Garden City	Peartree Lane	Unclassified	1
283		Parked		Welwyn Garden City	Peartree Lane	Unclassified	1
284		Parked		Welwyn Garden City	Well Garth	Unclassified	1
285		Parked		Welwyn Garden City	Well Garth	Unclassified	1
286		Parked		Welwyn Garden City	Well Garth	Unclassified	
287	LGV	Parked	4203	Welwyn Garden City	Well Garth	Unclassified	:
288	Car	Parked	4365	Welwyn Garden City	Well Garth	Unclassified	
289	Car	Parked	4365	Welwyn Garden City	Well Garth	Unclassified	
290	Car	Parked	4365	Welwyn Garden City	Well Garth	Unclassified	
291	Car	Parked	4202	Welwyn Garden City	Well Garth	Unclassified	
292	Car	Parked	3839	Welwyn Garden City	Well Garth	Unclassified Nose-In	:
293	Car	Parked	3839	Welwyn Garden City	Well Garth	Unclassified Nose-In	:
294	Car	Parked		Welwyn Garden City	Well Garth	Unclassified Nose-In	
295		Parked		Welwyn Garden City	Well Garth	Unclassified Nose-In	:
296		Parked		Welwyn Garden City	Well Garth	Unclassified Nose-In	1
297		Parked		Welwyn Garden City	Well Garth	Unclassified Nose-In	
298		Parked		Welwyn Garden City	Well Garth	Unclassified Nose-In	
298		Parked		Welwyn Garden City	Bedwell Close	Unclassified	
300		Parked		Welwyn Garden City	Bedwell Close	Unclassified	
		Parked		Welwyn Garden City	Bedwell Close		
301				WALLAND CHURCHY	IDEUWEILUUSE	Unclassified	

202							
302	Car	Parked	4212	Welwyn Garden City	Bedwell Close	Unclassified	
303	Car	Parked	4212	Welwyn Garden City	Bedwell Close	Unclassified	
304	Car	Parked	4212	Welwyn Garden City	Bedwell Close	Unclassified	
305		Parked		Welwyn Garden City	Bedwell Close	Unclassified	
305		Parked		Welwyn Garden City	Bedwell Close	Unclassified Nose-In	
		Parked	3851	Welwyn Garden City	Bedwell Close	Unclassified Nose-In	:
308	Car	Parked	4214	Welwyn Garden City	Bedwell Close	Unclassified	
309	Car	Parked	3848	Welwyn Garden City	Bedwell Close	Unclassified Nose-In	
310	Car	Parked	3848	Welwyn Garden City	Bedwell Close	Unclassified Nose-In	
311		Parked		Welwyn Garden City	Bedwell Close	Unclassified Nose-In	-
		Parked		Welwyn Garden City	Bedwell Close	Unclassified Nose-In	
				, ,			
		Parked	3847	Welwyn Garden City	Bedwell Close	Unclassified Nose-In	
314	Car	Parked	3847	Welwyn Garden City	Bedwell Close	Unclassified Nose-In	
315	Car	Parked	3847	Welwyn Garden City	Bedwell Close	Unclassified Nose-In	
316	Car	Parked	4242	Welwyn Garden City	Holwell Road	Unclassified	
317	Car	Parked	4241	Welwyn Garden City	Holwell Road	Unclassified	
318		Parked		Welwyn Garden City	Holwell Road	Unclassified	
				, ,			
		Parked		Welwyn Garden City	Broadwater Crescent	Unclassified	
320	Car	Parked	4179	Welwyn Garden City	Broadwater Crescent	Unclassified	
321	Car	Parked	4038	Welwyn Garden City	Broadwater Crescent	Unclassified	
322	Car	Parked	4038	Welwyn Garden City	Broadwater Crescent	Unclassified	
323		Parked		Welwyn Garden City	Athelstan Walk N	Unclassified	
323		Parked		Welwyn Garden City	Athelstan Walk N	Unclassified	
				, ,			
	Car	Parked		Welwyn Garden City	Athelstan Walk N	Unclassified Nose-In	:
326	Car	Parked	3872	Welwyn Garden City	Athelstan Walk N	Unclassified Nose-In	
327	Car	Parked	3872	Welwyn Garden City	Athelstan Walk N	Unclassified Nose-In	
328	Car	Parked	3872	Welwyn Garden City	Athelstan Walk N	Unclassified Nose-In	
329		Parked		Welwyn Garden City	Athelstan Walk N	Unclassified Nose-In	
330		Parked		Welwyn Garden City	Athelstan Walk N	Unclassified Nose-In	
331		Parked	3873	Welwyn Garden City	Athelstan Walk N	Unclassified Nose-In	:
332	Car	Parked	3873	Welwyn Garden City	Athelstan Walk N	Unclassified Nose-In	
333	Car	Parked	3873	Welwyn Garden City	Athelstan Walk N	Unclassified Nose-In	
334	Car	Parked	3874	Welwyn Garden City	Athelstan Walk N	Unclassified Nose-In	
335		Parked	3874	Welwyn Garden City	Athelstan Walk N	Unclassified Nose-In	
		Parked				Unclassified Nose-In	
336				Welwyn Garden City	Athelstan Walk N		
	Car	Parked	3874	Welwyn Garden City	Athelstan Walk N	Unclassified Nose-In	
338	Car	Parked	3875	Welwyn Garden City	Athelstan Walk N	Unclassified Nose-In	
339	Car	Parked	3875	Welwyn Garden City	Athelstan Walk N	Unclassified Nose-In	
340	LGV	Parked	3875	Welwyn Garden City	Athelstan Walk N	Unclassified Nose-In	
341	Car	Parked	3875	Welwyn Garden City	Athelstan Walk N	Unclassified Nose-In	
<u> </u>				Welwyn Garden City	Athelstan Walk N	Unclassified Nose-In	
				weiwyn Garden City			
		Parked		Webser Condex Char			
344	Motorcycle	Parked	3876	Welwyn Garden City	Athelstan Walk N	Unclassified Nose-In	
L	,		3876 3876	Welwyn Garden City	Athelstan Walk N	Unclassified Nose-In Unclassified Nose-In	
345	, Car	Parked	3876 3876	, ,			
	Car Car	Parked Parked	3876 3876 3877	Welwyn Garden City	Athelstan Walk N	Unclassified Nose-In	
345 346	Car Car Car	Parked Parked Parked Parked	3876 3876 3877 3877	Welwyn Garden City Welwyn Garden City Welwyn Garden City	Athelstan Walk N Athelstan Walk N	Unclassified Nose-In Unclassified Nose-In Unclassified Nose-In	
345 346 347	Car Car Car Car Car	Parked Parked Parked Parked Parked	3876 3876 3877 3877 4038	Welwyn Garden City Welwyn Garden City Welwyn Garden City Welwyn Garden City	Athelstan Walk N Athelstan Walk N Athelstan Walk N Broadwater Crescent	Unclassified Nose-In Unclassified Nose-In Unclassified Nose-In Unclassified	
345 346 347 348	Car Car Car Car Car Car	Parked Parked Parked Parked Parked Parked	3876 3876 3877 3877 4038 4162	Welwyn Garden City Welwyn Garden City Welwyn Garden City Welwyn Garden City Welwyn Garden City	Athelstan Walk N Athelstan Walk N Athelstan Walk N Broadwater Crescent Edgars Court	Unclassified Nose-In Unclassified Nose-In Unclassified Nose-In Unclassified Unclassified	
345 346 347 348 349	Car Car Car Car Car Car LGV	Parked Parked Parked Parked Parked Parked Parked	3876 3876 3877 3877 4038 4162 4162	Welwyn Garden City Welwyn Garden City Welwyn Garden City Welwyn Garden City Welwyn Garden City Welwyn Garden City	Athelstan Walk N Athelstan Walk N Athelstan Walk N Broadwater Crescent Edgars Court Edgars Court	Unclassified Nose-In Unclassified Nose-In Unclassified Nose-In Unclassified Unclassified Unclassified	
345 346 347 348 349 350	Car Car Car Car Car LGV Car	Parked Parked Parked Parked Parked Parked Parked Parked	3876 3876 3877 3877 4038 4162 4162 4162	Welwyn Garden City Welwyn Garden City Welwyn Garden City Welwyn Garden City Welwyn Garden City Welwyn Garden City Welwyn Garden City	Athelstan Walk N Athelstan Walk N Athelstan Walk N Broadwater Crescent Edgars Court Edgars Court Edgars Court	Unclassified Nose-In Unclassified Nose-In Unclassified Nose-In Unclassified Unclassified Unclassified Unclassified	
345 346 347 348 349	Car Car Car Car Car LGV Car	Parked Parked Parked Parked Parked Parked Parked	3876 3876 3877 3877 4038 4162 4162 4162	Welwyn Garden City Welwyn Garden City Welwyn Garden City Welwyn Garden City Welwyn Garden City Welwyn Garden City	Athelstan Walk N Athelstan Walk N Athelstan Walk N Broadwater Crescent Edgars Court Edgars Court	Unclassified Nose-In Unclassified Nose-In Unclassified Nose-In Unclassified Unclassified Unclassified	
345 346 347 348 349 350	Car Car Car Car Car LGV Car LGV	Parked Parked Parked Parked Parked Parked Parked Parked	3876 3877 3877 4038 4162 4162 4162 4037	Welwyn Garden City Welwyn Garden City Welwyn Garden City Welwyn Garden City Welwyn Garden City Welwyn Garden City Welwyn Garden City	Athelstan Walk N Athelstan Walk N Athelstan Walk N Broadwater Crescent Edgars Court Edgars Court Edgars Court	Unclassified Nose-In Unclassified Nose-In Unclassified Nose-In Unclassified Unclassified Unclassified Unclassified	
345 346 347 348 349 350 351	Car Car Car Car Car LGV Car LGV Car Car	Parked Parked Parked Parked Parked Parked Parked Parked Parked	3876 3877 3877 4038 4162 4162 4162 4037 4160	Welwyn Garden City Welwyn Garden City	Athelstan Walk N Athelstan Walk N Athelstan Walk N Broadwater Crescent Edgars Court Edgars Court Edgars Court Edgars Court Edgars Court	Unclassified Nose-In Unclassified Nose-In Unclassified Nose-In Unclassified Unclassified Unclassified Unclassified Unclassified	
345 346 347 348 349 350 351 351 352 353	Car Car Car Car Car LGV Car LGV Car Car LGV	Parked Parked Parked Parked Parked Parked Parked Parked Parked Parked Parked	3876 3877 3877 4038 4162 4162 4162 4037 4160 4161	Welwyn Garden City Welwyn Garden City	Athelstan Walk N Athelstan Walk N Athelstan Walk N Broadwater Crescent Edgars Court Edgars Court Edgars Court Edgars Court Edgars Court Edgars Court	Unclassified Nose-In Unclassified Nose-In Unclassified Nose-In Unclassified Unclassified Unclassified Unclassified Unclassified Unclassified Unclassified	
345 346 347 348 349 350 351 352 353 353 354	Car Car Car Car Car LGV Car LGV Car LGV Car LGV Car	Parked Parked Parked Parked Parked Parked Parked Parked Parked Parked Parked Parked	3876 3876 3877 4038 4162 4162 4162 4037 4160 4161 4161	Welwyn Garden City Welwyn Garden City	Athelstan Walk N Athelstan Walk N Broadwater Crescent Edgars Court Edgars Court Edgars Court Edgars Court Edgars Court Edgars Court Edgars Court Edgars Court	Unclassified Nose-In Unclassified Nose-In Unclassified Nose-In Unclassified Unclassified Unclassified Unclassified Unclassified Unclassified Unclassified Unclassified	
345 346 347 348 350 350 351 352 353 354 355	Car Car Car Car Car LGV Car LGV Car LGV Car Car Car Car Car	Parked Parked Parked Parked Parked Parked Parked Parked Parked Parked Parked Parked Parked	3876 3877 3877 4038 4162 4162 4162 4037 4160 4161 4161	Welwyn Garden City Welwyn Garden City	Athelstan Walk N Athelstan Walk N Athelstan Walk N Broadwater Crescent Edgars Court Edgars Court Edgars Court Edgars Court Edgars Court Edgars Court Edgars Court Edgars Court	Unclassified Nose-In Unclassified Nose-In Unclassified Nose-In Unclassified Unclassified Unclassified Unclassified Unclassified Unclassified Unclassified Unclassified Unclassified Unclassified	
345 346 347 348 350 350 351 352 353 354 355 356	Car Car Car Car Car LGV Car LGV Car Car Car Car Car Car Car Car	Parked Parked Parked Parked Parked Parked Parked Parked Parked Parked Parked Parked Parked Parked	3876 3877 3877 4038 4162 4162 4162 4037 4160 4161 4161 4161 4148	Welwyn Garden City Welwyn Garden City	Athelstan Walk N Athelstan Walk N Athelstan Walk N Broadwater Crescent Edgars Court Edgars Court Edgars Court Edgars Court Edgars Court Edgars Court Edgars Court Edgars Court Edgars Court Broadwater Crescent	Unclassified Nose-In Unclassified Nose-In Unclassified Nose-In Unclassified Unclassified Unclassified Unclassified Unclassified Unclassified Unclassified Unclassified Unclassified Unclassified Unclassified	
345 346 347 348 350 350 351 352 353 354 355	Car Car Car Car Car LGV Car LGV Car Car Car Car Car Car Car Car	Parked Parked Parked Parked Parked Parked Parked Parked Parked Parked Parked Parked Parked	3876 3877 3877 4038 4162 4162 4162 4037 4160 4161 4161 4161 4148 4148	Welwyn Garden City Welwyn Garden City	Athelstan Walk N Athelstan Walk N Athelstan Walk N Broadwater Crescent Edgars Court Edgars Court Edgars Court Edgars Court Edgars Court Edgars Court Edgars Court Edgars Court	Unclassified Nose-In Unclassified Nose-In Unclassified Nose-In Unclassified Unclassified Unclassified Unclassified Unclassified Unclassified Unclassified Unclassified Unclassified Unclassified	
345 346 347 348 350 350 351 352 353 354 355 356	Car Car Car Car Car Car Car Car Car Car	Parked Parked Parked Parked Parked Parked Parked Parked Parked Parked Parked Parked Parked Parked	3876 3877 3877 4038 4162 4162 4162 4037 4160 4161 4161 4161 4148 4148	Welwyn Garden City Welwyn Garden City	Athelstan Walk N Athelstan Walk N Athelstan Walk N Broadwater Crescent Edgars Court Edgars Court Edgars Court Edgars Court Edgars Court Edgars Court Edgars Court Edgars Court Edgars Court Broadwater Crescent	Unclassified Nose-In Unclassified Nose-In Unclassified Nose-In Unclassified Unclassified Unclassified Unclassified Unclassified Unclassified Unclassified Unclassified Unclassified Unclassified Unclassified	
345 346 347 348 350 350 351 352 353 354 355 356 356 357	Car Car Car Car Car Car Car Car Car Car	Parked Parked Parked Parked Parked Parked Parked Parked Parked Parked Parked Parked Parked Parked Parked	3876 3877 3877 4038 4162 4162 4162 4037 4160 4161 4161 4161 4161 4148 4148 4148	Welwyn Garden City Welwyn Garden City	Athelstan Walk N Athelstan Walk N Athelstan Walk N Broadwater Crescent Edgars Court Edgars Court Edgars Court Edgars Court Edgars Court Edgars Court Edgars Court Edgars Court Edgars Court Edgars Court Broadwater Crescent	Unclassified Nose-In Unclassified Nose-In Unclassified Nose-In Unclassified Unclassified Unclassified Unclassified Unclassified Unclassified Unclassified Unclassified Unclassified Unclassified Unclassified Unclassified Unclassified	
345 346 347 348 350 351 352 353 354 355 356 356 357 358 359	Car Car Car Car Car Car Car Car Car Car	Parked Parked Parked Parked Parked Parked Parked Parked Parked Parked Parked Parked Parked Parked Parked Parked Parked	3876 3877 3877 4038 4162 4162 4162 4037 4160 4161 4161 4161 4161 4148 4148 4148	Welwyn Garden City Welwyn Garden City	Athelstan Walk N Athelstan Walk N Athelstan Walk N Broadwater Crescent Edgars Court Edgars Court Edgars Court Edgars Court Edgars Court Edgars Court Edgars Court Edgars Court Edgars Court Broadwater Crescent Broadwater Crescent Broadwater Crescent	Unclassified Nose-In Unclassified Nose-In Unclassified Nose-In Unclassified Unclassified Unclassified Unclassified Unclassified Unclassified Unclassified Unclassified Unclassified Unclassified Unclassified Unclassified Unclassified Unclassified Unclassified Unclassified	
345 346 347 348 350 351 352 353 354 355 356 356 357 358 359 360	Car Car Car Car Car Car Car Car Car Car	Parked Parked Parked Parked Parked Parked Parked Parked Parked Parked Parked Parked Parked Parked Parked Parked Parked Parked Parked	3876 3877 3877 4038 4162 4162 4162 4037 4160 4161 4161 4161 4161 4148 4148 4148 4148	Welwyn Garden City Welwyn Garden City	Athelstan Walk N Athelstan Walk N Athelstan Walk N Broadwater Crescent Edgars Court Edgars Court Edgars Court Edgars Court Edgars Court Edgars Court Edgars Court Edgars Court Broadwater Crescent Broadwater Crescent Broadwater Crescent Broadwater Crescent	Unclassified Nose-In Unclassified Nose-In Unclassified Nose-In Unclassified Unclassified Unclassified Unclassified Unclassified Unclassified Unclassified Unclassified Unclassified Unclassified Unclassified Unclassified Unclassified Unclassified Unclassified Unclassified Unclassified	
345 346 347 348 350 351 352 353 354 355 356 357 358 359 360 361	Car Car Car Car Car Car Car Car Car Car	Parked Parked Parked Parked Parked Parked Parked Parked Parked Parked Parked Parked Parked Parked Parked Parked Parked Parked Parked Parked	3876 3877 3877 4038 4162 4162 4162 4037 4160 4161 4161 4161 4161 4148 4148 4148 4148	Welwyn Garden City Welwyn Garden City	Athelstan Walk N Athelstan Walk N Athelstan Walk N Broadwater Crescent Edgars Court Edgars Court Edgars Court Edgars Court Edgars Court Edgars Court Edgars Court Edgars Court Broadwater Crescent Broadwater Crescent Broadwater Crescent Broadwater Crescent Broadwater Crescent Broadwater Crescent Broadwater Crescent	Unclassified Nose-In Unclassified Nose-In Unclassified Nose-In Unclassified Unclassified Unclassified Unclassified Unclassified Unclassified Unclassified Unclassified Unclassified Unclassified Unclassified Unclassified Unclassified Unclassified Unclassified Unclassified Unclassified Unclassified	
345 346 347 348 350 351 352 353 354 355 356 357 358 359 360 361 362	Car Car Car Car Car Car Car Car Car Car	Parked Parked	3876 3877 3877 4038 4162 4162 4162 4037 4160 4161 4161 4161 4161 4148 4148 4148 4148	Welwyn Garden City Welwyn Garden City	Athelstan Walk N Athelstan Walk N Athelstan Walk N Broadwater Crescent Edgars Court Edgars Court Edgars Court Edgars Court Edgars Court Edgars Court Edgars Court Edgars Court Broadwater Crescent Broadwater Crescent Broadwater Crescent Broadwater Crescent Broadwater Crescent Broadwater Crescent Broadwater Crescent Broadwater Crescent Broadwater Crescent Broadwater Crescent	Unclassified Nose-In Unclassified Nose-In Unclassified Nose-In Unclassified	
345 346 347 348 350 351 352 353 354 355 356 357 358 359 360 361	Car Car Car Car Car Car Car Car Car Car	Parked Parked Parked Parked Parked Parked Parked Parked Parked Parked Parked Parked Parked Parked Parked Parked Parked Parked Parked Parked	3876 3877 3877 4038 4162 4162 4162 4037 4160 4161 4161 4161 4161 4148 4148 4148 4148	Welwyn Garden City Welwyn Garden City	Athelstan Walk N Athelstan Walk N Athelstan Walk N Broadwater Crescent Edgars Court Edgars Court Edgars Court Edgars Court Edgars Court Edgars Court Edgars Court Edgars Court Broadwater Crescent Broadwater Crescent Broadwater Crescent Broadwater Crescent Broadwater Crescent Broadwater Crescent Broadwater Crescent	Unclassified Nose-In Unclassified Nose-In Unclassified Nose-In Unclassified Unclassified Unclassified Unclassified Unclassified Unclassified Unclassified Unclassified Unclassified Unclassified Unclassified Unclassified Unclassified Unclassified Unclassified Unclassified Unclassified Unclassified	
345 346 347 348 350 351 352 353 354 355 356 357 358 359 360 361 362	Car Car Car Car Car Car Car Car Car Car	Parked Parked	3876 3877 3877 4038 4162 4162 4162 4037 4160 4161 4161 4161 4161 4161 4148 4148 4148	Welwyn Garden City Welwyn Garden City	Athelstan Walk N Athelstan Walk N Athelstan Walk N Broadwater Crescent Edgars Court Edgars Court Edgars Court Edgars Court Edgars Court Edgars Court Edgars Court Edgars Court Broadwater Crescent Broadwater Crescent Broadwater Crescent Broadwater Crescent Broadwater Crescent Broadwater Crescent Broadwater Crescent Broadwater Crescent Broadwater Crescent Broadwater Crescent	Unclassified Nose-In Unclassified Nose-In Unclassified Nose-In Unclassified	
345 346 347 348 350 351 352 353 354 355 356 357 358 359 360 361 362 363	Car Car Car Car Car Car Car Car Car Car	Parked Parked	3876 3877 3877 4038 4162 4162 4162 4037 4160 4161 4161 4161 4161 4161 4148 4148 4148	Welwyn Garden City Welwyn Garden City	Athelstan Walk N Athelstan Walk N Athelstan Walk N Broadwater Crescent Edgars Court Edgars Court Edgars Court Edgars Court Edgars Court Edgars Court Edgars Court Edgars Court Broadwater Crescent Broadwater Crescent	Unclassified Nose-In Unclassified Nose-In Unclassified Nose-In Unclassified	
345 346 347 348 350 351 352 353 354 355 356 357 358 359 360 361 361 362 363 364 364 365	Car Car Car Car Car Car Car Car Car Car	Parked Parked	3876 3877 3877 4038 4162 4162 4162 4037 4160 4161 4161 4161 4161 4161 4148 4148 4148	Welwyn Garden City Welwyn Garden City	Athelstan Walk N Athelstan Walk N Athelstan Walk N Broadwater Crescent Edgars Court Edgars Court Edgars Court Edgars Court Edgars Court Edgars Court Edgars Court Edgars Court Edgars Court Broadwater Crescent Broadwater Crescent	Unclassified Nose-In Unclassified Nose-In Unclassified Nose-In Unclassified	
345 346 347 348 350 351 352 353 354 355 356 357 358 359 360 361 361 362 363 364 365 366	Car Car Car Car Car Car Car Car Car Car	Parked Parked	3876 3877 3877 4038 4162 4162 4162 4037 4160 4161 4161 4161 4161 4161 4148 4148 4148	Welwyn Garden City Welwyn Garden City	Athelstan Walk N Athelstan Walk N Athelstan Walk N Broadwater Crescent Edgars Court Edgars Court Edgars Court Edgars Court Edgars Court Edgars Court Edgars Court Edgars Court Edgars Court Broadwater Crescent Broadwater Crescent	Unclassified Nose-In Unclassified Nose-In Unclassified Nose-In Unclassified	
345 346 347 348 350 351 352 353 354 355 356 357 358 359 360 361 362 363 364 364 365 366 366 367	Car Car Car Car Car Car Car Car Car Car	Parked Parked	3876 3877 3877 4038 4162 4162 4162 4037 4160 4161 4161 4161 4161 4161 4148 4148 4148	Welwyn Garden City Welwyn Garden City	Athelstan Walk N Athelstan Walk N Athelstan Walk N Broadwater Crescent Edgars Court Edgars Court Edgars Court Edgars Court Edgars Court Edgars Court Edgars Court Edgars Court Broadwater Crescent Broadwater Crescent	Unclassified Nose-In Unclassified Nose-In Unclassified Nose-In Unclassified	
345 346 347 348 350 351 352 353 354 355 356 357 358 359 360 361 361 362 363 364 365 366	Car Car Car Car Car Car Car Car Car Car	Parked Parked	3876 3877 3877 4038 4162 4162 4162 4037 4160 4161 4161 4161 4161 4148 4148 4148 4148	Welwyn Garden City Welwyn Garden City	Athelstan Walk N Athelstan Walk N Athelstan Walk N Broadwater Crescent Edgars Court Edgars Court Edgars Court Edgars Court Edgars Court Edgars Court Edgars Court Edgars Court Edgars Court Broadwater Crescent Broadwater Crescent	Unclassified Nose-In Unclassified Nose-In Unclassified Nose-In Unclassified	

370							
	Car	Parked	3925	Welwyn Garden City	Goblins Green	Dropped Kerb	1
371	Car	Parked	3906	Welwyn Garden City	Goblins Green	Dropped Kerb	1
372	Car	Parked	4130	Welwyn Garden City	Goblins Green	Unclassified	1
373		Parked		Welwyn Garden City	Goblins Green	Unclassified	1
374		Parked		Welwyn Garden City	Goblins Green	Unclassified Nose-In	1
				, , ,			
375		Parked		Welwyn Garden City	Goblins Green	Unclassified Nose-In	1
376		Parked	3910	Welwyn Garden City	Goblins Green	Unclassified Nose-In	1
377	Car	Parked	3909	Welwyn Garden City	Goblins Green	Unclassified Nose-In	1
378	Car	Parked	3909	Welwyn Garden City	Goblins Green	Unclassified Nose-In	1
379	Car	Parked	3909	Welwyn Garden City	Goblins Green	Unclassified Nose-In	1
380		Parked		Welwyn Garden City	Goblins Green	Unclassified Nose-In	1
				, ,		Unclassified Nose-In	1
381		Parked		Welwyn Garden City	Goblins Green		
382		Parked		Welwyn Garden City	Creswick Court	Unclassified	1
383	LGV	Parked	4140	Welwyn Garden City	Creswick Court	Unclassified	1
384	LGV	Parked	3916	Welwyn Garden City	Creswick Court	Unclassified Nose-In	1
385	Car	Parked	3916	Welwyn Garden City	Creswick Court	Unclassified Nose-In	1
		Parked		Welwyn Garden City	Creswick Court	Unclassified Nose-In	1
							1
387		Parked		Welwyn Garden City	Creswick Court	Unclassified Nose-In	
388	Car	Parked	4141	Welwyn Garden City	Creswick Court	Unclassified	1
389	Car	Parked	4141	Welwyn Garden City	Creswick Court	Unclassified	1
390	Car	Parked	4141	Welwyn Garden City	Creswick Court	Unclassified	1
391	Car	Parked	4142	Welwyn Garden City	Creswick Court	Unclassified	1
		Parked		Welwyn Garden City	Creswick Court	Unclassified	1
				, ,			
393		Parked		Welwyn Garden City	Creswick Court	Unclassified	1
394		Parked		Welwyn Garden City	Creswick Court	Unclassified	1
395	LGV	Parked	4141	Welwyn Garden City	Creswick Court	Unclassified	1
396	Car	Parked	4141	Welwyn Garden City	Creswick Court	Unclassified	1
		Parked		Welwyn Garden City	Broadwater Crescent	Unclassified	1
		Parked		Welwyn Garden City	Broadwater Crescent	Unclassified	1
		Parked		Welwyn Garden City	Broadwater Crescent	Unclassified	1
		Parked	4123	Welwyn Garden City	Broadwater Crescent	Unclassified	1
401	Car	Parked	4124	Welwyn Garden City	Broadwater Crescent	Unclassified	1
402	Car	Parked	3938	Welwyn Garden City	Broadwater Crescent	Dropped Kerb	1
403	Car	Parked	4100	Welwyn Garden City	Athelstan Walk S	Unclassified	1
		Parked		Welwyn Garden City	Athelstan Walk S	Unclassified	1
				, , ,			1
		Parked		Welwyn Garden City	Athelstan Walk S	Unclassified	
406		Parked		Welwyn Garden City	Athelstan Walk S	Unclassified	1
407	Car	Parked	3951	Welwyn Garden City	Athelstan Walk S	Unclassified Nose-In	1
408	Car	Parked	3951	Welwyn Garden City	Athelstan Walk S	Unclassified Nose-In	1
409	Car	Parked	3951	Welwyn Garden City	Athelstan Walk S	Unclassified Nose-In	1
		Parked	3951	Welwyn Garden City	Athelstan Walk S	Unclassified Nose-In	1
	Car		5551	, ,	Athelstan Walk S	Unclassified Nose-In	1
		Darkad	2052		ALTEISLATT WAIK 5	Unclassified Nose-III	
1 /1 / 1		Parked		, ,			
412	Car	Parked	3952	Welwyn Garden City	Athelstan Walk S	Unclassified Nose-In	1
412	Car		3952	, ,	Athelstan Walk S Athelstan Walk S	Unclassified Nose-In Unclassified Nose-In	1
	Car Car	Parked	3952 3952	Welwyn Garden City			
413	Car Car Car	Parked Parked	3952 3952 3952	Welwyn Garden City Welwyn Garden City	Athelstan Walk S	Unclassified Nose-In	
413 414 415	Car Car Car Car	Parked Parked Parked Parked	3952 3952 3952 4109	Welwyn Garden City Welwyn Garden City Welwyn Garden City Welwyn Garden City	Athelstan Walk S Athelstan Walk S Athelstan Walk S	Unclassified Nose-In Unclassified Nose-In Unclassified	1 1 1
413 414 415 416	Car Car Car Car Car Car	Parked Parked Parked Parked Parked	3952 3952 3952 4109 4109	Welwyn Garden City Welwyn Garden City Welwyn Garden City Welwyn Garden City Welwyn Garden City	Athelstan Walk S Athelstan Walk S Athelstan Walk S Athelstan Walk S	Unclassified Nose-In Unclassified Nose-In Unclassified Unclassified	1 1 1 1
413 414 415 416 417	Car Car Car Car Car Car	Parked Parked Parked Parked Parked Parked	3952 3952 3952 4109 4109 4109	Welwyn Garden City Welwyn Garden City Welwyn Garden City Welwyn Garden City Welwyn Garden City Welwyn Garden City	Athelstan Walk S Athelstan Walk S Athelstan Walk S Athelstan Walk S Athelstan Walk S	Unclassified Nose-In Unclassified Nose-In Unclassified Unclassified Unclassified	1 1 1 1 1
413 414 415 416 417 418	Car Car Car Car Car Car Car	Parked Parked Parked Parked Parked Parked Parked	3952 3952 3952 4109 4109 4109 3949	Welwyn Garden City Welwyn Garden City Welwyn Garden City Welwyn Garden City Welwyn Garden City Welwyn Garden City Welwyn Garden City	Athelstan Walk S Athelstan Walk S Athelstan Walk S Athelstan Walk S Athelstan Walk S Athelstan Walk S	Unclassified Nose-In Unclassified Nose-In Unclassified Unclassified Unclassified Unclassified Nose-In	1 1 1 1 1 1 1
413 414 415 416 417 418 419	Car Car Car Car Car Car Car Car	Parked Parked Parked Parked Parked Parked Parked Parked	3952 3952 3952 4109 4109 4109 3949 3949	Welwyn Garden City Welwyn Garden City	Athelstan Walk S Athelstan Walk S Athelstan Walk S Athelstan Walk S Athelstan Walk S Athelstan Walk S Athelstan Walk S	Unclassified Nose-In Unclassified Nose-In Unclassified Unclassified Unclassified Unclassified Nose-In Unclassified Nose-In	1 1 1 1 1 1 1 1
413 414 415 416 417 418	Car Car Car Car Car Car Car Car	Parked Parked Parked Parked Parked Parked Parked	3952 3952 3952 4109 4109 4109 3949 3949	Welwyn Garden City Welwyn Garden City Welwyn Garden City Welwyn Garden City Welwyn Garden City Welwyn Garden City Welwyn Garden City	Athelstan Walk S Athelstan Walk S	Unclassified Nose-In Unclassified Nose-In Unclassified Unclassified Unclassified Unclassified Nose-In	1 1 1 1 1 1 1 1 1 1
413 414 415 416 417 418 419	Car Car Car Car Car Car Car Car Car	Parked Parked Parked Parked Parked Parked Parked Parked	3952 3952 3952 4109 4109 3949 3949 3949 3949	Welwyn Garden City Welwyn Garden City	Athelstan Walk S Athelstan Walk S Athelstan Walk S Athelstan Walk S Athelstan Walk S Athelstan Walk S Athelstan Walk S	Unclassified Nose-In Unclassified Nose-In Unclassified Unclassified Unclassified Unclassified Nose-In Unclassified Nose-In	1 1 1 1 1 1 1 1
413 414 415 416 417 418 419 420 421	Car Car Car Car Car Car Car Car Car	Parked Parked Parked Parked Parked Parked Parked Parked Parked	3952 3952 4109 4109 3949 3949 3949 3949	Welwyn Garden City Welwyn Garden City	Athelstan Walk S Athelstan Walk S	Unclassified Nose-In Unclassified Nose-In Unclassified Unclassified Unclassified Unclassified Nose-In Unclassified Nose-In Unclassified Nose-In	1 1 1 1 1 1 1 1 1 1
413 414 415 416 417 418 419 420 421 422	Car Car Car Car Car Car Car Car Car Car	Parked Parked Parked Parked Parked Parked Parked Parked Parked Parked Parked	3952 3952 4109 4109 4109 3949 3949 3949 3949 3949 4107	Welwyn Garden City Welwyn Garden City	Athelstan Walk S Athelstan Walk S	Unclassified Nose-In Unclassified Nose-In Unclassified Unclassified Unclassified Nose-In Unclassified Nose-In Unclassified Nose-In Unclassified Nose-In Unclassified	
413 414 415 416 417 418 419 420 421 422 423	Car Car Car Car Car Car Car Car Car Car	Parked Parked Parked Parked Parked Parked Parked Parked Parked Parked Parked	3952 3952 4109 4109 3949 3949 3949 3949 3949 4107 3947	Welwyn Garden City Welwyn Garden City	Athelstan Walk S Athelstan Walk S	Unclassified Nose-In Unclassified Nose-In Unclassified Unclassified Unclassified Nose-In Unclassified Nose-In Unclassified Nose-In Unclassified Nose-In Unclassified Disabled Nose-In	1 1 1 1 1 1 1 1 1 1 1 1 1 1 1 1 1 1
413 414 415 416 417 418 419 420 421 422 423 423 424	Car Car Car Car Car Car Car Car Car Car	Parked Parked Parked Parked Parked Parked Parked Parked Parked Parked Parked Parked Parked	3952 3952 3952 4109 4109 3949 3949 3949 3949 3949 3949 4107 3947	Welwyn Garden City Welwyn Garden City	Athelstan Walk S Athelstan Walk S	Unclassified Nose-In Unclassified Nose-In Unclassified Unclassified Unclassified Nose-In Unclassified Nose-In Unclassified Nose-In Unclassified Nose-In Unclassified Disabled Nose-In Disabled Nose-In	
413 414 415 416 417 418 419 420 421 422 423 423 424 425	Car Car Car Car Car Car Car Car Car Car	Parked Parked Parked Parked Parked Parked Parked Parked Parked Parked Parked Parked Parked Parked	3952 3952 3952 4109 4109 3949 3949 3949 3949 3949 4107 3947 3947 3948	Welwyn Garden City Welwyn Garden City	Athelstan Walk S Athelstan Walk S	Unclassified Nose-In Unclassified Nose-In Unclassified Unclassified Unclassified Nose-In Unclassified Nose-In Unclassified Nose-In Unclassified Nose-In Unclassified Disabled Nose-In Disabled Nose-In Unclassified Nose-In	1 1 1 1 1 1 1 1 1 1 1 1 1 1 1 1 1 1 1
413 414 415 416 417 418 419 420 421 422 423 423 424	Car Car Car Car Car Car Car Car Car Car	Parked Parked Parked Parked Parked Parked Parked Parked Parked Parked Parked Parked Parked	3952 3952 3952 4109 4109 3949 3949 3949 3949 3949 4107 3947 3947 3948	Welwyn Garden City Welwyn Garden City	Athelstan Walk S Athelstan Walk S	Unclassified Nose-In Unclassified Nose-In Unclassified Unclassified Unclassified Nose-In Unclassified Nose-In Unclassified Nose-In Unclassified Nose-In Unclassified Disabled Nose-In Disabled Nose-In	
413 414 415 416 417 418 419 420 421 422 423 423 424 425	Car Car Car Car Car Car Car Car Car Car	Parked Parked Parked Parked Parked Parked Parked Parked Parked Parked Parked Parked Parked Parked	3952 3952 3952 4109 4109 3949 3949 3949 3949 3949 4107 3947 3947 3948 3948	Welwyn Garden City Welwyn Garden City	Athelstan Walk S Athelstan Walk S	Unclassified Nose-In Unclassified Nose-In Unclassified Unclassified Unclassified Nose-In Unclassified Nose-In Unclassified Nose-In Unclassified Nose-In Unclassified Disabled Nose-In Disabled Nose-In Unclassified Nose-In	
413 414 415 416 417 418 419 420 421 422 423 423 424 425 426	Car Car Car Car Car Car Car Car Car Car	Parked Parked Parked Parked Parked Parked Parked Parked Parked Parked Parked Parked Parked Parked Parked	3952 3952 3952 4109 4109 3949 3949 3949 3949 3949 3949 4107 3947 3947 3948 3948	Welwyn Garden City Welwyn Garden City	Athelstan Walk S Athelstan Walk S	Unclassified Nose-In Unclassified Nose-In Unclassified Unclassified Unclassified Nose-In Unclassified Nose-In Unclassified Nose-In Unclassified Nose-In Unclassified Disabled Nose-In Disabled Nose-In Unclassified Nose-In Unclassified Nose-In	
413 414 415 416 417 418 419 420 421 422 423 423 424 425 426 427 428	Car Car Car Car Car Car Car Car Car Car	Parked Parked Parked Parked Parked Parked Parked Parked Parked Parked Parked Parked Parked Parked Parked Parked Parked Parked	3952 3952 3952 4109 4109 3949 3949 3949 3949 3949 3949 3947 3947	Welwyn Garden City Welwyn Garden City	Athelstan Walk S Athelstan Walk S	Unclassified Nose-In Unclassified Nose-In Unclassified Unclassified Unclassified Unclassified Nose-In Unclassified Nose-In Unclassified Nose-In Unclassified Nose-In Disabled Nose-In Disabled Nose-In Unclassified Nose-In Unclassified Nose-In Unclassified Nose-In Unclassified Nose-In Unclassified Nose-In Unclassified Nose-In	
413 414 415 416 417 418 419 420 421 422 423 423 424 425 426 426 427 428 429	Car Car Car Car Car Car Car Car Car Car	Parked Parked Parked Parked Parked Parked Parked Parked Parked Parked Parked Parked Parked Parked Parked Parked Parked Parked Parked	3952 3952 3952 4109 4109 3949 3949 3949 3949 3949 3949 3947 3947	Welwyn Garden City Welwyn Garden City	Athelstan Walk S Athelstan Walk S	Unclassified Nose-In Unclassified Nose-In Unclassified Unclassified Unclassified Unclassified Nose-In Unclassified Nose-In Unclassified Nose-In Unclassified Nose-In Unclassified Nose-In Disabled Nose-In Unclassified Nose-In Unclassified Nose-In Unclassified Nose-In Unclassified Nose-In Unclassified Nose-In Unclassified Nose-In Unclassified Nose-In	
413 414 415 416 417 418 419 420 421 422 423 423 424 425 426 426 427 428 429 430	Car Car Car Car Car Car Car Car Car Car	Parked Parked Parked Parked Parked Parked Parked Parked Parked Parked Parked Parked Parked Parked Parked Parked Parked Parked Parked Parked	3952 3952 3952 4109 4109 3949 3949 3949 3949 3949 3947 3947 394	Welwyn Garden City Welwyn Garden City	Athelstan Walk S Athelstan Walk S	Unclassified Nose-In Unclassified Nose-In Unclassified Unclassified Unclassified Unclassified Nose-In Unclassified Nose-In Unclassified Nose-In Unclassified Nose-In Unclassified Nose-In Disabled Nose-In Unclassified Nose-In Unclassified Nose-In Unclassified Nose-In Unclassified Nose-In Unclassified Nose-In Unclassified Nose-In Unclassified	
413 414 415 416 417 418 419 420 421 422 423 423 424 425 426 426 427 428 429 430 431	Car Car Car Car Car Car Car Car Car Car	Parked Parked	3952 3952 3952 4109 4109 3949 3949 3949 3949 3949 3947 3947 394	Welwyn Garden City Welwyn Garden City	Athelstan Walk S Athelstan Walk S	Unclassified Nose-In Unclassified Nose-In Unclassified Unclassified Unclassified Unclassified Nose-In Unclassified Nose-In Unclassified Nose-In Unclassified Nose-In Unclassified Nose-In Disabled Nose-In Unclassified Nose-In Unclassified Nose-In Unclassified Nose-In Unclassified Nose-In Unclassified Nose-In Unclassified Unclassified Unclassified Unclassified	
413 414 415 416 417 418 419 420 421 422 423 423 424 425 426 426 427 428 429 430 431 432	Car Car Car Car Car Car Car Car Car Car	Parked Parked Parked Parked Parked Parked Parked Parked Parked Parked Parked Parked Parked Parked Parked Parked Parked Parked Parked Parked	3952 3952 3952 4109 4109 3949 3949 3949 3949 3949 3947 3947 394	Welwyn Garden City Welwyn Garden City	Athelstan Walk S Athelstan Walk S	Unclassified Nose-In Unclassified Nose-In Unclassified Unclassified Unclassified Unclassified Nose-In Unclassified Nose-In Unclassified Unclassified Unclassified Unclassified Unclassified Unclassified	
413 414 415 416 417 418 419 420 421 422 423 423 424 425 426 426 427 428 429 430 431	Car Car Car Car Car Car Car Car Car Car	Parked Parked	3952 3952 3952 4109 4109 3949 3949 3949 3949 3949 3947 3947 394	Welwyn Garden City Welwyn Garden City	Athelstan Walk S Athelstan Walk S	Unclassified Nose-In Unclassified Nose-In Unclassified Unclassified Unclassified Unclassified Nose-In Unclassified Nose-In Unclassified Nose-In Unclassified Nose-In Unclassified Nose-In Disabled Nose-In Unclassified Nose-In Unclassified Nose-In Unclassified Nose-In Unclassified Nose-In Unclassified Nose-In Unclassified Unclassified Unclassified Unclassified	
413 414 415 416 417 418 419 420 421 422 423 423 424 425 426 426 427 428 429 430 431 432	Car Car Car Car Car Car Car Car Car Car	Parked Parked	3952 3952 3952 4109 4109 3949 3949 3949 3949 3949 3947 3947 394	Welwyn Garden City Welwyn Garden City	Athelstan Walk S Athelstan Walk S	Unclassified Nose-In Unclassified Nose-In Unclassified Unclassified Unclassified Unclassified Nose-In Unclassified Nose-In Unclassified Unclassified Unclassified Unclassified Unclassified Unclassified	
413 414 415 416 417 418 419 420 421 422 423 423 424 425 426 426 427 428 429 430 431 431 432 433	Car Car Car Car Car Car Car Car Car Car	Parked Parked	3952 3952 3952 4109 4109 3949 3949 3949 3949 3949 3947 3947 394	Welwyn Garden City Welwyn Garden City	Athelstan Walk S Athelstan Walk S Broadwater Crescent By The Mount	Unclassified Nose-In Unclassified Nose-In Unclassified Unclassified Unclassified Unclassified Nose-In Unclassified Nose-In Unclassified Unclassified Unclassified Unclassified Unclassified Unclassified Unclassified Unclassified Unclassified Unclassified Unclassified Unclassified	
413 414 415 416 417 418 419 420 421 422 423 423 424 425 426 427 428 429 429 430 431 431 432 433 434	Car Car Car Car Car Car Car Car Car Car	Parked Parked	3952 3952 3952 4109 4109 3949 3949 3949 3949 3949 3947 3947 394	Welwyn Garden City Welwyn Garden City	Athelstan Walk S Athelstan Walk S Broadwater Crescent By The Mount By The Mount	Unclassified Nose-In Unclassified Nose-In Unclassified Unclassified Unclassified Unclassified Nose-In Unclassified Nose-In Unclassified Nose-In Unclassified Nose-In Unclassified Nose-In Unclassified Nose-In Unclassified Nose-In Unclassified Nose-In Unclassified Nose-In Unclassified Nose-In Unclassified Unclassified Unclassified Unclassified Unclassified Unclassified Unclassified Unclassified Unclassified Unclassified Unclassified Unclassified Unclassified Unclassified Unclassified	
413 414 415 416 417 418 419 420 421 422 423 423 424 425 426 426 427 428 429 430 431 431 432 433	Car Car Car Car Car Car Car Car Car Car	Parked Parked	3952 3952 3952 4109 4109 3949 3949 3949 3949 3949 3947 3947 394	Welwyn Garden City Welwyn Garden City	Athelstan Walk S Athelstan Walk S Broadwater Crescent By The Mount	Unclassified Nose-In Unclassified Nose-In Unclassified Unclassified Unclassified Unclassified Nose-In Unclassified Nose-In Unclassified Unclassified Unclassified Unclassified Unclassified Unclassified Unclassified Unclassified Unclassified Unclassified Unclassified Unclassified	



Length of Classifications by Link (Metres)

Link	Box Junction	Disabled Nose-In	Dropped Kerb	I-Bar	School Keep Clear	Single yellow line	Unclassified	Unclassified Nose-In	Zig zag	Grand Total
Athelstan Walk N	0.00	0.00	31.83	0.00	0.00	0.00	146.86	86.94	0.00	265.63
Athelstan Walk S	7.03	4.43	68.95	0.00	0.00	0.00	216.86	49.59	0.00	346.86
Bedwell Close	0.00	0.00	47.71	0.00	0.00	0.00	122.65	29.85	0.00	200.21
Broadwater Crescent	0.00	0.00	366.73	0.00	0.00	21.60	442.35	0.00	0.00	830.67
Broadwater Road	0.00	0.00	0.00	0.00	0.00	547.81	12.44	0.00	137.75	697.99
By The Mount	0.00	0.00	75.90	0.00	0.00	0.00	128.54	14.96	0.00	219.41
Coralsmead	0.00	0.00	137.42	0.00	0.00	0.00	201.02	0.00	0.00	338.43
Creswick Court	0.00	0.00	46.86	0.00	0.00	0.00	117.26	11.03	0.00	175.15
Edgars Court	0.00	0.00	51.35	0.00	0.00	0.00	151.48	0.00	0.00	202.83
Goblins Green	0.00	0.00	123.72	0.00	0.00	0.00	114.59	26.82	0.00	265.13
Holwell Road	0.00	0.00	114.41	0.00	0.00	0.00	201.65	0.00	0.00	316.06
Peartree Court	0.00	0.00	69.87	0.00	0.00	0.00	160.09	41.01	0.00	270.97
Peartree Lane	0.00	0.00	109.45	0.00	19.68	0.00	234.68	0.00	0.00	363.80
Pond Croft	0.00	0.00	32.98	0.00	0.00	0.00	188.26	30.32	0.00	251.56
The Reeds	0.00	0.00	94.97	0.00	0.00	0.00	224.87	0.00	0.00	319.84
The Spinney	0.00	0.00	20.31	0.00	0.00	0.00	136.77	19.57	0.00	176.65
Well Garth	0.00	0.00	73.58	4.63	0.00	0.00	142.12	22.92	0.00	243.25
Grand Total	7.03	4.43	1466.04	4.63	19.68	569.40	2942.49	333.01	137.75	5484.46

lated Capacity by Link (Official - No. of Sp

Link	Box Junction	Disabled Nose-In	Dropped Kerb	l-Bar	School Keep Clear	Single yellow line	Unclassified	Unclassified Nose-In	Zig zag	Grand Total
Athelstan Walk N	0	0	0	0	0	0	16	31	0	47
Athelstan Walk S	0	1	0	0	0	0	30	19	0	50
Bedwell Close	0	0	0	0	0	0	18	10	0	28
Broadwater Crescent	0	0	0	0	0	4	35	0	0	39
Broadwater Road	0	0	0	0	0	106	1	0	0	107
By The Mount	0	0	0	0	0	0	12	5	0	17
Coralsmead	0	0	0	0	0	0	16	0	0	16
Creswick Court	0	0	0	0	0	0	15	4	0	19
Edgars Court	0	0	0	0	0	0	20	0	0	20
Goblins Green	0	0	0	0	0	0	12	8	0	20
Holwell Road	0	0	0	0	0	0	27	0	0	27
Peartree Court	0	0	0	0	0	0	20	14	0	34
Peartree Lane	0	0	0	0	0	0	36	0	0	36
Pond Croft	0	0	0	0	0	0	22	12	0	34
The Reeds	0	0	0	0	0	0	35	0	0	35
The Spinney	0	0	0	0	0	0	12	7	0	19
Well Garth	0	0	0	0	0	0	16	9	0	25
Grand Total	0	1	0	0	0	110	343	119	0	573

NUMBER OF VEHICLES PARKED (AT)								
STREET NAME	00:30 - 05:30							
SIREEI NAIVIE	САР	CAP TOT						
Athelstan Walk N	47	28	59.6%					
Athelstan Walk S	50	31	62.0%					
Bedwell Close	28	17	60.7%					
Broadwater Crescent	39	28	71.8%					
Broadwater Road	107	0	0.0%					
By The Mount	17	17	100.0%					
Coralsmead	16	3	18.8%					
Creswick Court	19	18	94.7%					
Edgars Court	20	8	40.0%					
Goblins Green	20	16	80.0%					
Holwell Road	27	5	18.5%					
Peartree Court	34	18	52.9%					
Peartree Lane	36	6	16.7%					
Pond Croft	34	10	29.4%					
The Reeds	35	1	2.9%					
The Spinney	19	19	100.0%					
Well Garth	25	17	68.0%					
TOTAL	573	242	42.2%					



